
# RECEIVED







DATE: 11.30.2023

/HEET L1.0



Morthwest Corner



South Buffer



West Buffer



West Buffer

East Buffer



Mortheast Corner

ARC-23-090 ZON-23-068

Southeast Corner



South Buffer



Morthwest Corner



West Buffer



South Buffer



Morthwest Corner

ARC-23-090 ZOM-23-068

Existing Site Photos

Landscape Architecture Land Planning Landscape Management Dustin M. Mizell, MLA RLA #6666784 Dustin@environmentdesigngroup.com

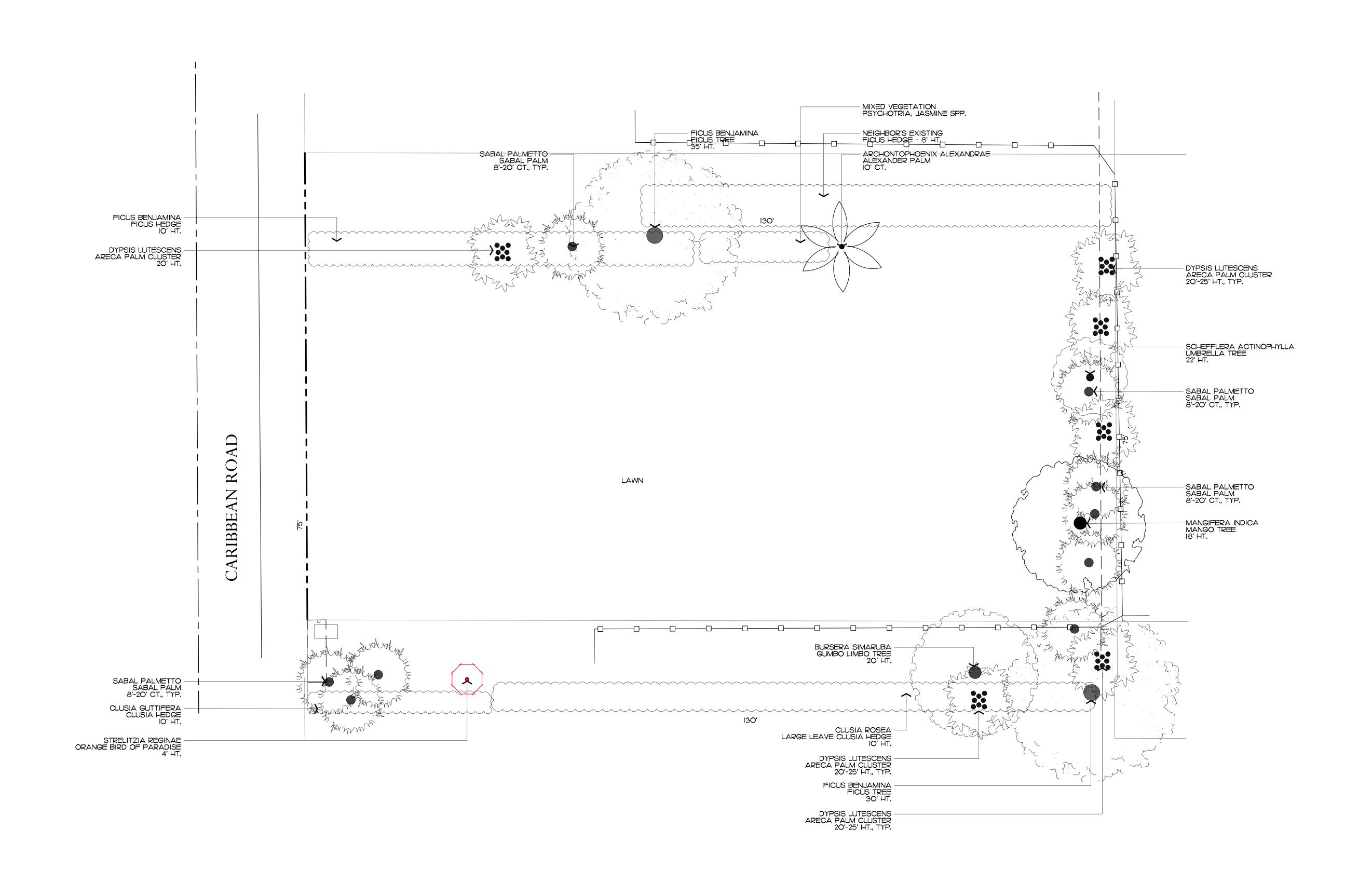
DATE: 11.30.2023

/HEET L1.1

COPYRIGHT:

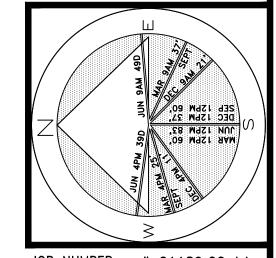
The following drawings are instruments of service to the Landscape Architect. They are not products of design. All ideas, designs, arrangements and plans indicated or represented by this/these drawings are owned by and the property of the designer, and were created, evolved and developed for use on and in connection with this project. None of such ideas, designs, arrangements or plans shall be used by or disclosed to any person, firm or corporation without the written permission of the Landscape Architect.

48 HOURS BEFORE DIGGING CALL TOLL FREE 1-800-432-4770



**D**E/IG/I 3 ROUP 139 North County Road S#20-B Palm Beach, FI 33480 Phone 561.832.4600 Mobile 561.313.4424 Landscape Architecture Land Planning Landscape Management

Dustin M. Mizell, MLA RLA #6666784 Dustin@environmentdesigngroup.com



JOB NUMBER: # 21189.00 LA DRAWN BY: Jean Twomey DATE: 11.30.2023

arrangements or plans shall be used by or disclosed to any person, firm or corporation without the written permission

COPYRIGHT:

The following drawings are instruments of service to the Landscape Architect. They are not products of design. All ideas, designs, arrangements and plans indicated or represented by this/these drawings are owned by and the property of the designer, and were created, evolved and developed for use on and in connection with this project. None of such ideas, designs, arrangements or plans shall be used by or disclosed to any person firm.

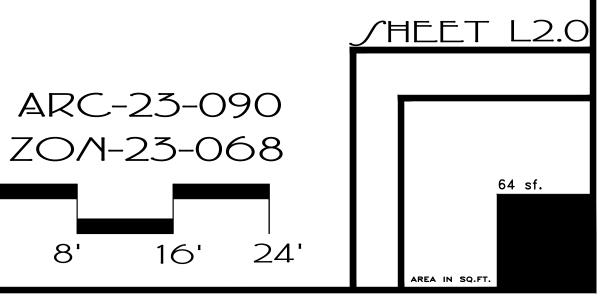
DISCLAIMER:

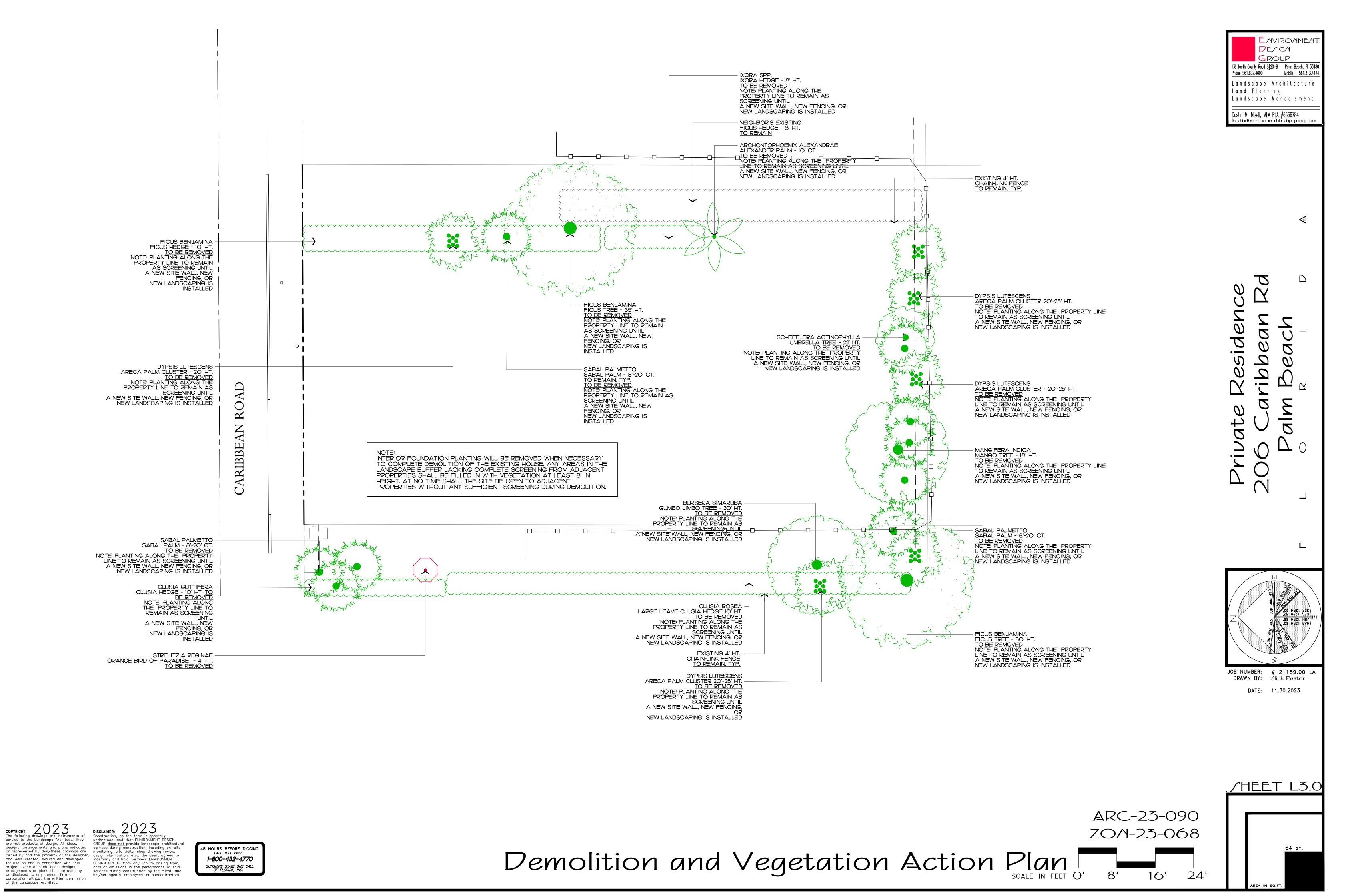
2023

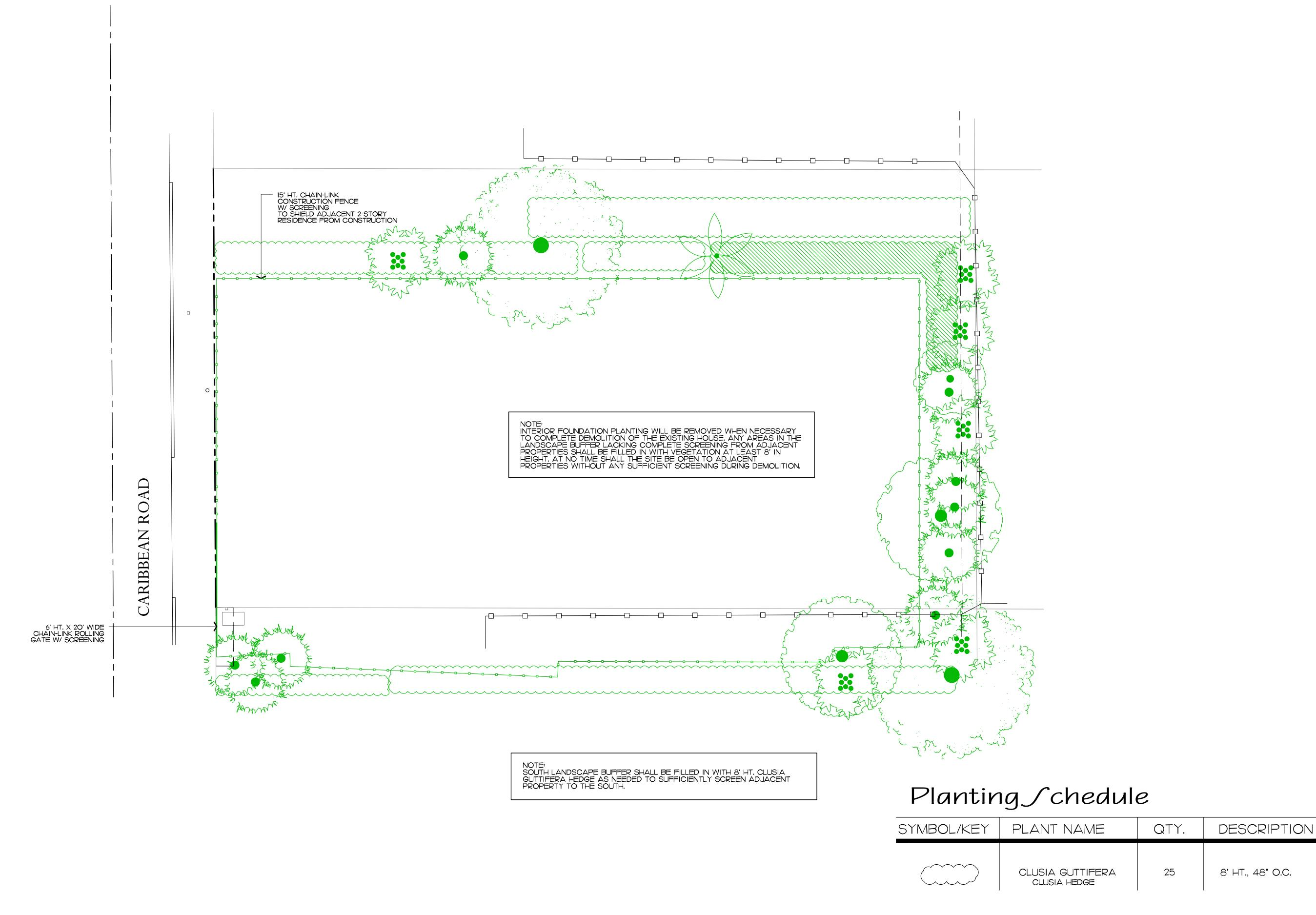
Construction, as the term is generally understood, and that ENVIRONMENT DESIGN GROUP does not provide landscape architectural services during construction, including on—site monitoring, site visits, shop drawing review, design clarification, etc., the client agrees to indemnify and hold harmless ENVIRONMENT DESIGN GROUP from any liability arising from, acts or omissions in the performance of the property of the designs, arrangements or plans shall be used by or disclosed to any person firm. services during construction by the client, and his/her agents, employees, or subcontractors.



Existing Vegetation Inventory & Action Plan Scale IN FEET O'







/HEET L4.0

DATE: 11.30.2023

**DE/IGN** 3 ROUP

139 North County Road S#20−B Palm Beach, F1 33480 Phone 561.832.4600 Mobile 561.313.4424

Landscape Architecture

Landscape Management

Dustin M. Mizell, MLA RLA #6666784 Dustin@environmentdesigngroup.com

Land Planning

NOTE: (10) ADDITIONAL CLUSIA HEDGES TO BE PLANTED ALONG SOUTH PROPERTY LINE AS NEEDED

> ARC-23-090 ZON-23-068

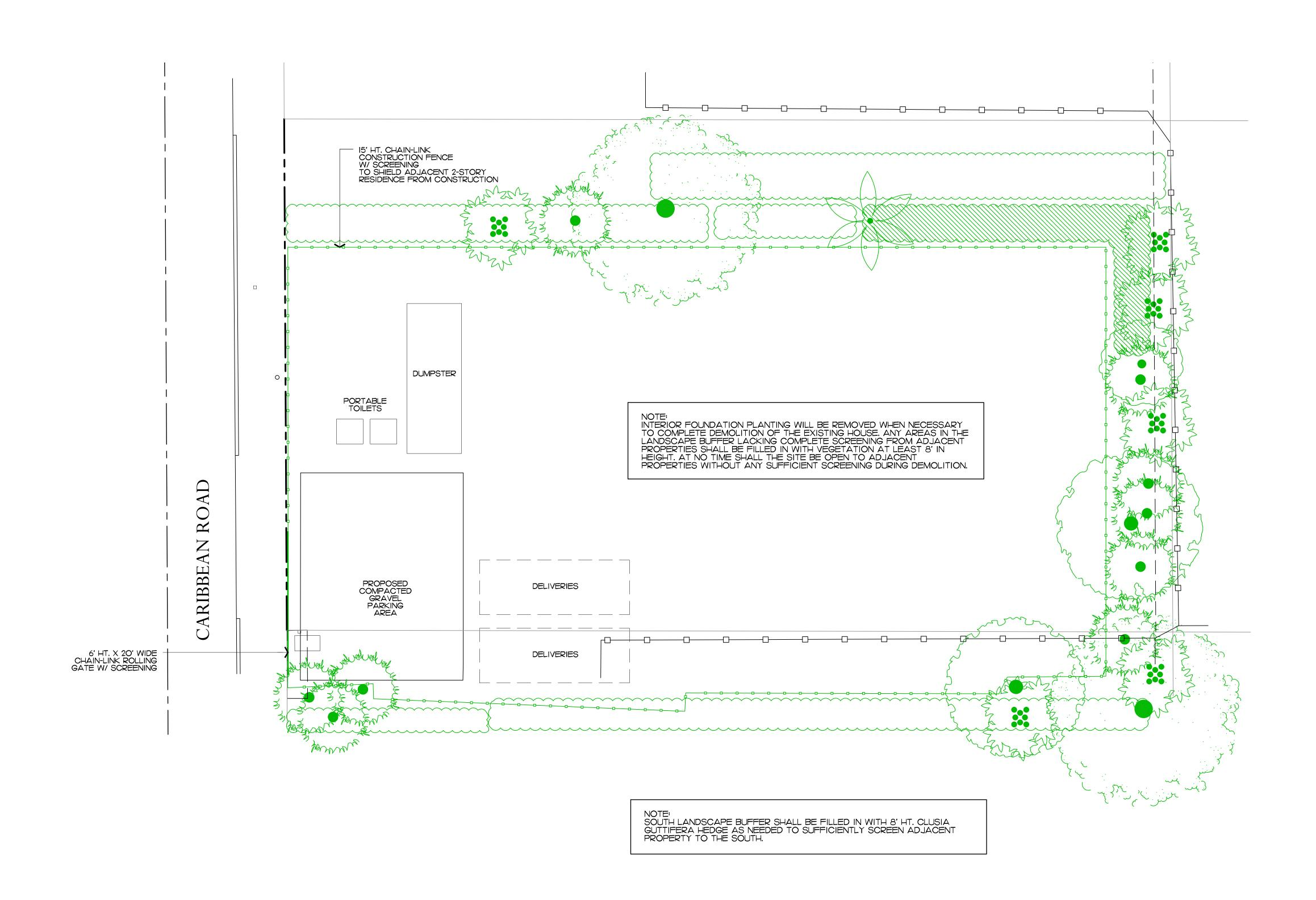
Construction Screening Plan Scale IN FEET O'

copyright:

The following drawings are instruments of service to the Landscape Architect. They are not products of design. All ideas, designs, arrangements and plans indicated or represented by this/these drawings are owned by and the property of the designer, and were created, evolved and developed for use on and in connection with this project. None of such ideas, designs, arrangements or plans shall be used by arrangements or plans shall be used by or disclosed to any person, firm or corporation without the written permission

services during construction by the client, and his/her agents, employees, or subcontractors.

48 HOURS BEFORE DIGGING
CALL TOLL FREE 1-800-432-4770



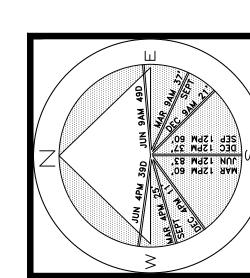
#### Planting schedule

SYMBOL/KEY	PLANT NAME	QTY.	DESCRIPTION
	CLUSIA GUTTIFERA CLUSIA HEDGE	25	8' HT., 48" O.C.

NOTE: (10) ADDITIONAL CLUSIA HEDGES TO BE PLANTED ALONG SOUTH PROPERTY LINE AS NEEDED

ARC-23-090 ZON-23-068 Construction Staging Plan Scale IN FEET O'

EMVIROMMEM DE/IG/I ROUP 139 North County Road S#20-B Palm Beach, Fl 33481 Phone 561.832.4600 Mobile 561.313.4424 Landscape Architecture Land Planning Landscape Management Dustin M. Mizell, MLA RLA #6666784 Dustin@environmentdesigngroup.com



JOB NUMBER: # 21189.00 LA DRAWN BY: Mick Pastor DATE: 11.30.2023

∕HEET L5.0

COPYRIGHT:

The following drawings are instruments of service to the Landscape Architect. They are not products of design. All ideas, designs, arrangements and plans indicated or represented by this/these drawings are owned by and the property of the designer, and were created, evolved and developed for use on and in connection with this project. None of such ideas, designs, arrangements or plans shall be used by or disclosed to any person, firm or corporation without the written permission of the Landscape Architect.

DISCLAIMER:

Construction, as the term is generally understood, and that ENVIRONMENT DESIGN GROUP does not provide landscape architectural services during construction, including on—site monitoring, site visits, shop drawing review, design clarification, etc., the client agrees to indemnify and hold harmless ENVIRONMENT DESIGN GROUP from any liability arising from, acts or omissions in the performance of said services during construction by the client, and his/her agents, employees, or subcontractors.

48 HOURS BEFORE DIGGING
CALL TOLL FREE 1-800-432-4770

PALM BEACH INLET

esiden

JOB NUMBER: # 21189.00 LA DRAWN BY: Mick Pastor DATE: 11.30.2023

/HEET L6.0

PROPOSED INGRESS TRUCK ROUTE

PROPOSED EGRESS TRUCK ROUTE

PROPOSED TRUCK INGRESS / EGRESS ROUTES MAP

LARGEST TRUCK -> 10-15 DUMP TRUCKS FOR DEBRIS REMOVAL TRAILER FOR EXCAVATOR / DEMOLITION LANDSCAPE TRUCKS -> SOD IRRIGATION

	1.5 MONTHS	- FOUNDATION
•	2.5 MONTHS	- BLOCK DELIVERIES & CONC.
	POURS	
•	1 MONTH	<ul> <li>ROOF TRUSS DELIVERY AND</li> </ul>
		SET TRUSSES
•	1.5 MONTHS	- WINDOW/DOOR DELIVERIES AN
		INSTALLATION
•	.5 MONTH	- DRY-IN
•	1.5 MONTHS	<ul><li>– INTERIOR FRAMING</li></ul>
•	2 MONTHS	– ROUGH-IN
•	.5 MONTH	- DRY WALL
•	6 MONTHS	- FINISHES
•	2 MONTHS	<ul> <li>LANDSCAPE &amp; HARDSCAPE</li> </ul>
		INSTALLATION
•	<u>2 MONTHS</u>	<ul><li>FINAL INSPECTIONS</li></ul>
•	+/-24 MONTHS	<ul> <li>PROPOSED TOTAL CONSTRUCTION</li> </ul>
		FOLLOWING BUILDING PERMIT

CONCEPTUAL CONSTRUCTION SCHEDULE

1 MONTH -MAY 2024 - MOBILIZATION & DEMOLITION OF

EXISTING STRUCTURES

- SITE/BUILDING PREPARATION

DEC 1TH 2023 - ARCOM MEETING JAN 15TH 2024 - TOWN COUNCIL

• 2 MONTHS

MAR-APR 2024 - SUBMIT FOR PERMIT

NOTE: SEE SEPARATE "CONSTRUCTION STAGING PLAN" SHEET FOR INFORMATION ON LOCATIONS FOR PARKING, MATERIAL STORAGE, DELIVERIES, DUMPSTER, PORTABLE TOILETS, TIRE CLEANING AREA, SILT FENCE, ETC.

ARC-23-090

ZON-23-068

Truck Logistics Plan
SCALE: NOT TO SCALE

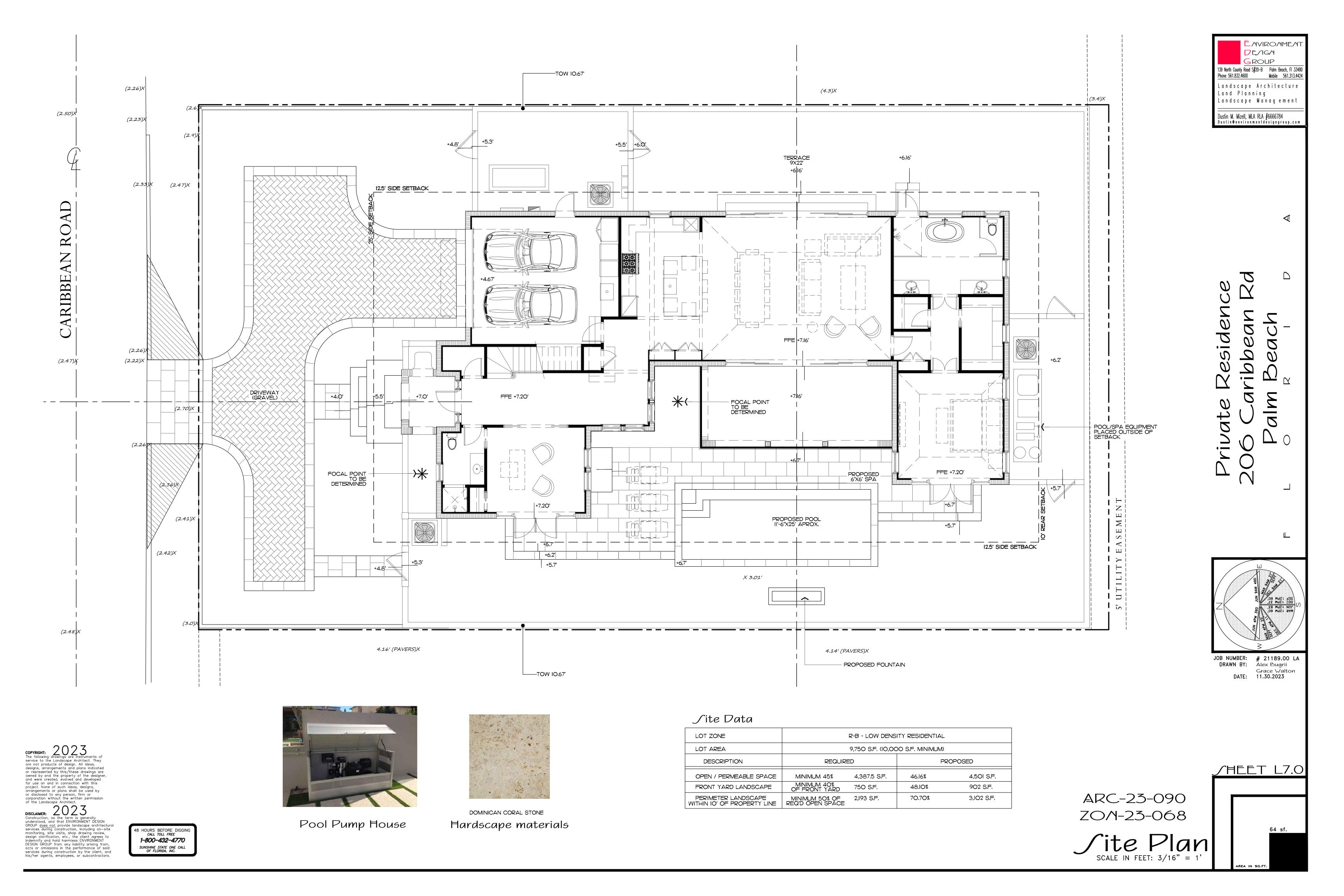
COPYRIGHT:

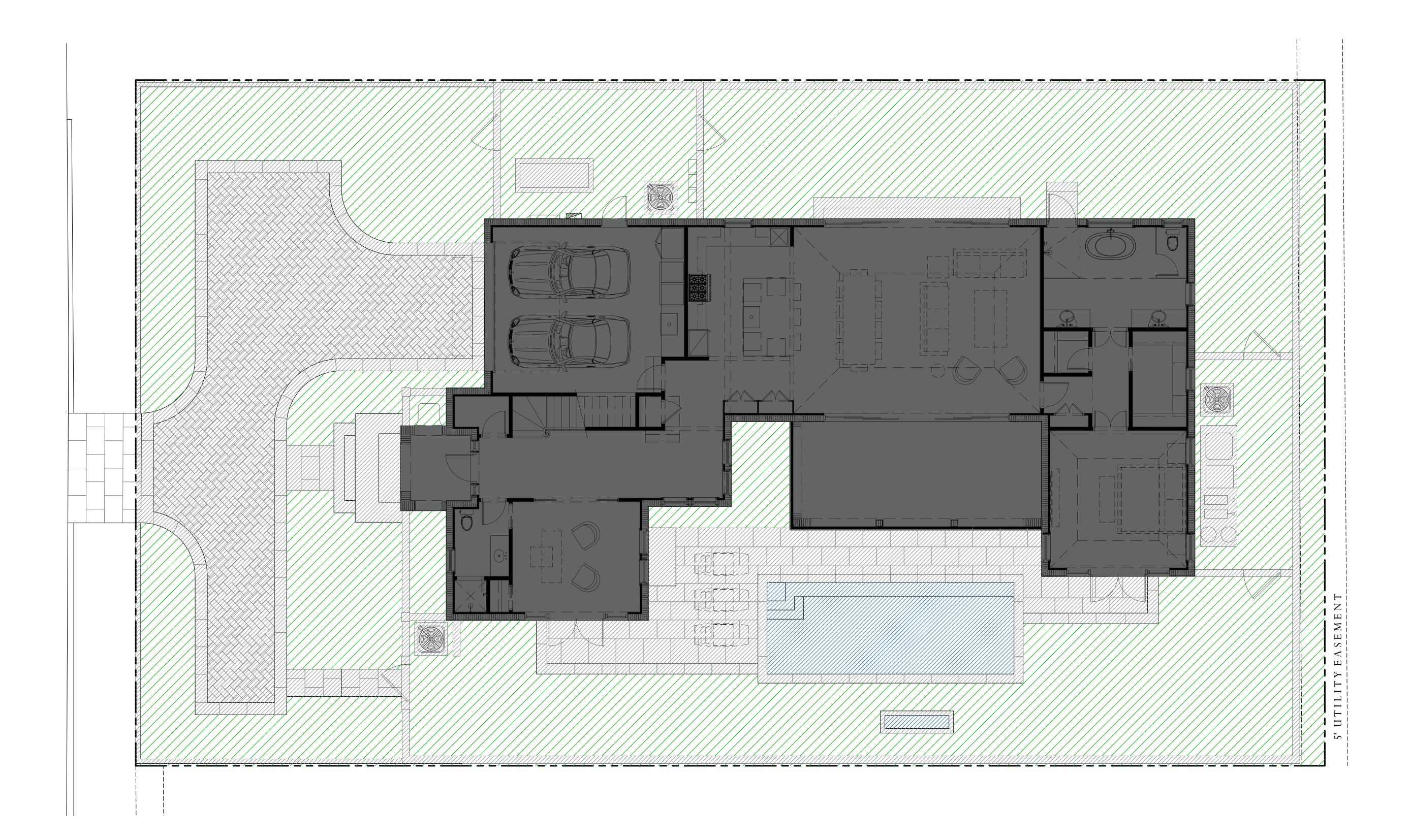
The following drawings are instruments of service to the Landscape Architect. They are not products of design. All ideas, designs, arrangements and plans indicated or represented by this/these drawings are owned by and the property of the designer, and were created, evolved and developed for use on and in connection with this project. None of such ideas, designs, arrangements or plans shall be used by or disclosed to any person, firm or corporation without the written permission of the Landscape Architect.

DISCLAIMER:

Construction, as the term is generally understood, and that ENVIRONMENT DESIGN GROUP does not provide landscape architectural services during construction, including on—site monitoring, site visits, shop drawing review, design clarification, etc., the client agrees to indemnify and hold harmless ENVIRONMENT DESIGN GROUP from any liability arising from, acts or omissions in the performance of said services during construction by the client, and his/her agents, employees, or subcontractors.

48 HOURS BEFORE DIGGING CALL TOLL FREE 1-800-432-4770 SUNSHINE STATE ONE CALL OF FLORIDA, INC.





∫ite Data

DESCRIPTION

OPEN / PERMEABLE SPACE

FRONT YARD LANDSCAPE

PERIMETER LANDSCAPE WITHIN 10' OF PROPERTY LINE

R-B - LOW DENSITY RESIDENTIAL

9,750 S.F. (10,000 S.F. MINIMUM)

46.16%

48.10%

70.70%

4,387.5 S.F.

750 S.F.

2,193 S.F.

PROPOSED

4,501 S.F.

902 S.F.

3,102 S.F.

REQUIRED

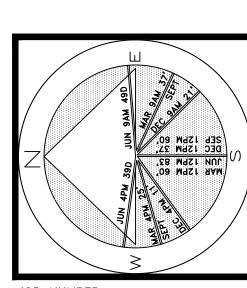
MINIMUM 45%

MINIMUM 50% OF REQ'D OPEN SPACE

LOT ZONE

LOT AREA

**D**E/IG/I GROUP 139 North County Road S#20−B Palm Beach, FI 33480 Phone 561.832.4600 Mobile 561.313.4424 Landscape Architecture Land Planning Landscape Management Dustin M. Mizell, MLA RLA #6666784 Dustin@environmentdesigngroup.com



JOB NUMBER: # 21189.00 LA DRAWN BY: Alex Bugrii

DATE: 11.30.2023

/HEET L7.1

ARC-23-090

ZON-23-068

Open Space Diagrams

SCALE IN FEET: 3/16" = 1'

#### Legend

IMPERVIOUS AREA (HOUSE/STRUCTURE) IMPERVIOUS AREA (HARDSCAPE)



PERVIOUS AREA / OPEN SPACE



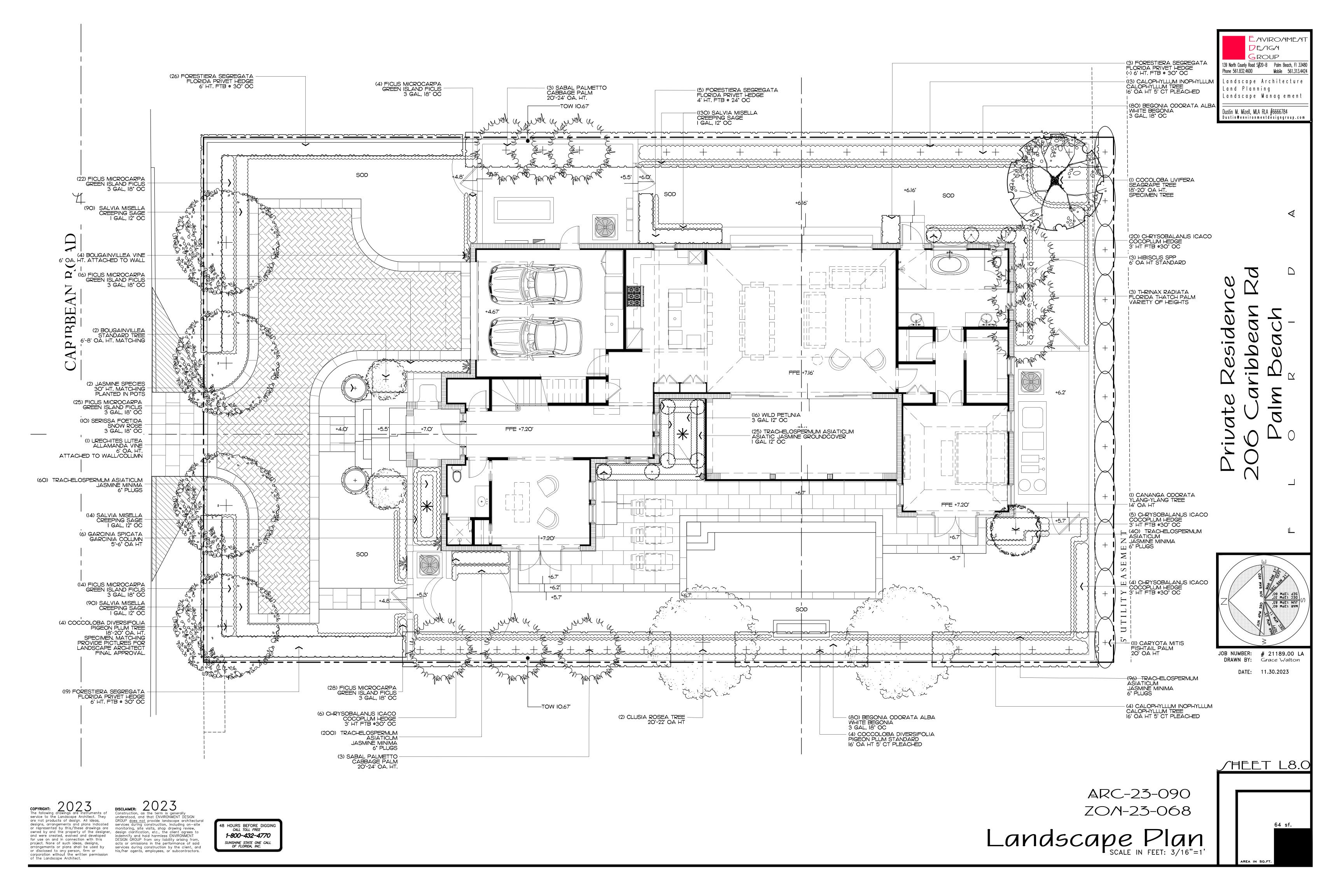
IMPERVIOUS AREA / WATER FEATURE

COPYRIGHT:

The following drawings are instruments of service to the Landscape Architect. They are not products of design. All ideas, designs, arrangements and plans indicated or represented by this/these drawings are owned by and the property of the designer, and were created, evolved and developed for use on and in connection with this project. None of such ideas, designs, arrangements or plans shall be used by or disclosed to any person, firm or corporation without the written permission of the Landscape Architect.

of the Landscape Architect.

48 HOURS BEFORE DIGGING CALL TOLL FREE
1-800-432-4770 SUNSHINE STATE ONE CALL OF FLORIDA, INC.



#### Trees & Palms

SYMBOL/KEY	PLANT NAME		QTY.	DESCRIPTION	NATIVE
+	BOUGAINVILLEA STANDARD TREE		2	6'-8' OA HT. MATCHING	NO
+	COCCOLOBA DIVER PIFEON PLUM TREE		4	18'-20' OA HT. MATCHING SPECIMEN	YES
+	CANANGA ODORAT YLANG-YLANG TR		1	LA TO APPROVE 14' OA HT.	NO
	COCOLOBA UVIFER	Д	1	18'-20' OA HT SPECIMEN TREE	YES
\ \ \ \ \ \ \ \ \ \ \ \ \ \ \ \ \ \ \	CALOPHYLLUM INOF CALPHYLLUM TRE		17	16' OA HT, 5' CT PLEACHED	NO
} + + {	COCCOLOBA DIVER PIGEON PLUM	SIFOLIA	16	16' OA HT, 5' CT PLEACHED, STANDARD	YES
+	HIBISCUS STANDARD TREES		2	4'-6' OA. HT.	NO
	CLUSIA ROSEA		2	20'-22' OA HT	YES
By Mark of Re	SABAL PALMETTO CABBAGE PALM		6	20'-24' OA HT.	YES
CARYOTA MITIS FISHTAIL PALMS			11	20' OA, HT	NO
STATE OF THE STATE	THRINAX RADIATA FLORIDA THATCH	PALM	3	6'-10' OA HT	YES
		TOTAL TREES: NATIVE TREES	45 23 (51%)		

## Lawn & Mulch

AREA	PLANT NAME	QTY.	DESCRIPTION
LAWN MULCH	EMPIRE ZOYSIA LAWN EUCALYPTUS MULCH	AS NEEDED AS NEEDED	SOD PALLETS 3" MIN. DEPTH

# Shrubs & Vines

SYMBOL/KEY	PLANT NAME		QTY.	DESCRIPTION	NATIVE
+ +	FORESTIERA SEGREGATA FLORIDA PRIVET HEDGE		53	6' HT, FTB, 30" O.C.	YES
	FICUS MICROCARI GREEN ISLAND FI		100	3 GAL, 18" O.C.	NO
+ + +	JASMINE SPP. JASMINE SPP		2	30" HT, MATCHING, PLANTED IN POTS 3'X3'	NO
	CHRYSOBALANUS COCOPLUM HED		36	3' HT FTB, 30" O.C.	YES
	BEGONIA ODORAT WHITE BEGONIA	TA 'ALBA'	160	3 GAL 18" OC	NO
	ILEX GLABRA INK BERRY		2	2'X2' SPHERES	YES
+	GARCINIA SPICATA GARCINIA COLUMN		7	5'-6' OA HT	NO
	URECHITES LUTEA ALLAMANDA VINE		2	6' OA. HT. ATTACHED TO WALL/COLUMN	YES
	BOUGAINVILLEA V BOUGAINVILLEA	INE	4	6'-8'OA. HT. MATCHING	NO
( +	HIBISCUS SPP		3	6' OA HT STANDARD	NO
	WILD PETUNIA		16	3 GAL 12" OC	YES
	SERISSA FOETIDA SNOW ROSE		10	3 GAL 18" OC	NO
	SALVIA MISELLA CREEPING SAGE		160	I GAL 12" OC	YES
		TOTAL NATIVE SPECIES	504 258 (53%)		

### Groundcovers

SYMBOL/KEY	PLANT NAME		QTY.(SF)	DESCRIPTION	NATIVE
	SALVIA MISELLA CREEPING SAGE	:	255 (225SF)	I GAL, 12" O.C.	YES
	TRACHELOSPERMUN MINIMA GROUNDC		396 (99 SF)	6" PLUGS	NO
		TOTAL SF: NATIVE SPECIES:	354 255 (72%)		•

#### ∫ite Data

LOT ZONE	R-B - LOW DENSITY RESIDENTIAL				
LOT AREA	9,750 S.F. (10,000 S.F. MINIMUM)				
DESCRIPTION	REQUIRED		PROPOSED		
OPEN / PERMEABLE SPACE	MINIMUM 45%	4,387.5 S.F.	45.67%	4,453 S.F.	
FRONT YARD LANDSCAPE	MINIMUM 40% OF FRONT YARD	750 S.F.	48.10%	902 S.F.	
PERIMETER LANDSCAPE WITHIN 10' OF PROPERTY LINE	MINIMUM 50% OF REQ'D OPEN SPACE	2,193 S.F.	70.70%	3,102 S.F.	

ARC-23-090 ZON-23-068

Landscape/chedule

**DE/IGM** 

GROUP

Landscape Architecture

Landscape Management

Dustin M. Mizell, MLA RLA #6666784 Dustin@environmentdesigngroup.com

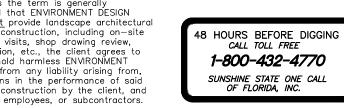
Land Planning

DATE: 11.30.2023

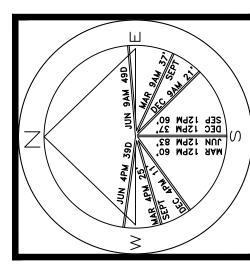
/HEET L8.2

copyright:

The following drawings are instruments of service to the Landscape Architect. They are not products of design. All ideas, designs, arrangements and plans indicated or represented by this/these drawings are owned by and the property of the designer, and were created, evolved and developed for use on and in connection with this project. None of such ideas, designs, arrangements or plans shall be used by or disclosed to any person, firm or corporation without the written permission of the Landscape Architect.



Dustin M. Mizell, MLA RLA #6666784 Dustin@environmentdesigngroup.com



JOB NUMBER: # 21189.00 LA
DRAWN BY: Grace Walton
Sean Twomey
DATE: 11.30.2023

ARC-23-090 ZON-23-068

Rendered Landscape Plan
NOT TO SCALE

/HEET L8.4

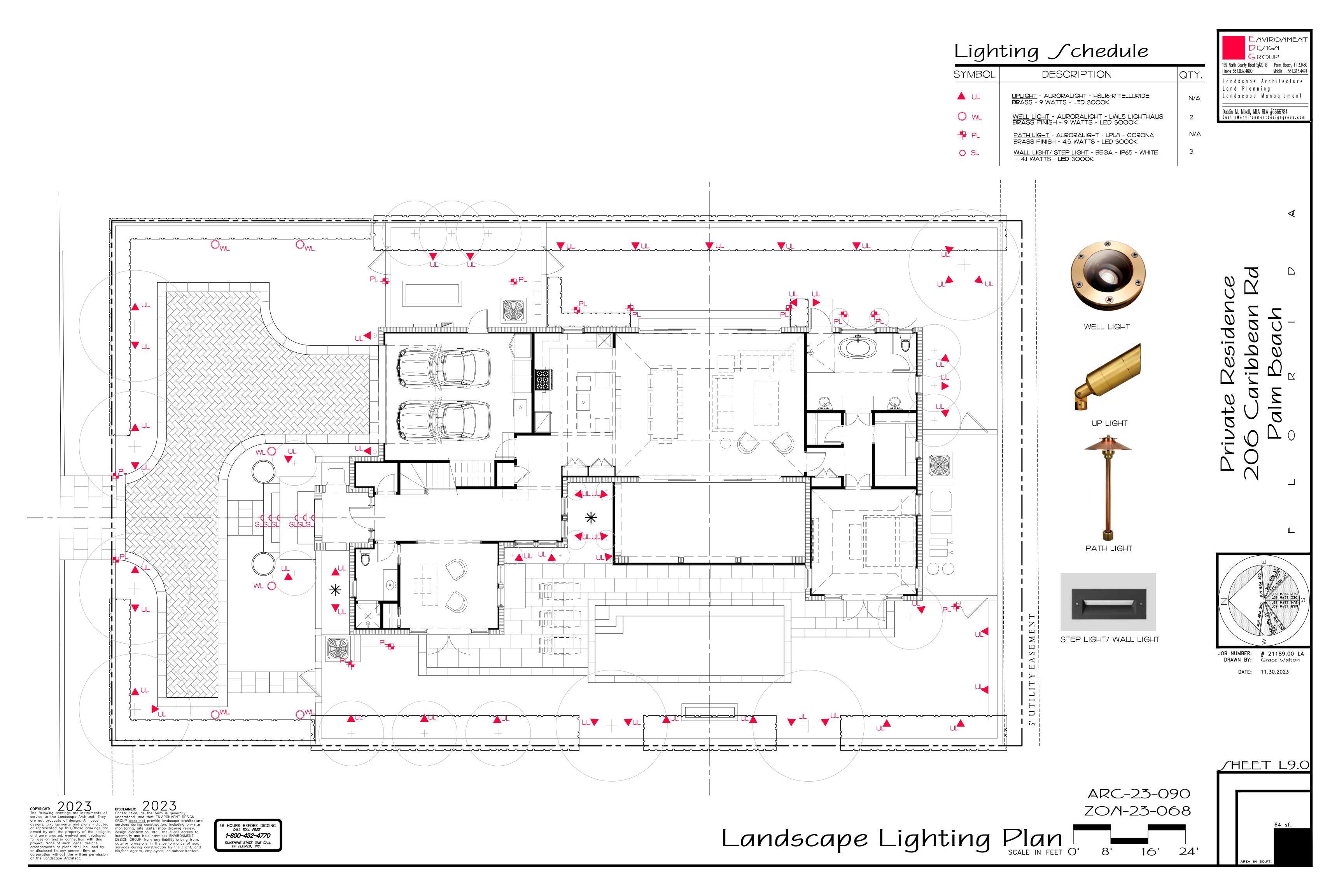
copyright:

The following drawings are instruments of service to the Landscape Architect. They are not products of design. All ideas, designs, arrangements and plans indicated or represented by this/these drawings are owned by and the property of the designer, and were created, evolved and developed for use on and in connection with this project. None of such ideas, designs, arrangements or plans shall be used by or disclosed to any person, firm or corporation without the written permission of the Landscape Architect.

DISCLAIMER:

Construction, as the term is generally understood, and that ENVIRONMENT DESIGN GROUP does not provide landscape architectural services during construction, including on—site monitoring, site visits, shop drawing review, design clarification, etc., the client agrees to indemnify and hold harmless ENVIRONMENT DESIGN GROUP from any liability arising from, acts or omissions in the performance of said services during construction by the client, and his/her agents, employees, or subcontractors.

48 HOURS BEFORE DIGGING CALL TOLL FREE 1-800-432-4770







South Elevation

service to the Landscape Architect. They are not products of design. All ideas, designs, arrangements and plans indicated or represented by this/these drawings are owned by and the property of the designer, and were created, evolved and developed for use on and in connection with this project. None of such ideas, designs, arrangements or plans shall be used by or disclosed to any person, firm or corporation without the written permission of the Landscape Architect.

48 HOURS BEFORE DIGGING CALL TOLL FREE 1-800-432-4770

ARC-23-090 ZON-23-068


Rendered Morth and Jouth Elevations Scale IN FEET: NTS

GROUP Landscape Architecture Land Planning Landscape Management Dustin M. Mizell, MLA RLA #6666784
Dustin Genvironmentdesigngroup.com

JOB NUMBER: # 21189.00 LA DRAWN BY: Grace Walton

/HEETL11.0





West Elevation

COPYRIGHT:

The following drawings are instruments of service to the Landscape Architect. They are not products of design. All ideas, designs, arrangements and plans indicated or represented by this/these drawings are owned by and the property of the designer, and were created, evolved and developed for use on and in connection with this project. None of such ideas, designs, arrangements or plans shall be used by or disclosed to any person, firm or corporation without the written permission of the Landscape Architect.

DISCLAIMER:

2 0 2 3

Construction, as the term is generally understood, and that ENVIRONMENT DESIGN GROUP does not provide landscape architectural services during construction, including on—site monitoring, site visits, shop drawing review, design clarification, etc., the client agrees to indemnify and hold harmless ENVIRONMENT DESIGN GROUP from any liability arising from, acts or omissions in the performance of said services during construction by the client, and his/her agents, employees, or subcontractors.

SUNSHINE STATE ONE CALL OF FLORIDA, INC.

East and West Elevations
SCALE IN FEET: NTS

ARC-23-090

EAVIROAMENT
DEVIGA
GROUP

139 North County Road S#20-B Palm Beach, FI 33480
Phone 561.832.4600 Mobile 561.313.4424

Landscape Architecture
Land Planning
Landscape Management

Dustin M. Mizell, MLA RLA #6666784
Dustin@environmentdesigngroup.com

Zrivate Kesidence 206 Caribbean Rd Palm Beach

JOB NUMBER: # 21189.00 LA
DRAWN BY: Alison Padilla

DATE: 11.30.2023

/HEETL11.0

24 sf.