

Aerial View

Landscape Legend

12 Via Viscaya	
14,700 s.f.	
Required/Allowed	Proposed
7,350 / F (50%)	14,700 (100%)
1,199 / F (45%)	3,263 (100%)
30%	100%
30%	100%
30%	100%
	14,700 s.f. Required/Allowed 7,350 / F (50%) /\/A /\/A 1,199 / F (45%) 30% 30%

∫cope of Work

Proposed 4' ht. Chain-link fence and gate. Additional (100% Native) \_ landscaping.

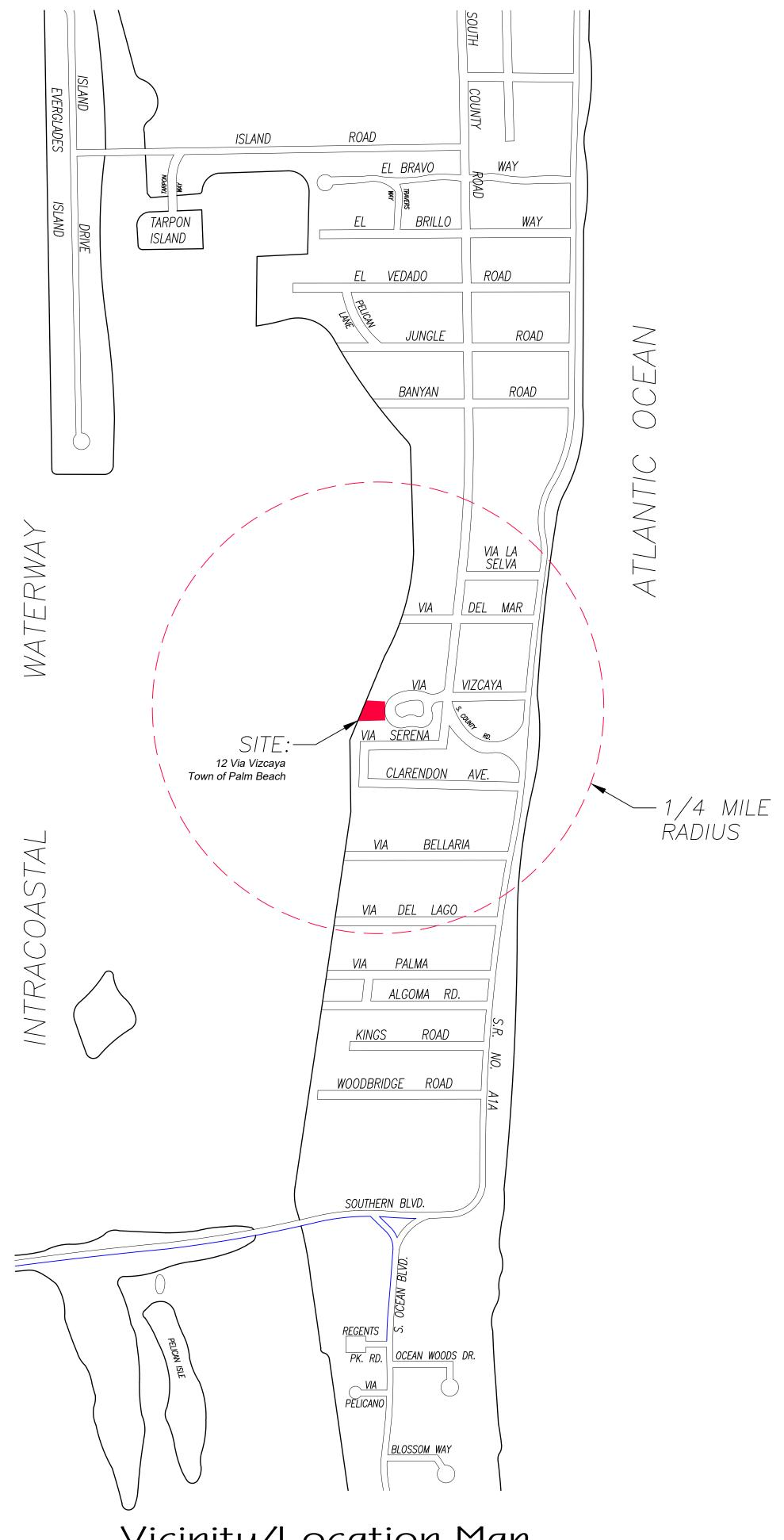
Cover	she
L1.0	E>
L1.1	E>
L1.2	Τı
L1.3	С
L2.0	ſ
L2.1	La
L3.0	Lc
L3.1	Lc
L4.0	Lc
L4.1	Re
Jurvey	1

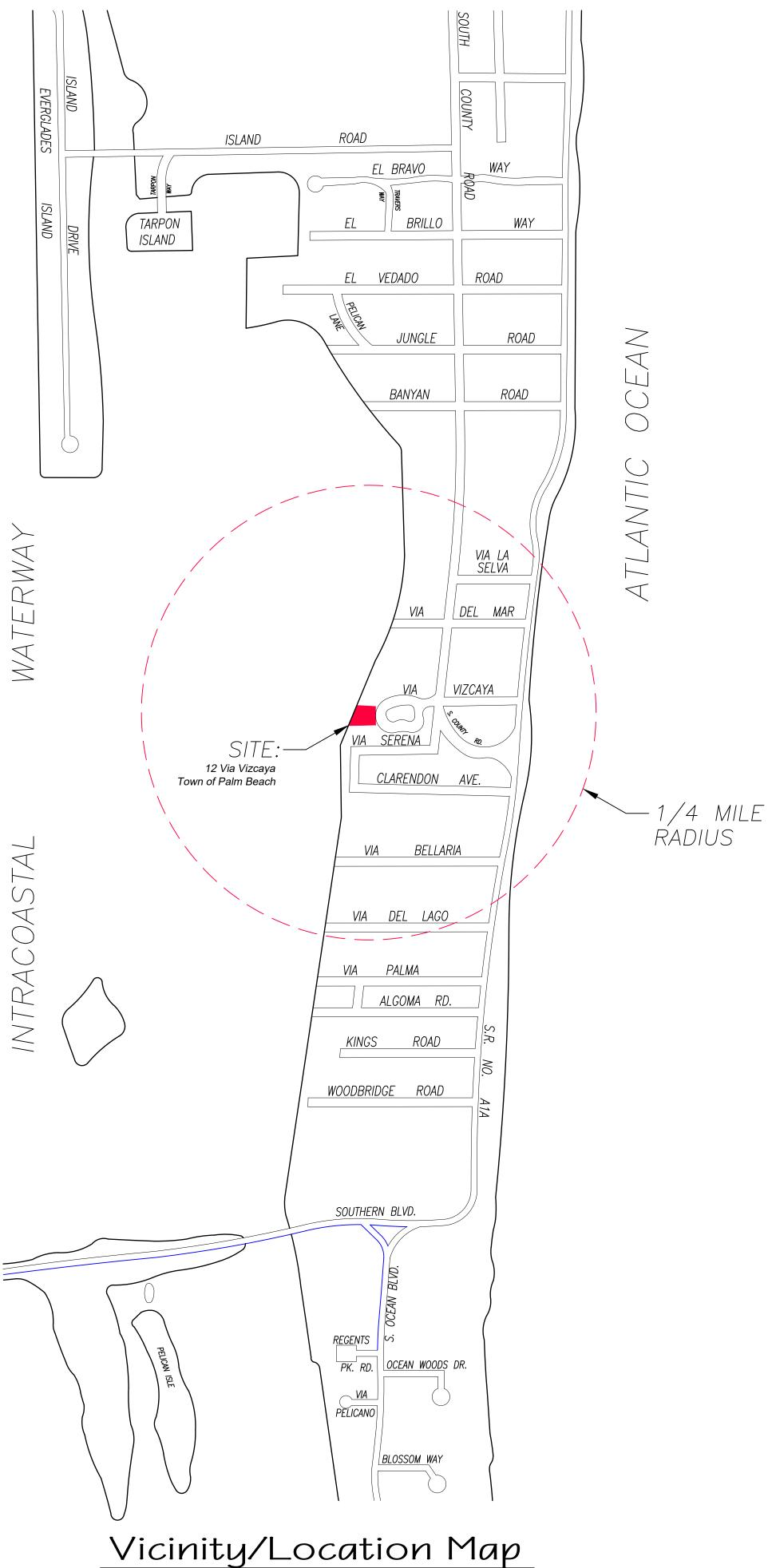


# Private Residence 12 Via Vizcaya Town of Palm Beach

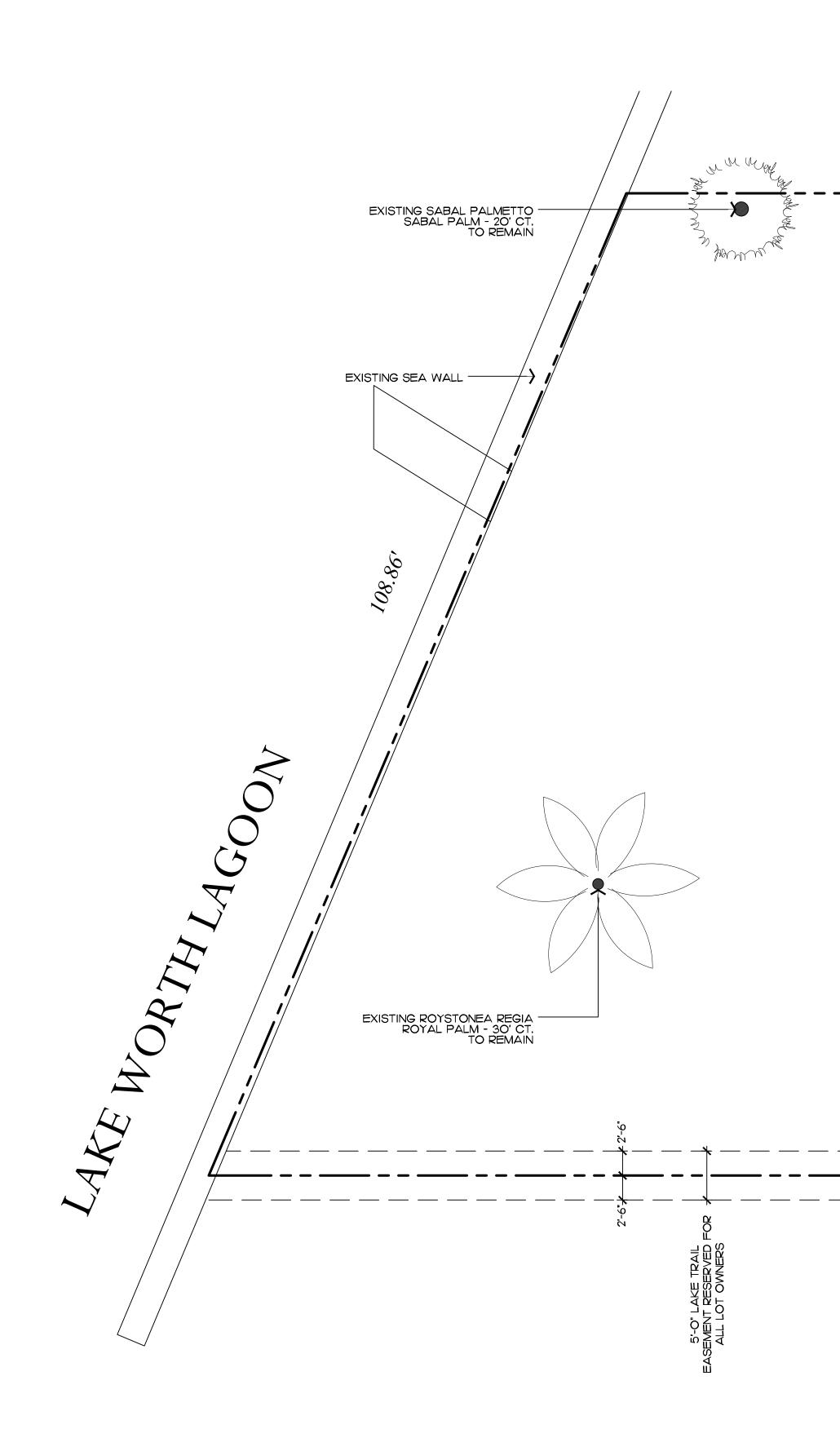
### ∫heet Index

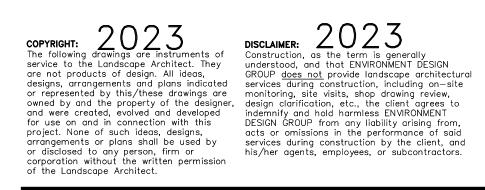
- et
- xisting Conditions Plan
- xisting Conditions Photos
- Fruck Logistics Plan
- Construction Staging & Screening Plan îite Plan
- andscape Open Space Calculations
- andscape Plan
- \_andscape∫chedule
- andscape Rendering
- Rendered Landscape Elevations














107.5'


167.76'

LAWN

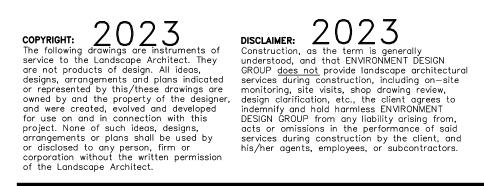
Existing Vegetation Inventory & Action Plan \_\_\_\_\_\_\_\_



←☆



Aerial View







ARC-23-153








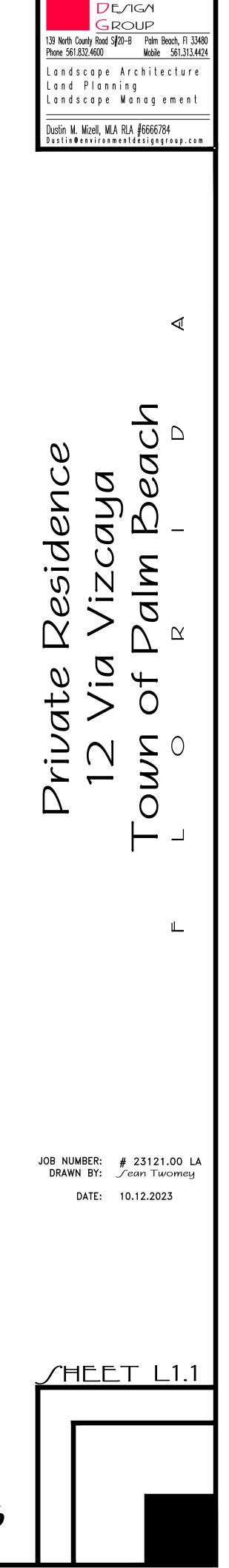




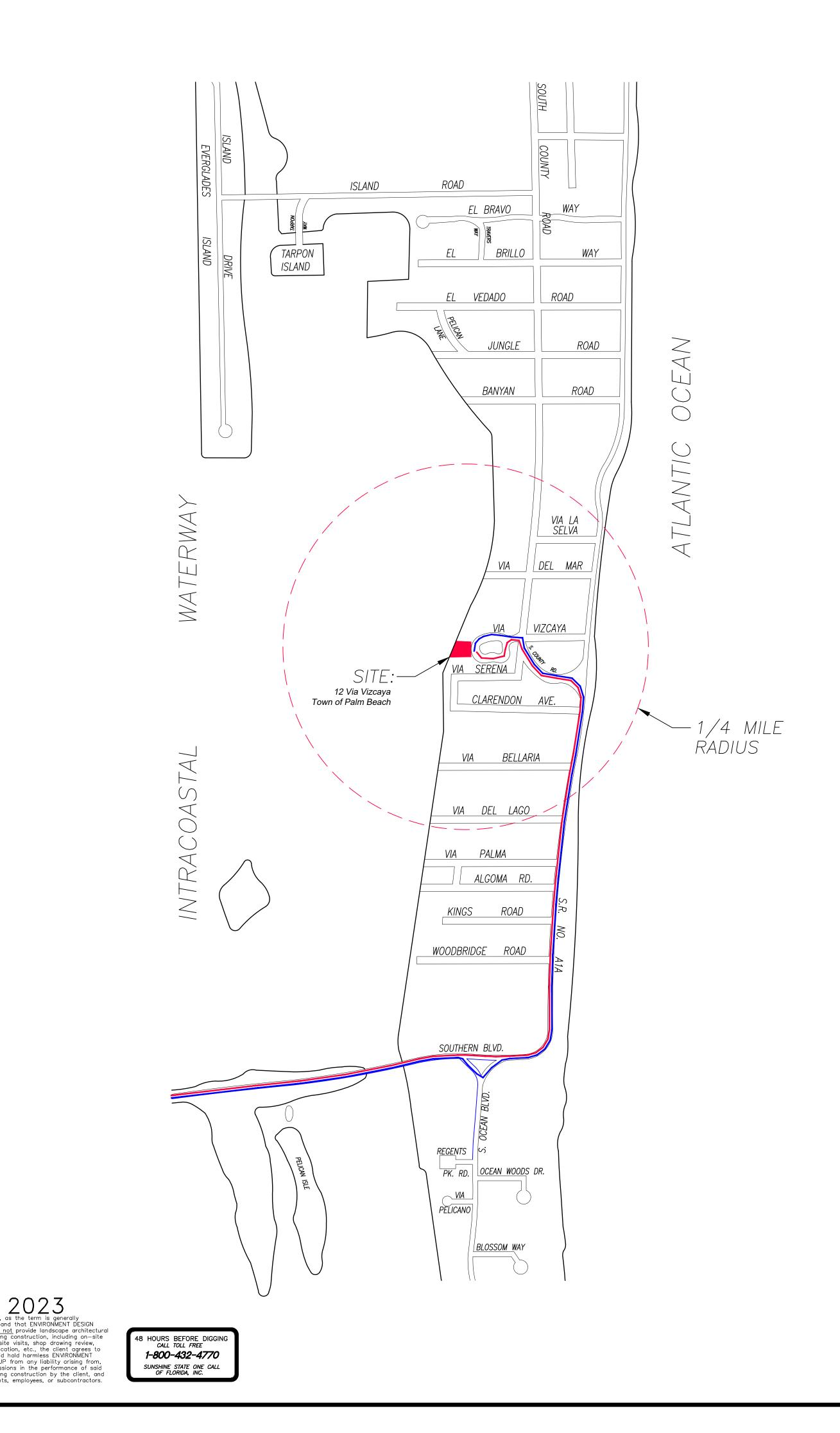


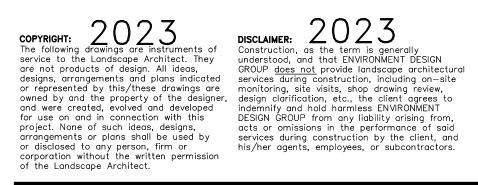
# Existing Conditions – Images





AVIROAME/





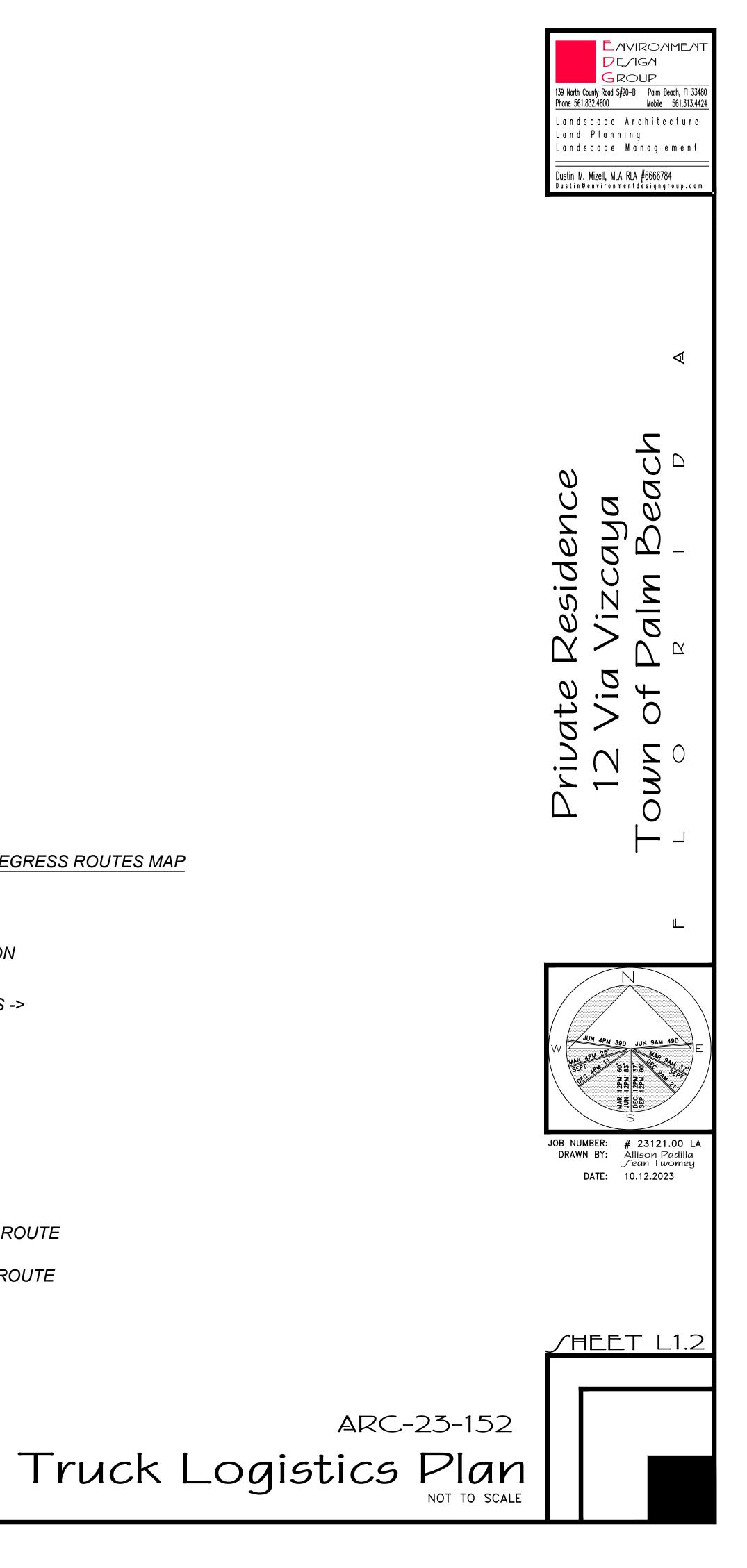
PROPOSED TRUCK INGRESS / EGRESS ROUTES MAP

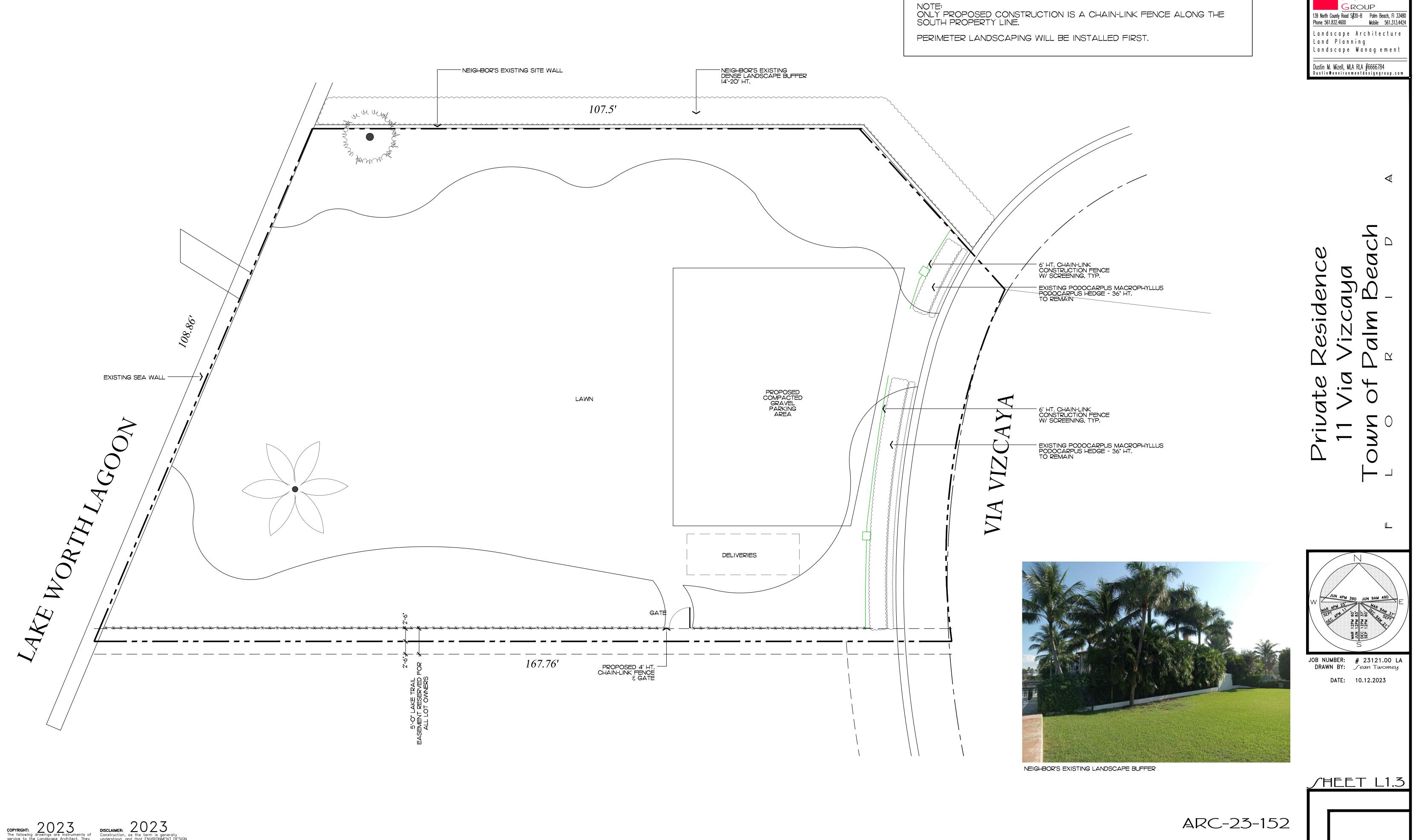
SCHEDULE:

MONTH 1: LANDSCAPE INSTALLATION LARGEST TRUCK -> LANDSCAPE TRUCKS -> SOD IRRIGATION

PROPOSED INGRESS TRUCK ROUTE

PROPOSED EGRESS TRUCK ROUTE





or disclosed to any person, firm or corporation without the written permission of the Landscape Architect.



48 HOURS BEFORE DIGGING CALL TOLL FREE 1-800-432-4770 SUNSHINE STATE ONE CALL OF FLORIDA, INC.

Construction / creening & / taging Plan

EAVIROAMEA

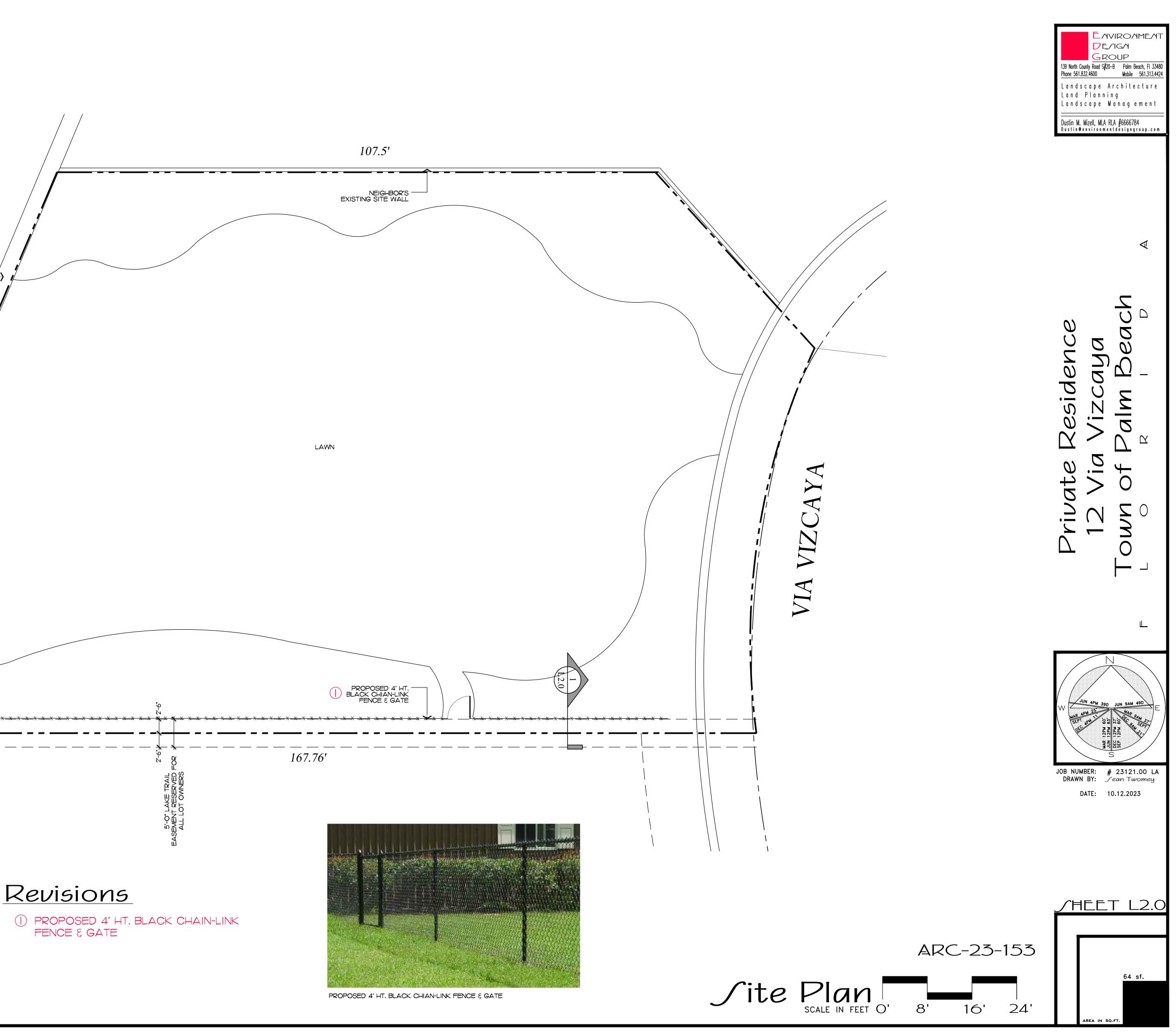
64 sf.

REA IN SQ.FT.

**D**E/IG/I



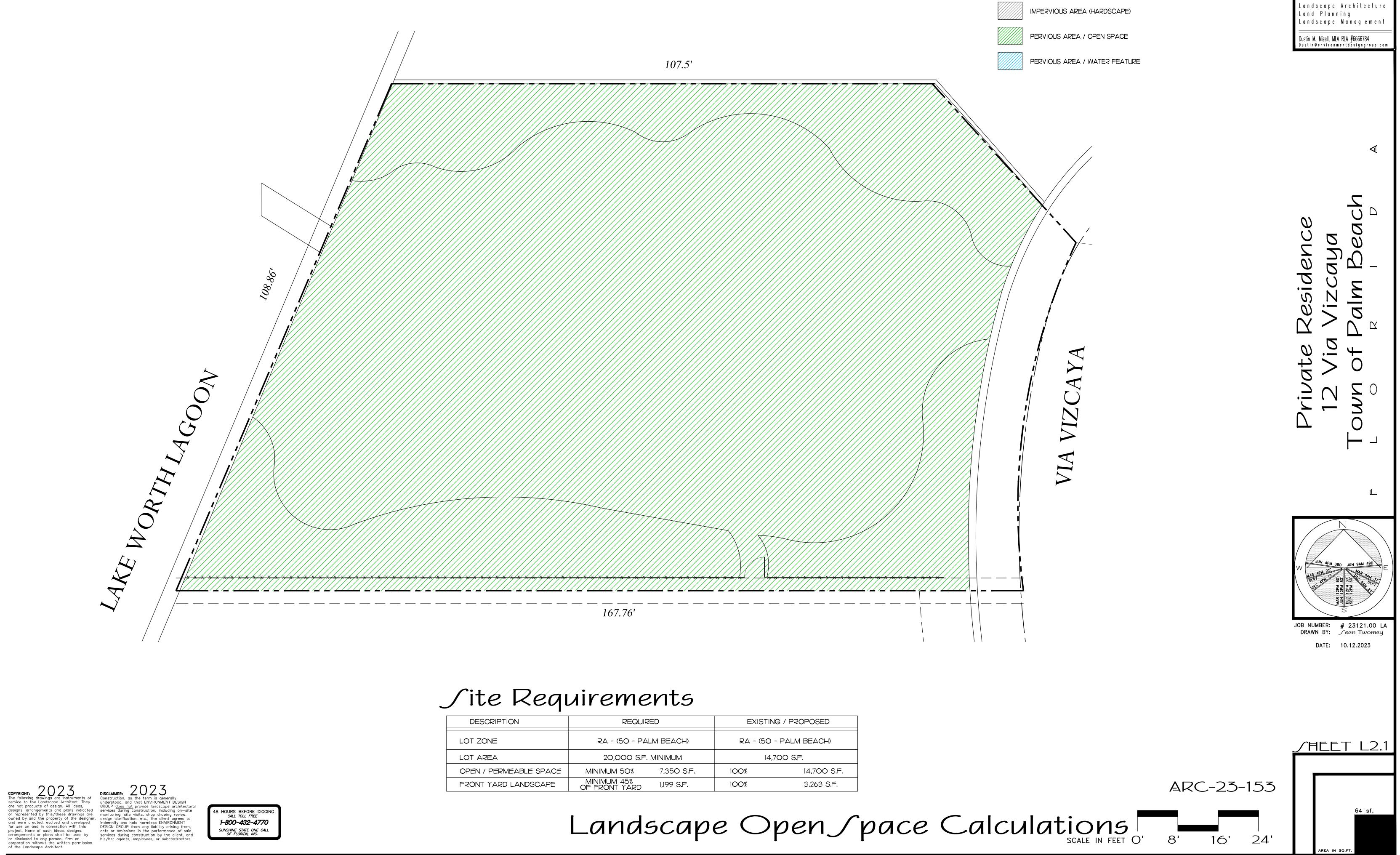















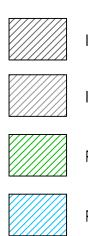






SCRIPTION	REQUIRED		EXISTING / PROPOSE		
IONE	RA - (50 - PAL	M BEACH)	RA - (50	- PALM BEACH)	
AREA	20,000 S.F.	MINIMUM	14,	700 S.F.	
/ PERMEABLE SPACE	MINIMUM 50%	7,350 S.F.	100%	14,700 S.F.	
T YARD LANDSCAPE	MINIMUM 45% OF FRONT YARD	1,199 S.F.	100%	3,263 S.F.	

### Legend



IMPERVIOUS AREA (HOUSE/STRUCTURE) IMPERVIOUS AREA (HARDSCAPE)

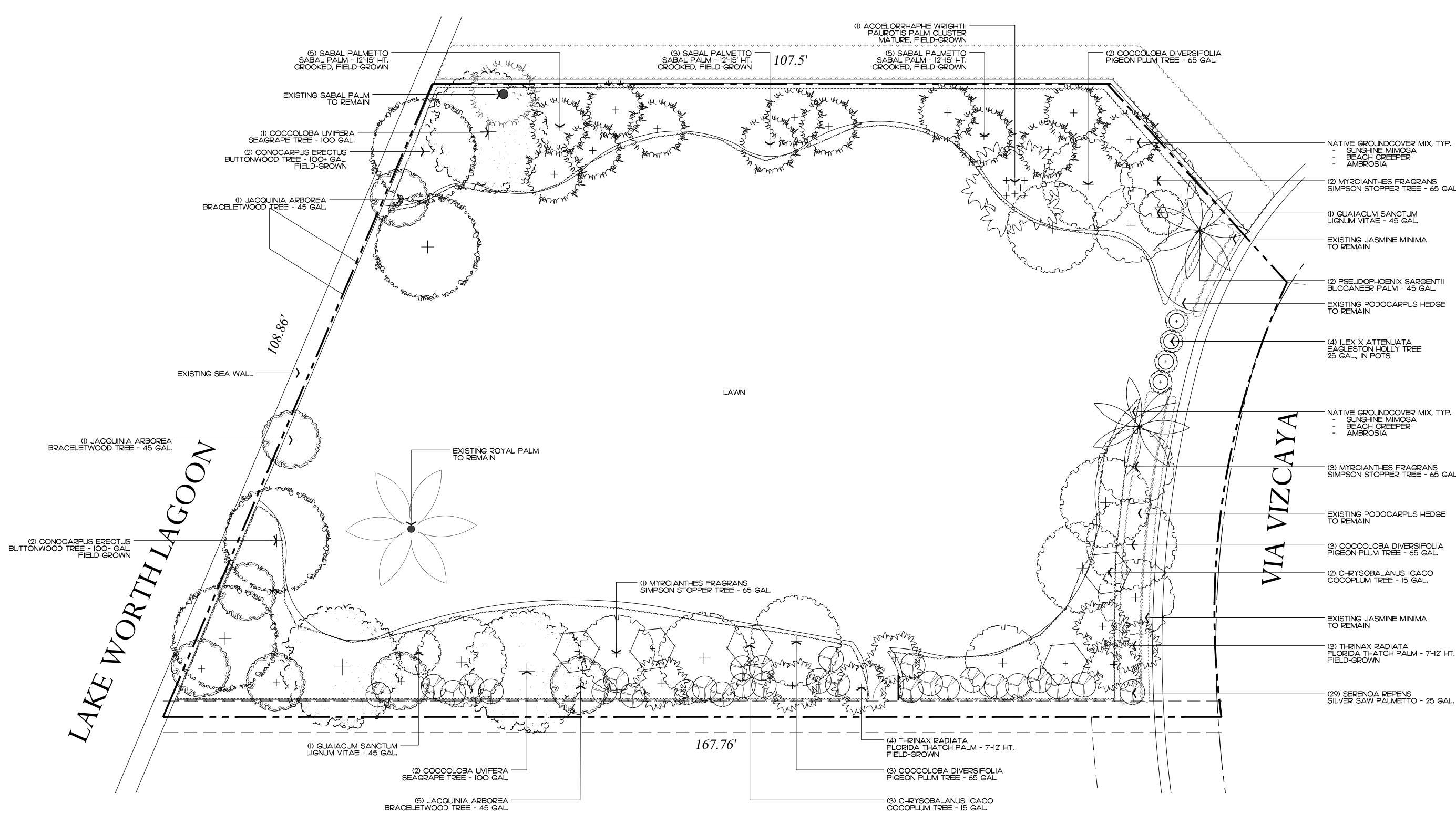
ENVIRONMENT

DE/IG/ 

 139 North County Road S#20-B
 Palm Beach, FI 33480

 Phone 561.832.4600
 Mobile 561.313.4424

AREA IN SQ.FT.





Landscape Plan Scale IN FEET O'

EAVIROAMEA **D**E/IG/I GROUP 139 North County Road S#20–B Palm Beach, FI 3348 Phone 561.832.4600 Mobile 561.313.4424 Landscape Architecture Land Planning Landscape Management Dustin M. Mizell, MLA RLA #6666784 Dustin@environmentdesigngroup.com

 $\triangleleft$ 

 $\Box \frac{1}{C}$ 

Δ

- BEACH CREEPER - AMBROSIA	
2) MYRCIANTHES FRAGRANS IMPSON STOPPER TREE - 65 G/	Δ
) GUAIACUM SANCTUM IGNUM VITAE - 45 GAL.	
XISTING JASMINE MINIMA O REMAIN	

- (2) PSEUDOPHOENIX SARGENTII BUCCANEER PALM - 45 GAL. - EXISTING PODOCARPUS HEDGE TO REMAIN

- (4) ILEX X ATTENUATA EAGLESTON HOLLY TREE 25 GAL., IN POTS

NATIVE GROUNDCOVER MIX, TYP. - SUNSHINE MIMOSA - BEACH CREEPER AMBROSIA

- (3) MYRCIANTHES FRAGRANS SIMPSON STOPPER TREE - 65 GAL.

- EXISTING PODOCARPUS HEDGE TO REMAIN

- (3) COCCOLOBA DIVERSIFOLIA PIGEON PLUM TREE - 65 GAL.

- (2) CHRYSOBALANUS ICACO COCOPLUM TREE - 15 GAL.

- EXISTING JASMINE MINIMA TO REMAIN

- (3) THRINAX RADIATA FLORIDA THATCH PALM - 7'-12' HT. FIELD-GROWN

- (29) SERENOA REPENS SILVER SAW PALMETTO - 25 GAL.

8'

24'

16'

Ľ D  $\mathcal{O}$ В И 2 <u>Д)</u> D 7 <u>S</u>  $\mathbf{\Sigma}$ ·----- $\mathcal{O}$ • ------Δ  $\mathbf{N}$  $\mathbf{\Sigma}$ 0  $\mathcal{O}$ 4 -----+ Δ - $\boldsymbol{\Sigma}$ • ----- $\mathbf{\Sigma}$ \_\_\_\_\_  $\frown$  $\bigcirc$ 

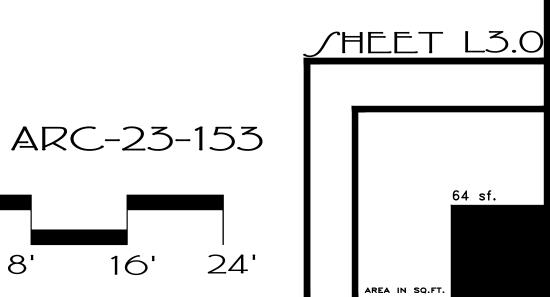
**\_\_\_\_** 

Ш

 $\mathcal{O}$ 

JOB NUMBER: # 23121.00 LA DRAWN BY: Jean Twomey

DATE: 10.12.2023



Palm	5					Shrul	05		
SYMBOL	PLANT NAM	1E	QTY.	DESCRIPTION	NATIVE	SYMBOL	PLANT NA	AME	QT
and the second	ACOE LORRHA PAUROTIS PA		1	MATURE FIELD GROWN	YES	$\bigcirc$	SERENOA RE SILVER SA	EPENS W PALMETTO	
×	PSEUDOPHOEN BUCCANEER		2	45 GAL	YES	$\langle \cdot \rangle$	CHRYSOBAL	ANUS ICACO 'HORIZONTALIS'	,
3 <sup>4-4-4</sup> 46 3 <sup>4</sup> + 3 <sup>4</sup> 3 <sup>3</sup> #79674	SABAL PALMET SABAL PALM		13	12'-15' HT/CROOKED, FIELD GROWN	YES				
50000002 50 + 51 50000000	THRINAX RADIA FLORIDA THA		7	7'-12' HT, FIELD GROWN	YES			TOTAL SHRUBS: NATIVE SPECIES:	34 (I
		TOTAL PALMS: ATIVE SPECIES:	23 23 (100%)						

Trees					
SYMBOL	PLANT N	AME	QTY.	DESCRIPTION	NATIVE
+ +	COCCOLOE PIGEON	BA DIVERSIFOLIA PLUM	8	65 GAL	YES
	COCCOLOE SEAGRA	BA UVIFERA PE	3	IOO GAL	YES
+	CONOCARE	PUS ERECTUS WOOD	4	100+ GAL, FIELD GROWN	YES
$\bigcirc$	ILEX X ATT EAGLES	ENUATA TON HOLLY TREE	4	25 GAL., IN POTS	YES
$\odot$	GUAIACUM LIGNUM		2	45 GAL	YES
+	JACQUINIA BRACELI	ARBOREA ETWOOD	7	45 GAL	YES
South And		HES FRAGRANS N STOPPER	6	6'-12' OA HT DOUBLE	YES
		TOTAL TREES: NATIVE SPECIES:	34 34 (100%)		







Shrul	05				EAVIROAMEAT DELIGA GROUP 139 North County Road S#20-B Palm Beach, FI 33480 Phone 561.832.4600 Mobile 561.313.4424 Landscape Architecture Land Planning Landscape Management
SYMBOL	PLANT NAME	QTY.	DESCRIPTION	NATIVE	Dustin M. Mizell, MLA RLA #66666784 Dustin@environmentdesigngroup.com
$\bigcirc$	SERENOA REPENS	29	25 GAL	YES	
(+)	SILVER SAW PALMETTO CHRYSOBALANUS ICACO 'HORIZON HORIZONTAL COCOPLUM	JTALIS' 5	15 GAL	YES	
	TOTAL SHRUBS: NATIVE SPECIES:	34 34 (100)	%)		Ą
Grou Symbol	ndcovers Plant NAME	QTY.	DESCRIPTION	NATIVE	Zesidence Vizcaya Palm Beach
	AMBROSIA HISPIDA AMBROSIA	500+	I GAL., 8" O.C.	YES	o < at
	ERNODEA LITTORALIS BEACH CREEPER	500+	I GAL., 8" O.C.	YES	
{}	MIMOSA STRIGILLOSA SUNSHINE MIMOSA	500+	I GAL., 8" O.C.	YES	□ Ū
	TOTAL SHRUBS: NATIVE SPECIES:	1500+ 1500 (100)	2)		, ⊾
Lawr Symbol/key	1 & Mulch plant name	QTY.	DESCRIPTION		
LAWN	DIAMOND ZOYSIA LAWN	AS NEEDED	SOD PALLETS		JOB NUMBER: # 23121.00 LA DRAWN BY: Allison Padilla DATE: 10.12.2023
PLANTING BED	SHREDDED EUCALYPTUS MULCH	AS NEEDED	MULCH ALL BEDS 3" MIN. DEPTH		DATE: 10.12.2025
					<u>∕HEET L3.1</u>
				ARC-23-153	
		F	Planting	Schedule	64 sf. Area in sq.ft.

SYMBOL	PLANT NAME	QTY.	DESCRIPTION	NATIVE	Dustin M. Mizell, MLA RLA #6666784 Dustin@environmentdesigngroup.c
$\bigcirc$	SERENOA REPENS SILVER SAW PALMETTO	29	25 GAL	YES	
$\langle \cdot \rangle$	CHRYSOBALANUS ICACO 'HORIZON HORIZONTAL COCOPLUM	NTALIS' 5	15 GAL	YES	
	TOTAL SHRUBS: NATIVE SPECIES:	34 34 (100%	8)		A
SYMBOL	NACOVERS PLANT NAME AMBROSIA HISPIDA	QTY. 500+	DESCRIPTION	NATIVE	ce Residence Via Vizcaya of Palm Beac
	AMBROSIA ERNODEA LITTORALIS	500+	I GAL., 8" O.C.	YES	$2 \sim 20$
	BEACH CREEPER MIMOSA STRIGILLOSA SUNSHINE MIMOSA	500+	I GAL., 8" O.C.	YES	
	TOTAL SHRUBS: NATIVE SPECIES:	1500+ 1500 (100%	g)		لــ •ـــ
	n & Mulch				
	PLANT NAME	QTY.	DESCRIPTION		
MBOL/KEY		QTY.	DESCRIPTION		
		QTY. AS NEEDED AS NEEDED	DESCRIPTION SOD PALLETS MULCH ALL BEDS 3" MIN. DEPTH		JOB NUMBER: # 23121.00 L DRAWN BY: Allison Padilla DATE: 10.12.2023









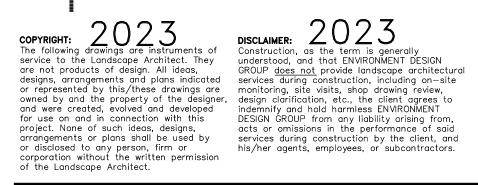


# Front / East Elevation






### North Elevation









**D**E/IG/I GROUP

