



Private Residence 11 Via Vizcaya Town of Palm Beach

Aerial View

Landscape Legend

Property Address:	11 Via Viscaya	
Lot Area:	19,994 <i>s</i> .f.	
	Required/Allowed	Proposed
Landscape Open Space:	9,997 JF (50%)	9,662 <i>/</i> F (48.3%)
LQ/ to be altered	M/A	2,735 / F (28.3%)
Perimeter LQ/		M/A
Front Yard LQ/	3,194 JF (45%)	1,858 JF (69.7%)
Native Trees	30%	100%
Native Shrubs & Vines		100%
Native Groundcover	30%	100%

Scope of Work

- Proposed 4' ht. Chain-link fence and gate.
- Additional (100% Mative) landscaping.

Sheet Index

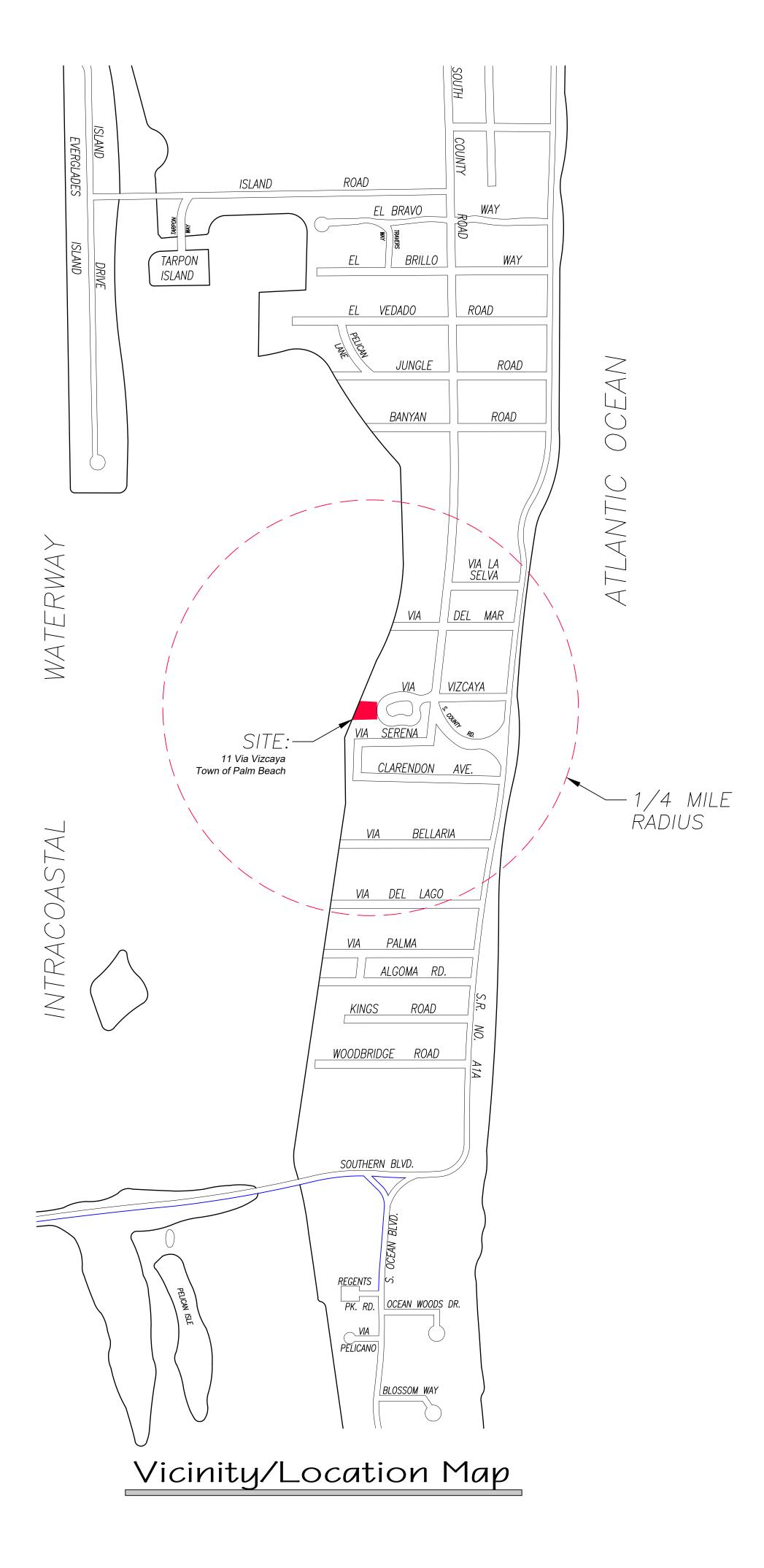
Coversheet

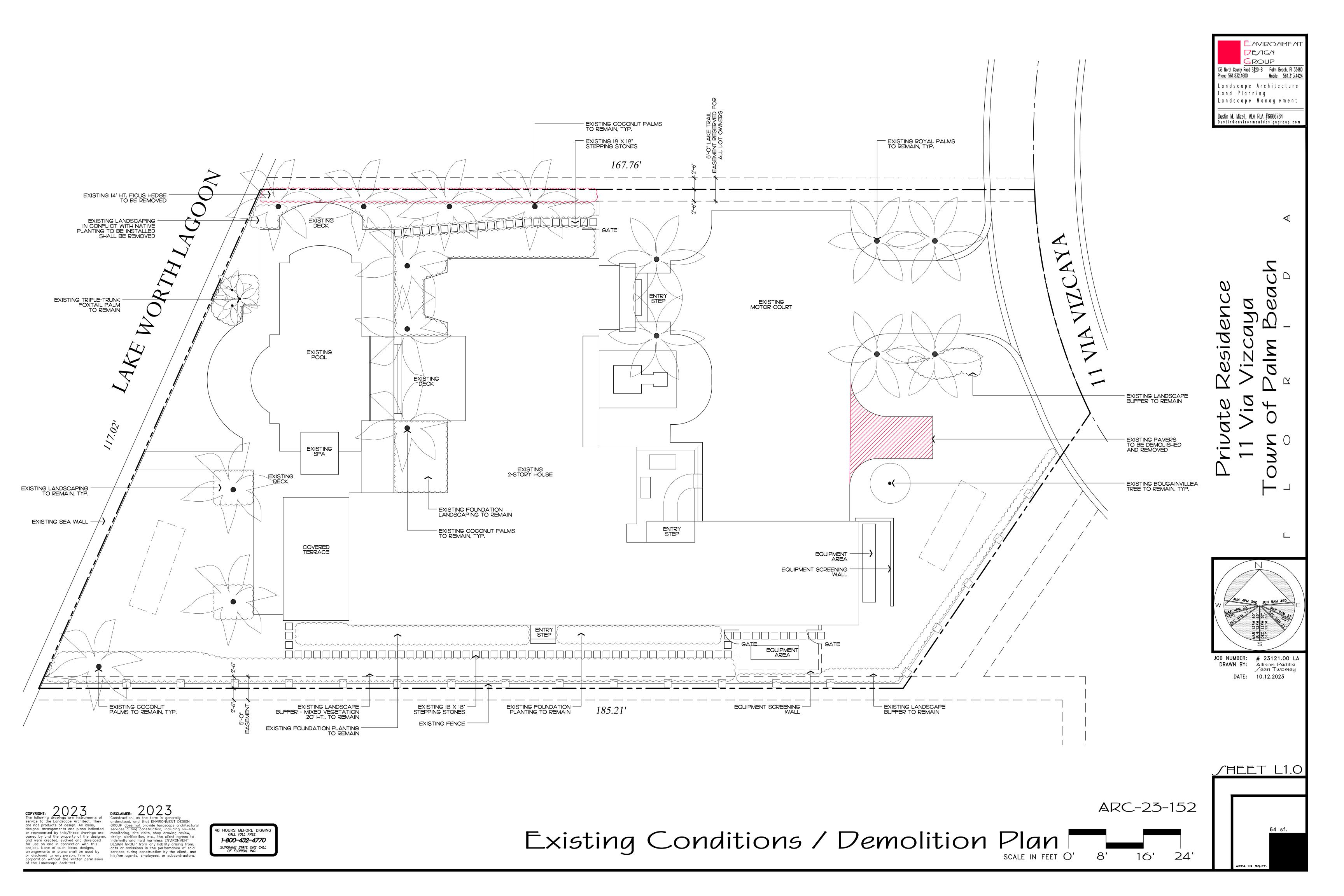
- L1.0 Existing Conditions Plan
- L1.1 Existing Conditions Photos
- L1.2 Truck Logistics Plan
- L1.3 Construction / taging & / creening Plan
- L2.0 *S*ite Plan
- L2.1 Landscape Open Space Calculations
- L2.2 Landscape Alteration Diagram
- L3.0 Landscape Plan
- L3.1 Landscape/chedule
- L4.0 Rendered Landscape Plan
- L4.1 Rendered Landscape Elevation
- L4.2 Rendered Landscape Elevation

Survey

RECEIVED

By yfigueroa at 8:12 am, Oct 13, 2023













Dustin M. Mizell, MLA RLA #6666784 Dustin@environmentdesigngroup.com









JOB NUMBER: # 23121.00 LA DRAWN BY: Jean Twomey DATE: 10.12.2023

✓HEET L1.1

48 HOURS BEFORE DIGGING CALL TOLL FREE 1-800-432-4770

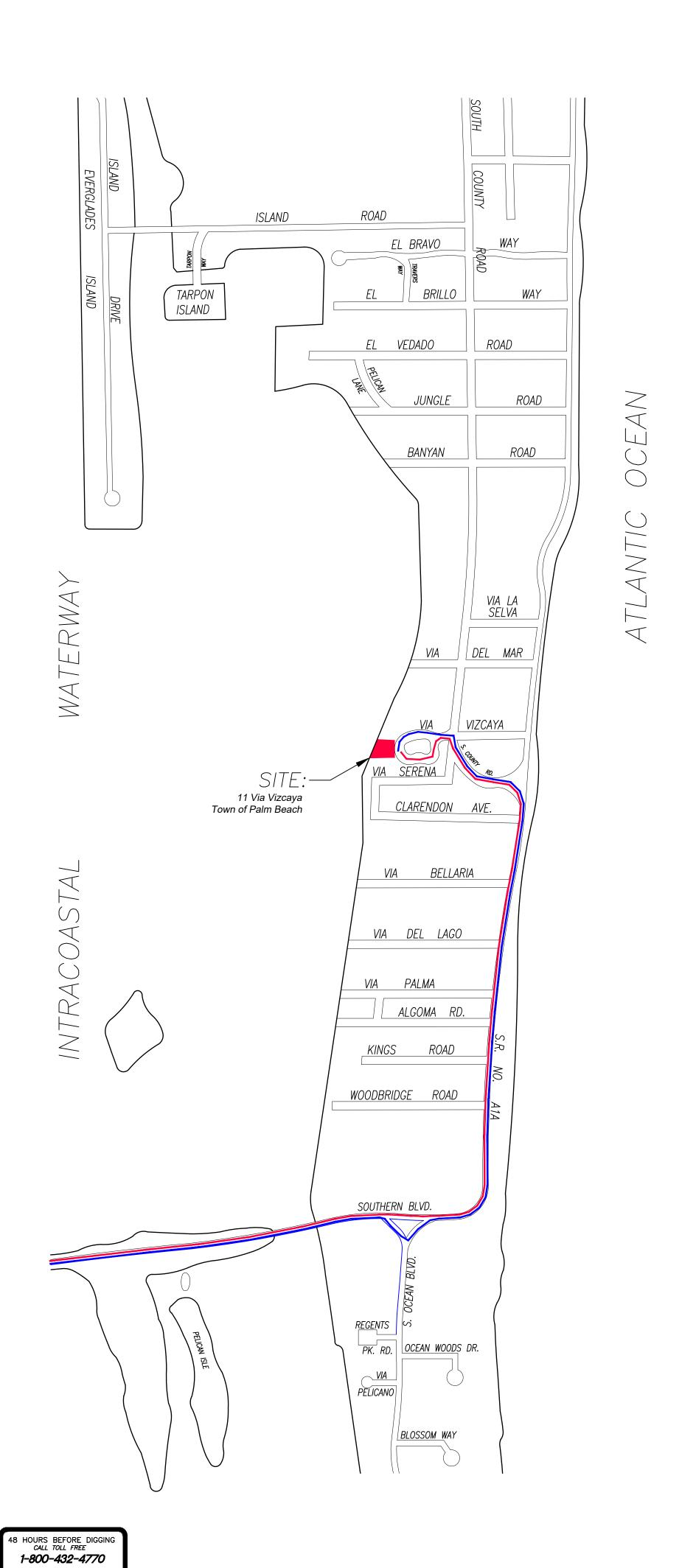
DISCLAIMER:
Construction, as the term is generally understood, and that ENVIRONMENT DESIGN GROUP does not provide landscape architectural services during construction, including on—site monitoring, site visits, shop drawing review, design clarification, etc., the client agrees to indemnify and hold harmless ENVIRONMENT DESIGN GROUP from any liability arising from, acts or omissions in the performance of said services during construction by the client, and his/her agents, employees, or subcontractors.

COPYRIGHT:

The following drawings are instruments of service to the Landscape Architect. They are not products of design. All ideas, designs, arrangements and plans indicated or represented by this/these drawings are owned by and the property of the designer, and were created, evolved and developed for use on and in connection with this project. None of such ideas, designs, arrangements or plans shall be used by or disclosed to any person, firm or corporation without the written permission of the Landscape Architect.



ARC-23-152





SCHEDULE:

MONTH 1: LANDSCAPE INSTALLATION

LARGEST TRUCK ->

LANDSCAPE TRUCKS -> SOD IRRIGATION

PROPOSED INGRESS TRUCK ROUTE

PROPOSED EGRESS TRUCK ROUTE

ARC-23-152

Truck Logistics Plan
NOT TO SCALE

DE/IG/I GROUP 139 North County Road S#20-B Palm Beach, FI 33480 Phone 561.832.4600 Mobile 561.313.4424 Landscape Architecture Land Planning Landscape Management Dustin M. Mizell, MLA RLA #6666784 Dustin@environmentdesigngroup.com

Residence

JOB NUMBER: # 23121.00 LA
DRAWN BY: Allison Padilla
Sean Twomey

DATE: 10.12.2023

SHEET L1.2

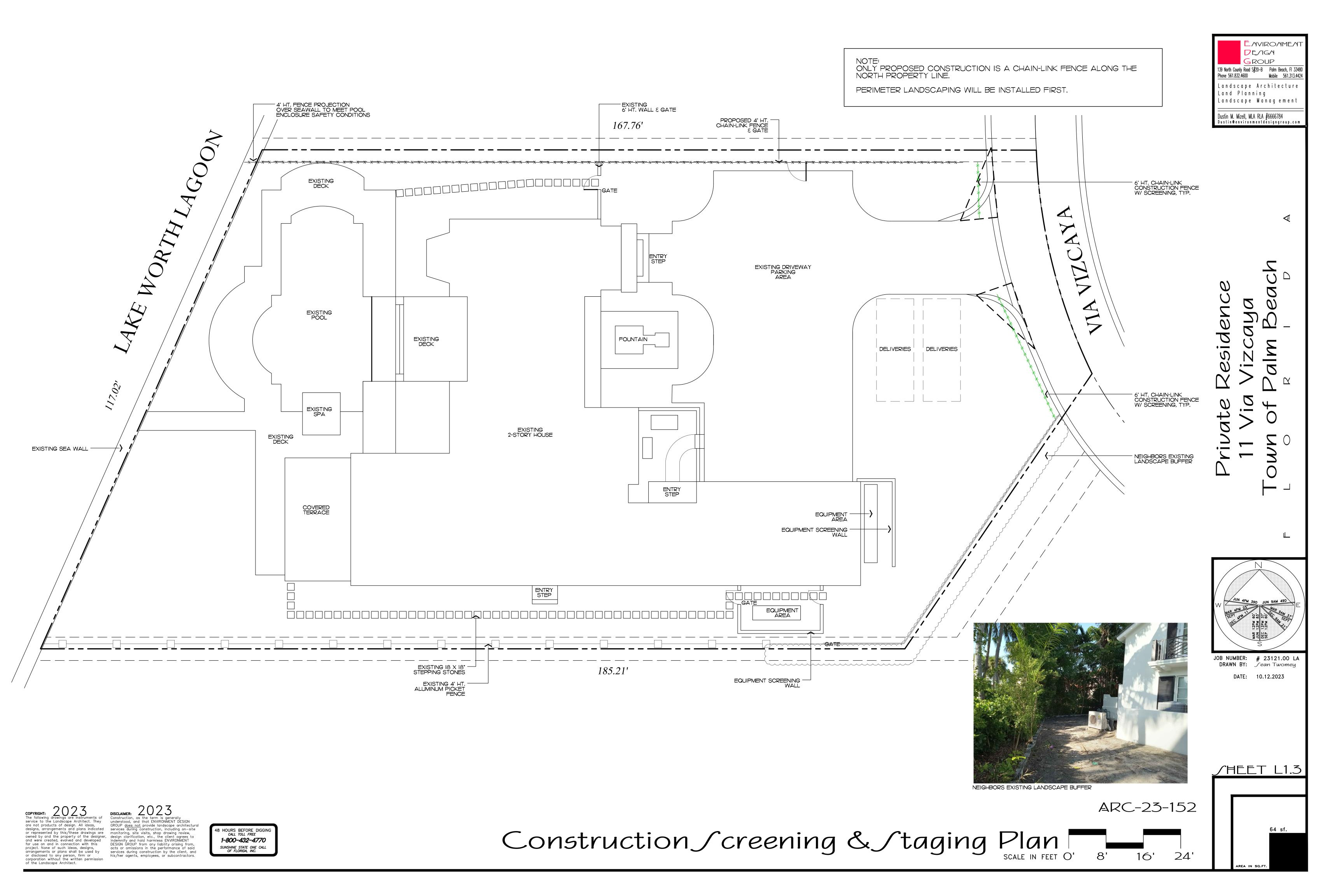
COPYRIGHT:

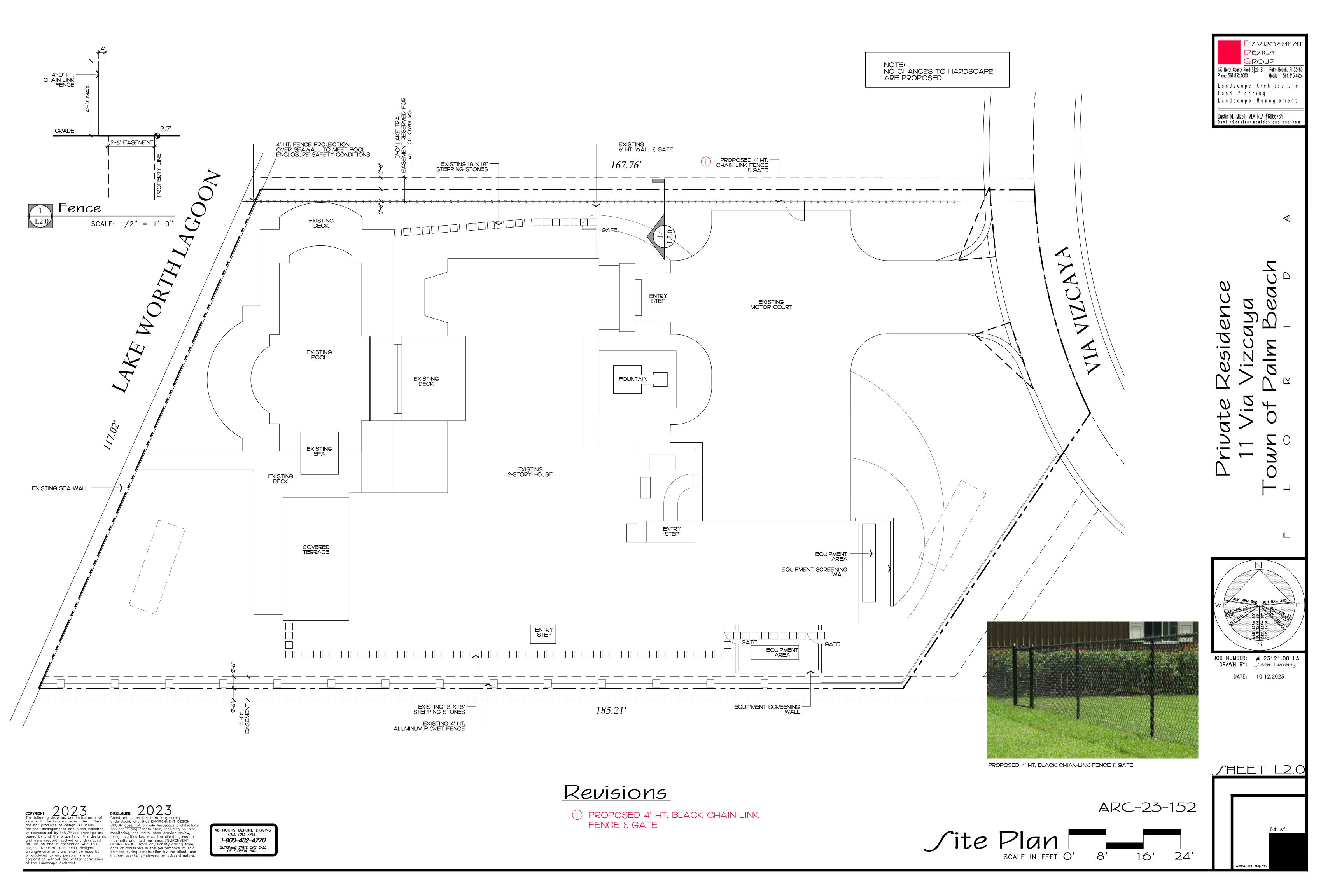
The following drawings are instruments of service to the Landscape Architect. They are not products of design. All ideas, designs, arrangements and plans indicated or represented by this/these drawings are owned by and the property of the designer, and were created, evolved and developed for use on and in connection with this project. None of such ideas, designs, arrangements or plans shall be used by or disclosed to any person, firm or corporation without the written permission of the Landscape Architect.

DISCLAIMER:

Construction, as the term is generally understood, and that ENVIRONMENT DESIGN GROUP does not provide landscape architectural services during construction, including on—site monitoring, site visits, shop drawing review, design clarification, etc., the client agrees to indemnify and hold harmless ENVIRONMENT DESIGN GROUP from any liability arising from, acts or omissions in the performance of said services during construction by the client, and his/her agents, employees, or subcontractors.

SUNSHINE STATE ONE CALL OF FLORIDA, INC.







Site Requirements

PROPOSED DESCRIPTION REQUIRED EXISTING RA - (50 - PALM BEACH) RA - (50 - PALM BEACH) LOT ZONE RA - (50 - PALM BEACH) LOT AREA 20,000 S.F. MINIMUM 19,994 S.F. 19,994 S.F. OPEN / PERMEABLE SPACE 9,997 S.F. 9,480 S.F. 48.3% 9,662 S.F. MINIMUM 50% 47.4% FRONT YARD LANDSCAPE 3,194 S.F. 69.7% 1,858 S.F. 1,858 S.F.

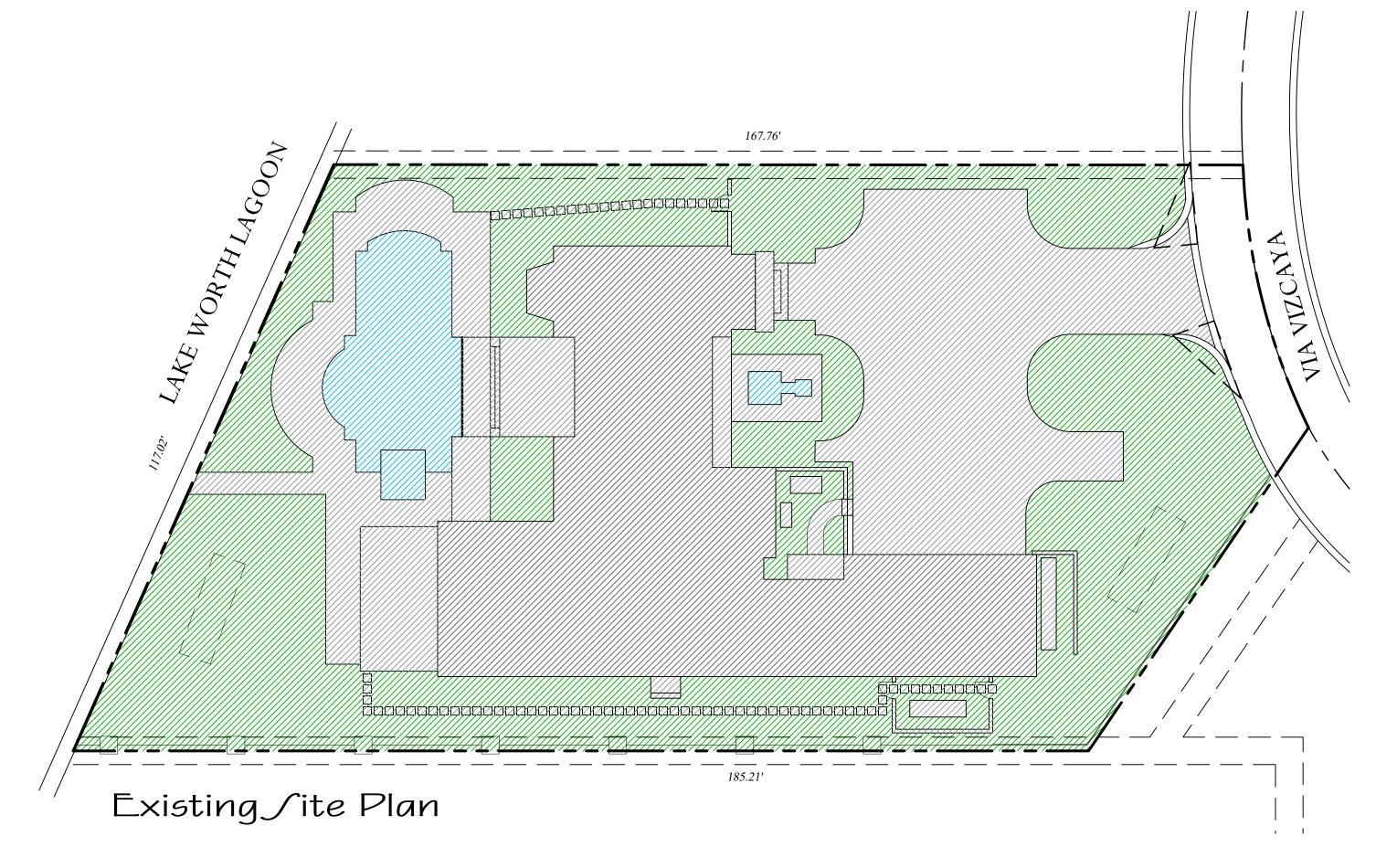
Legend

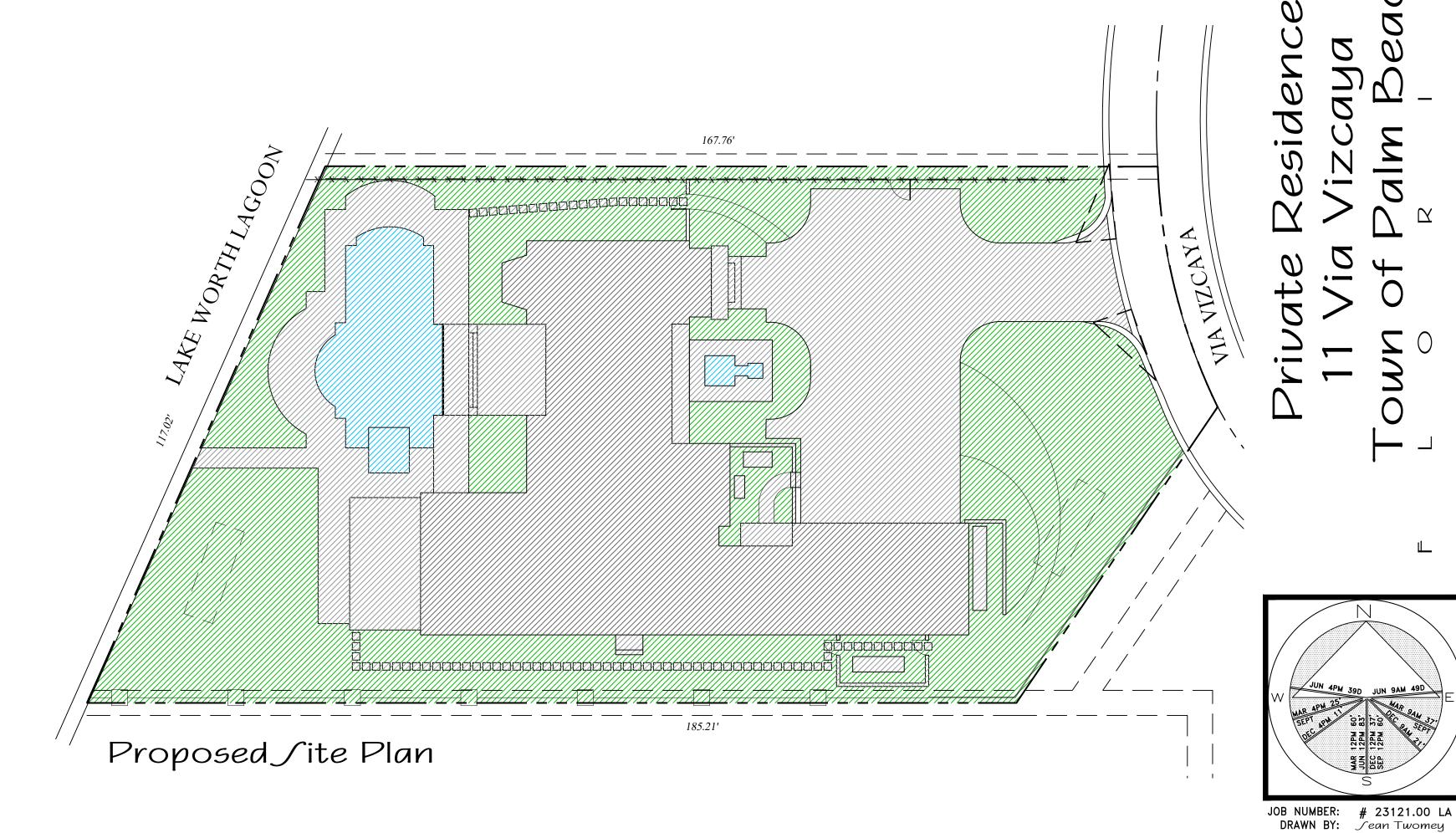
IMPERVIOUS AREA (HOUSE/STRUCTURE)

IMPERVIOUS AREA (HARDSCAPE)

PERVIOUS AREA / OPEN SPACE

PERVIOUS AREA / WATER FEATURE





or disclosed to any person, firm or corporation without the written permission

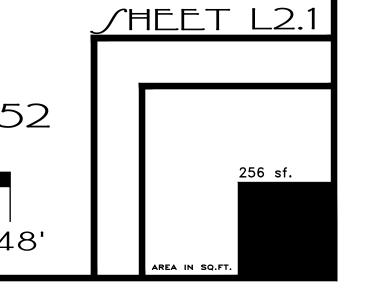
COPYRIGHT:

The following drawings are instruments of service to the Landscape Architect. They are not products of design. All ideas, designs, arrangements and plans indicated or represented by this/these drawings are owned by and the property of the designer, and were created, evolved and developed for use on and in connection with this project. None of such ideas, designs, arrangements or plans shall be used by or disclosed to any person, firm or services during construction by the client, and his/her agents, employees, or subcontractors.

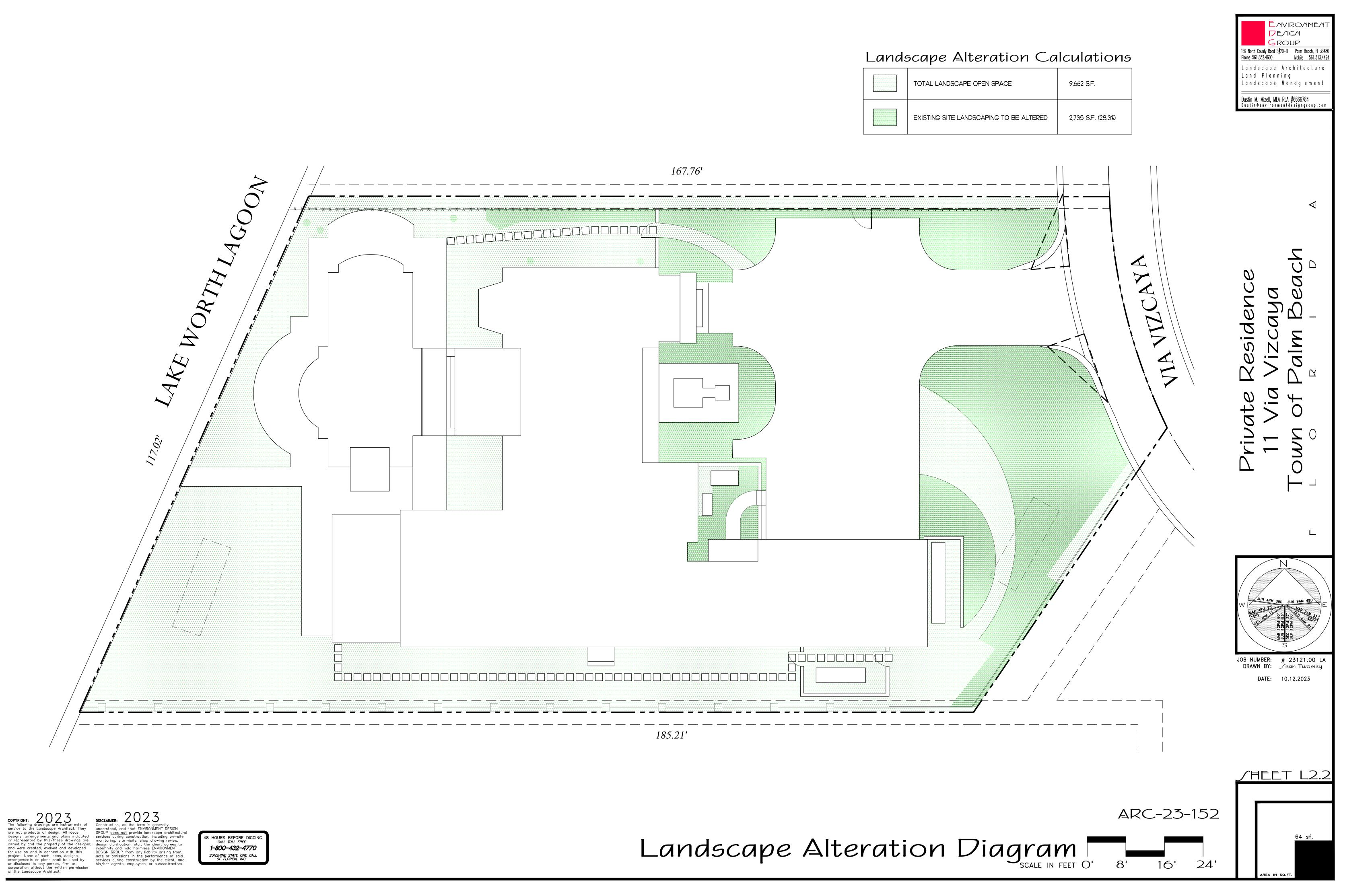
48 HOURS BEFORE DIGGING CALL TOLL FREE
1-800-432-4770

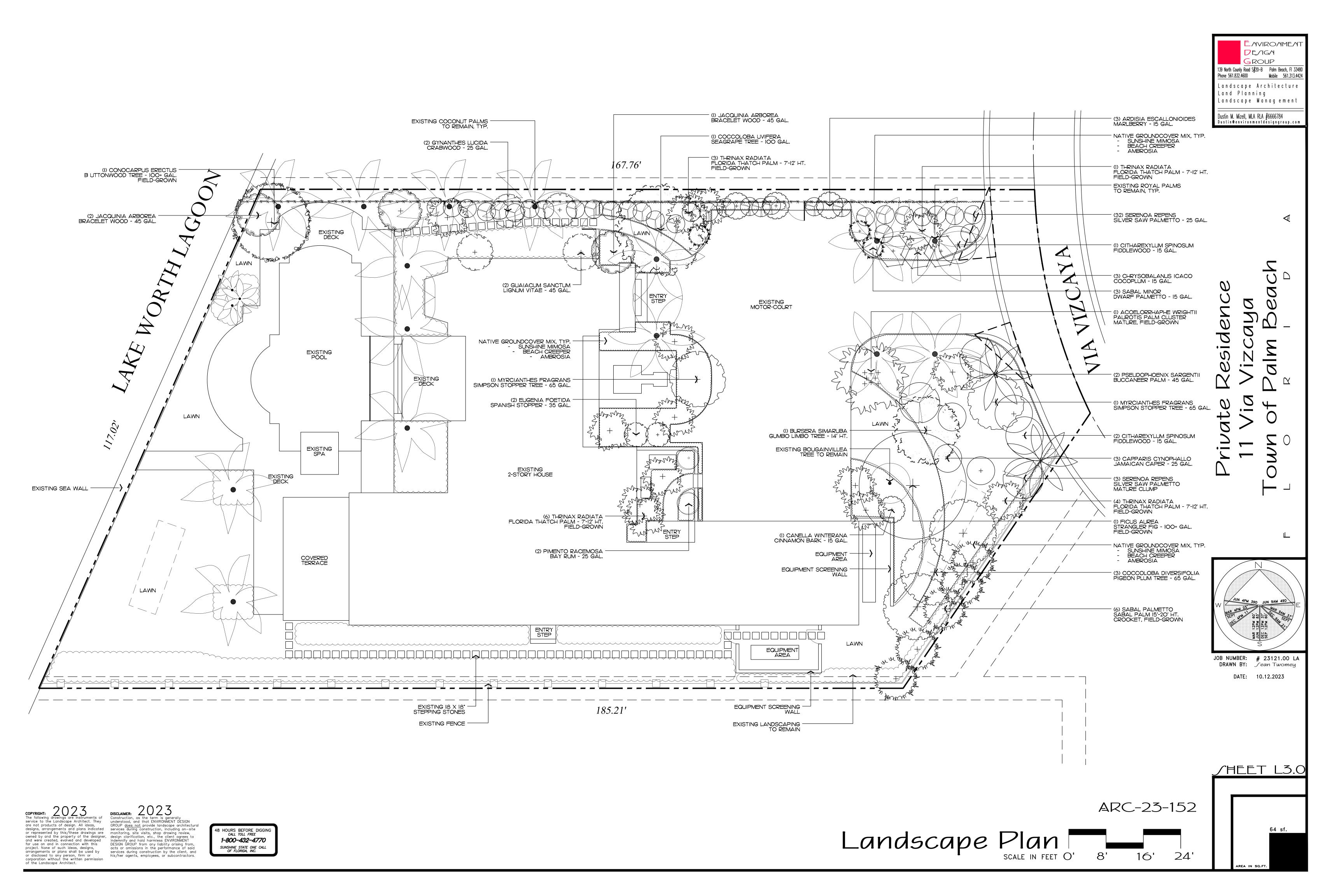
NOTE: NO CHANGES TO HARDSCAPE ARE PROPOSED

ARC-23-152 Landscape Open Space Calculations Scale IN FEET O'



DATE: 10.12.2023





Palms

SYMBOL	PLANT NAME		QTY.	DESCRIPTION	NATIVE
S. S	ACOE LORRHAPHE PAUROTIS PALM		1	MATURE FIELD GROWN	YES
		PSEUDOPHOENIX SARGENTII BUCCANEER PALM		45 GAL	YES
3 + 4 - 4 - 4 - 4 - 4 - 4 - 4 - 4 - 4 - 4	SABAL MIN	NOR PALMETTO	3	I5 GAL	YES
	SERENOA REPENS SILVER SAW PALMETTO		3	MATURE MULTI-CLUMPS	YES
	SERENOA REPENS SILVER SAW PALMETTO		32	25 GAL	YES
State of the state	SABAL PALMETTO SABAL PALM		6	15'-20' HT/CROOKED, FIELD GROWN	YES
5 + 3 5 5 5 5 5 5 5 5 5 5 5 5 5 5 5 5 5	THRINAX RADIATA FLORIDA THATCH PALM		14	7'-17' HT, FIELD GROWN	YES
		TOTAL PALMS: NATIVE SPECIES:	61 61 (100%)		

Trees

SYMBOL	PLANT NAME	QTY.	DESCRIPTION	NATIVE
4 + A	BURSERA SIMARUBA GUMBO LIMBO TREE	1	100 GAL	YES
A H	COCCOLOBA DIVERSIFOLIA PIGEON PLUM	3	65 GAL	YES
(+)	COCCOLOBA UVIFERA SEAGRAPE	1	100 GAL	YES
+	CONOCARPUS ERECTUS BUTTONWOOD	I	100+ GAL, FIELD GROWN	YES
+	EUGENIA FOETIDA SPANISH STOPPER	2	35 GAL	YES
+	FICUS AUREA STRANGLER FIG	I	100+ GAL, FIELD GROWN	YES
(+)	GYNANTHES LUCIDA CRABWOOD	2	25 GAL	YES
\odot	GUAIACUM SANCTUM LIGNUM VITAE	2	45 GAL	YES
+	JACQUINIA ARBOREA BRACELET WOOD	3	45 GAL	YES
© o	PIMENTO RACEMOSA BAY RUM	2	65 GAL	YES
(+)	MYRCIANTHES FRAGRANS SIMPSON STOPPER	2	65 GAL	YES
	TOTAL TREES:	20		

20 (100%)

Shrubs

SYMBOL	PLANT NAME		QTY.	DESCRIPTION	NATIVE
(+)	ARDESIA ESCALLONIOIDES MARLBERRY		3	I5 GAL	YES
\odot		S CYNOPHALLO CAN CAPER	3	25 GAL	YES
+	CHRYSOBALANUS ICACO HORIZONTAL COCOPLUM		3	I5 GAL	YES
+	CITHAREXYLUM SPINOSUM FIDDLEWOOD		3	I5 GAL	YES
(+)	CANELLA WINTERANA CINNAMON BARK		1	I5 GAL	YES
	•	TOTAL SHRUBS: NATIVE SPECIES:	13 13 (100%)		

Groundcovers

SYMBOL	PLANT NAME		QTY.	DESCRIPTION	NATIVE
	AMBROSIA HISPIDA AMBROSIA		500+	I GAL., 8" O.C.	YES
	ERNODEA LITTORALIS BEACH CREEPER		500+	I GAL., 8" O.C.	YES
	MIMOSA STRIGILLOSA SUNSHINE MIMOSA		500+	I GAL., 8" O.C.	YES
		TOTAL SHRUBS:	1500+		

1500 (100%)

Lawn & Mulch

SYMBOL/KEY	PLANT NAME	QTY.	DESCRIPTION
LAWN	DIAMOND ZOYSIA LAWN	AS NEEDED	SOD PALLETS
PLANTING BED	SHREDDED EUCALYPTUS MULCH	AS NEEDED	MULCH ALL BEDS 3" MIN. DEPTH

NATIVE SPECIES:

DE/IG/I Landscape Architecture Land Planning Landscape Management Dustin M. Mizell, MLA RLA #6666784 Dustin@environmentdesigngroup.com

JOB NUMBER: # 23121.00 LA DRAWN BY: Allison Padilla DATE: 10.12.2023

/HEET L3.1

ARC-23-152
Planting schedule

COPYRIGHT:

The following drawings are instruments of service to the Landscape Architect. They are not products of design. All ideas, designs, arrangements and plans indicated or represented by this/these drawings are owned by and the property of the designer, and were created, evolved and developed for use on and in connection with this project. None of such ideas, designs, arrangements or plans shall be used by or disclosed to any person, firm or corporation without the written permission of the Landscape Architect.

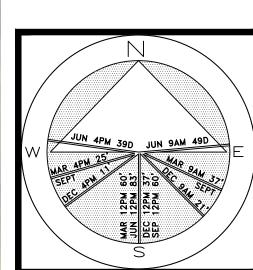
DISCLAIMER:

Construction, as the term is generally understood, and that ENVIRONMENT DESIGN GROUP does not provide landscape architectural services during construction, including on—site monitoring, site visits, shop drawing review, design clarification, etc., the client agrees to indemnify and hold harmless ENVIRONMENT DESIGN GROUP from any liability arising from, acts or omissions in the performance of said services during construction by the client, and his/her agents, employees, or subcontractors.

48 HOURS BEFORE DIGGING CALL TOLL FREE 1-800-432-4770

NATIVE SPECIES:







JOB NUMBER: # 23121.00 LA
DRAWN BY: Allison Padilla DATE: 10.12.2023

∕HEET L4.0

COPYRIGHT:

The following drawings are instruments of service to the Landscape Architect. They are not products of design. All ideas, designs, arrangements and plans indicated or represented by this/these drawings are owned by and the property of the designer, and were created, evolved and developed for use on and in connection with this project. None of such ideas, designs, arrangements or plans shall be used by or disclosed to any person, firm or corporation without the written permission of the Landscape Architect.

DISCLAIMER:

Construction, as the term is generally understood, and that ENVIRONMENT DESIGN GROUP does not provide landscape architectural services during construction, including on—site monitoring, site visits, shop drawing review, design clarification, etc., the client agrees to indemnify and hold harmless ENVIRONMENT DESIGN GROUP from any liability arising from, acts or omissions in the performance of said services during construction by the client, and his/her agents, employees, or subcontractors.

48 HOURS BEFORE DIGGING CALL TOLL FREE 1-800-432-4770



Existing Conditions



JOB NUMBER: # 23121.00 LA
DRAWN BY: Allison Padilla



Front / East Elevation

COPYRIGHT:

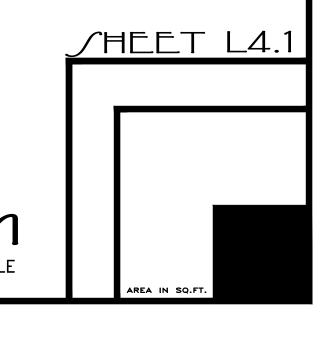
The following drawings are instruments of service to the Landscape Architect. They are not products of design. All ideas, designs, arrangements and plans indicated or represented by this/these drawings are owned by and the property of the designer, and were created, evolved and developed for use on and in connection with this project. None of such ideas, designs, arrangements or plans shall be used by or disclosed to any person, firm or corporation without the written permission of the Landscape Architect.

DISCLAIMER:

Construction, as the term is generally understood, and that ENVIRONMENT DESIGN GROUP does not provide landscape architectural services during construction, including on—site monitoring, site visits, shop drawing review, design clarification, etc., the client agrees to indemnify and hold harmless ENVIRONMENT DESIGN GROUP from any liability arising from, acts or omissions in the performance of said services during construction by the client, and his/her agents, employees, or subcontractors.


48 HOURS BEFORE DIGGING
CALL TOLL FREE
1-800-432-4770

Rendered Landscape Elevation





Existing Conditions



DE/IGM GROUP

Landscape Architecture Land Planning Landscape Management

JOB NUMBER: # 23121.00 LA DRAWN BY: Allison Padilla



Side / Morth Elevation

COPYRIGHT:

The following drawings are instruments of service to the Landscape Architect. They are not products of design. All ideas, designs, arrangements and plans indicated or represented by this/these drawings are owned by and the property of the designer, and were created, evolved and developed for use on and in connection with this project. None of such ideas, designs, arrangements or plans shall be used by or disclosed to any person, firm or corporation without the written permission of the Landscape Architect.

DISCLAIMER:

Construction, as the term is generally understood, and that ENVIRONMENT DESIGN GROUP does not provide landscape architectural services during construction, including on—site monitoring, site visits, shop drawing review, design clarification, etc., the client agrees to indemnify and hold harmless ENVIRONMENT DESIGN GROUP from any liability arising from, acts or omissions in the performance of said services during construction by the client, and his/her agents, employees, or subcontractors.

48 HOURS BEFORE DIGGING CALL TOLL FREE
1-800-432-4770

Rendered Landscape Elevation
NOT TO SCALE

