
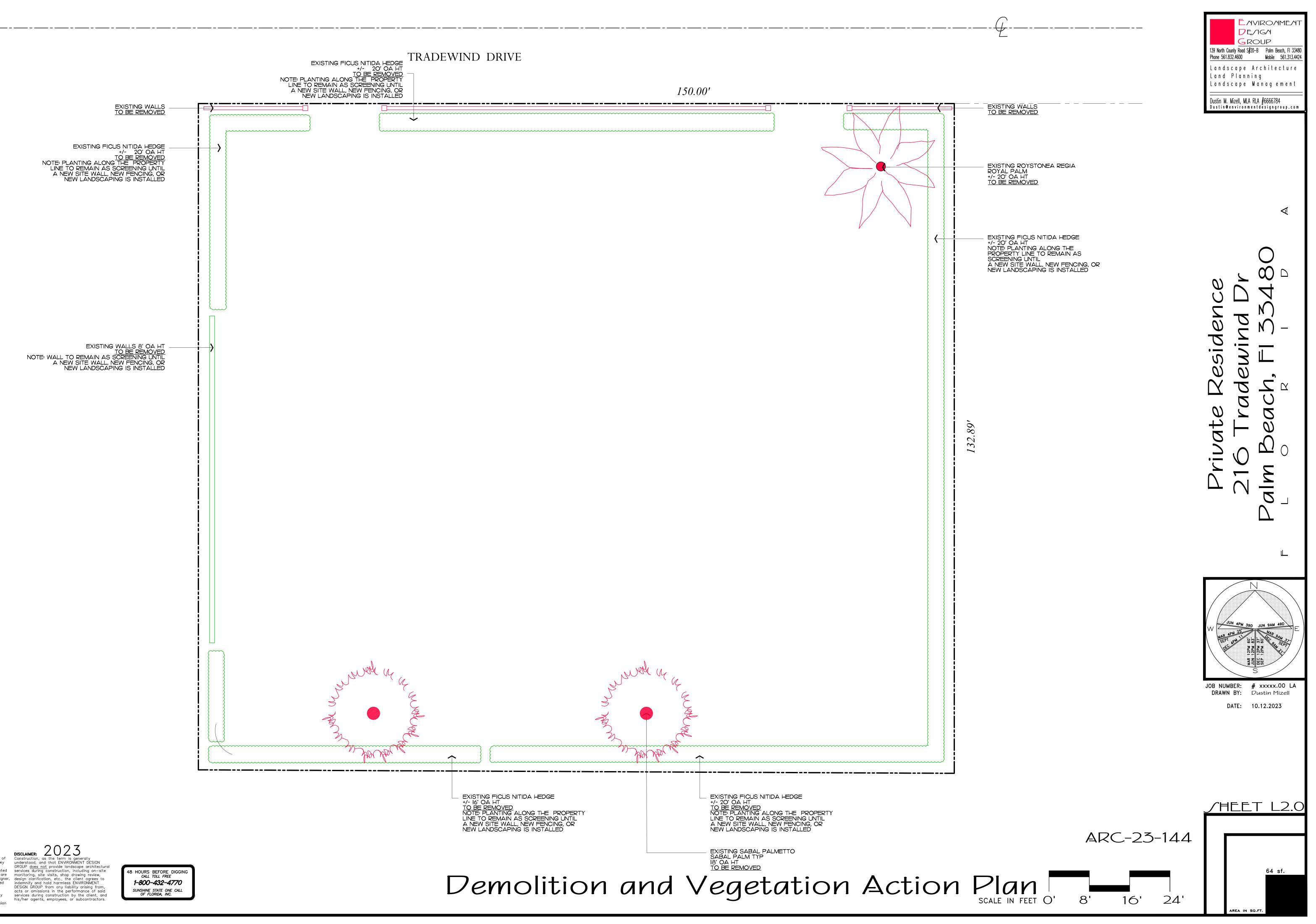
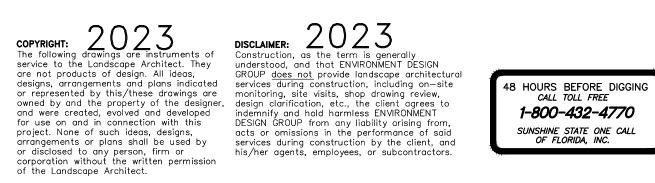


OA HT	150.00'
	
•	

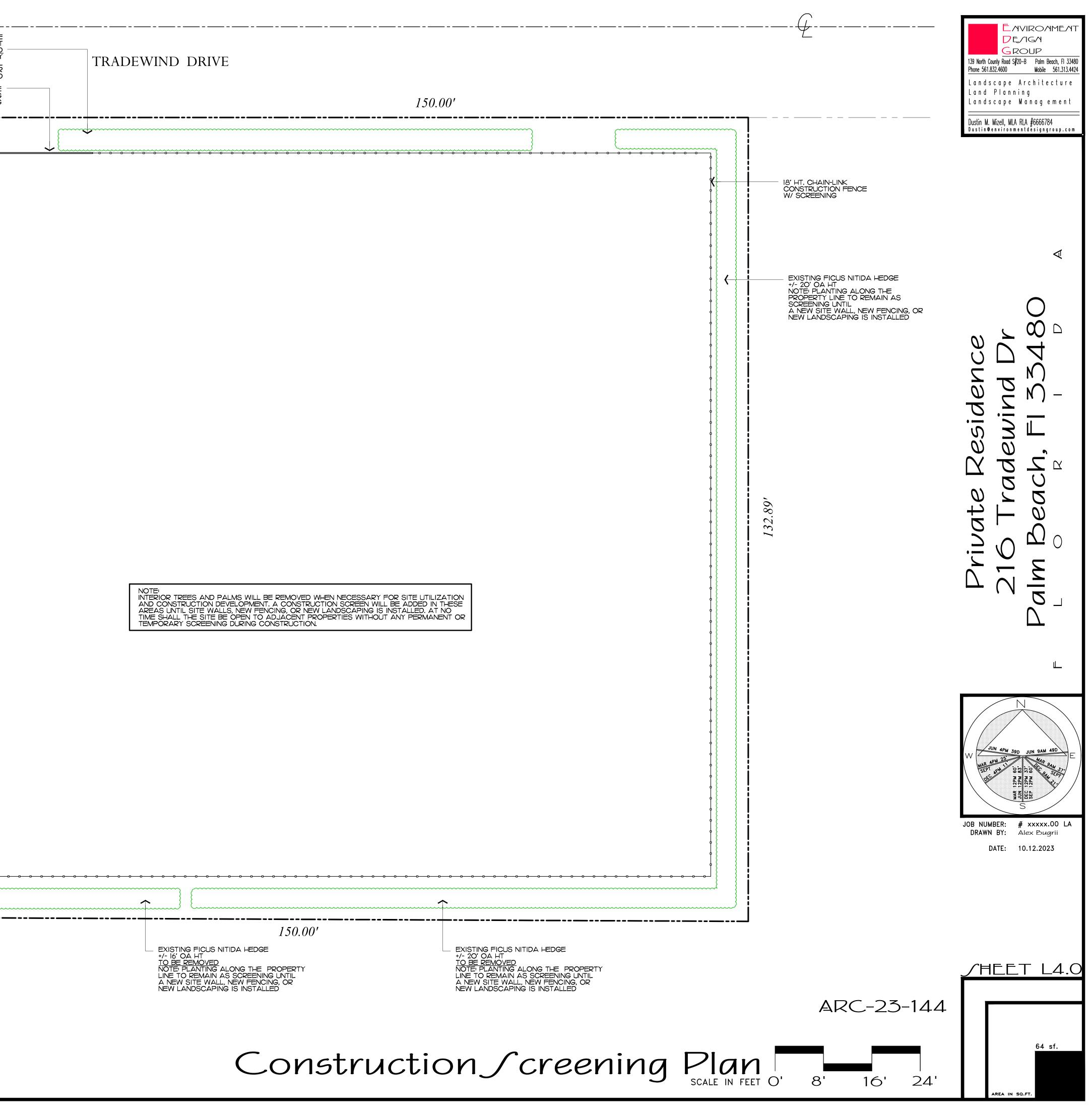






	EXISTING FICUS NITIDA HEDGE +/- 20' OA HT <u>TO BE REMOVED</u> NOTE: PLANTING ALONG THE PROPERTY LINE TO REMAIN AS SCREENING UNTIL A NEW SITE WALL, NEW FENCING, OR NEW LANDSCAPING IS INSTALLED 6' HT. X 20' WIDE CHAIN-LINK ROLLING GATE W/ SCREENING	TRADEWIND DRIVE 150.00'
EXISTING FICUS NITIDA HEDGE +/- 20' OA HT <u>TO BE REMOVED</u> NOTE: PLANTING ALONG THE PROPERTY LINE TO REMAIN AS SCREENING UNTIL A NEW SITE WALL, NEW FENCING, OR NEW LANDSCAPING IS INSTALLED		
EXISTING WALLS & OA HT TO BE REMOVED NOTE: WALL TO REMAIN AS SCREENING UNTIL A NEW SITE WALL, NEW FENCING, OR NEW LANDSCAPING IS INSTALLED		
132.		NOTE: INTERIOR TREES AND PALMS WILL BE REMOVED WHEN NECESSARY FOR SITE UTILIZATION AND CONSTRUCTION DEVELOPMENT. A CONSTRUCTION SCREEN WILL BE ADDED IN THESE AREAS UNTIL SITE WALLS, NEW FENCING, OR NEW LANDSCAPING IS INSTALLED, AT NO TIME SHALL THE SITE BE OPEN TO ADJACENT PROPERTIES WITHOUT ANY PERMANENT OR TEMPORARY SCREENING DURING CONSTRUCTION.
		150.00'



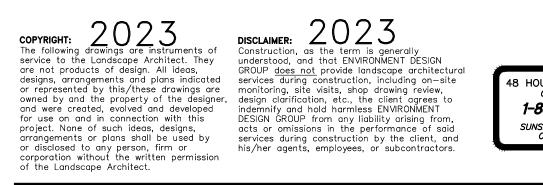




Existing North /ide



Existing Northeast Corner





Existing Northeast Corner

Existing Southeast Corner







Existing Northwest Corner

Existing Southwest Corner

Existing Site Photos

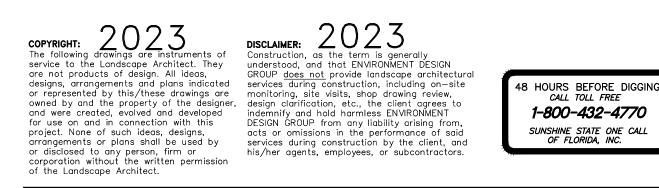
	EAVIROAMEAT PEAGA GROUP 139 North County Road S#20-B Palm Beach, FI 33480 Phone 561.832.4600 Mobile 561.313.4424 Landscape Architecture Landscape Architecture Landscape Management Dustin M. Mizell, MLA RLA #66666784 Dustin @ environmentdesigngroup.com
	ence 1d Dr 53480 - D
	Private Residence 216 Tradewind Dr Palm Beach, FI 3348 L O R
	L JOB NUMBER: # xxxx.00 LA DRAWN BY: Alex Bugrii DATE: 10.12.2023
ier	<u> ∕HEET L4.1</u>
ARC-23-144	



Existing North Buffer



Existing East Buffer





Existing South Buffer



Existing Southwest Buffer





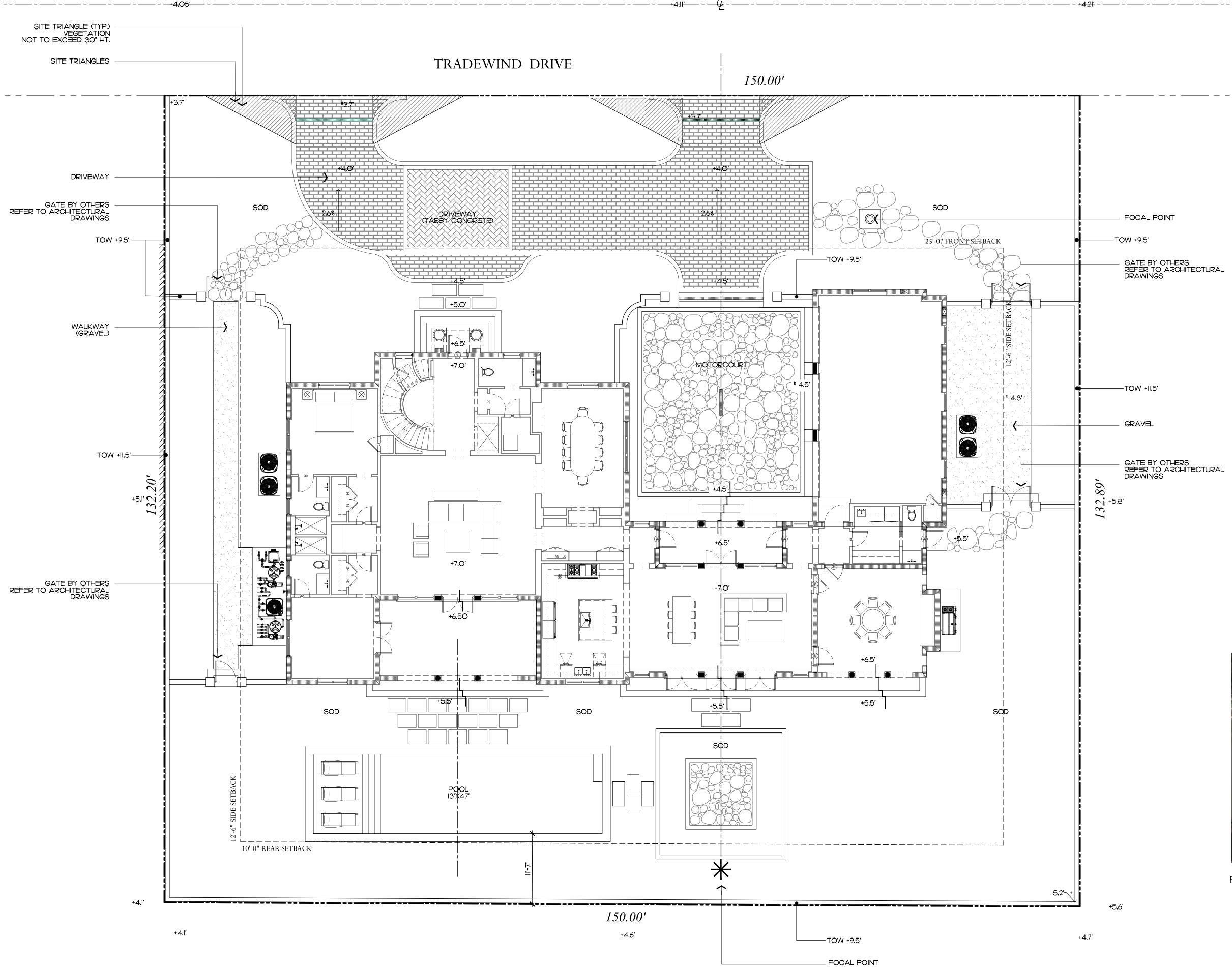
Existing Landscape Buffer Images

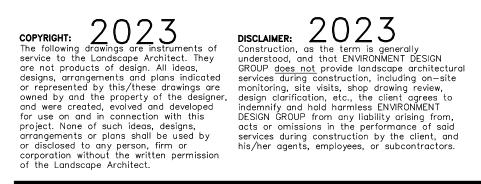
Existing East Buffer

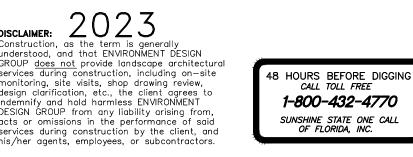


Existing Southeast Buffer

	EAVIROAMEAT PEAGA GROUP 139 North County Road S#20-B Palm Beach, FI 33480 Phone 561.832.4600 Mobile 561.313.4424 Landscape Architecture Land Planning Landscape Management Dustin M. Mizell, MLA RLA #66666784 Dustin@environmentdesigngroup.com		
	sidence Wind Dr FI 33480 - D		
	Private Residence 216 Tradewind Dr Palm Beach, FI 3348C		
	JOB NUMBER: # xxxxx.00 LA DRAWN BY: Alex Dugrii DATE: 10.12.2023		
er ARC-23-144	<u>∫HEET L4.2</u>		







DE/IG/I
 139 North County
 Road
 S#20-B
 Palm
 Beach,
 FI
 33480

 Phone
 561.832.4600
 Mobile
 561.313.4424
Landscape Architecture Land Planning Landscape Management Dustin M. Mizell, MLA RLA #6666784 Dustin@environmentdesigngroup.com

 \triangleleft

 \square

 \odot

2

 \square

 \mathcal{O}

2

alr

 \frown

JOB NUMBER: # xxxxx.00 LA DRAWN BY: Grace Walton

DATE: 10.12.2023

Alex Bugrii

 \square

L

 $\mathbf{\Sigma}$

 \mathcal{O}

der

Resi

ate

 \Box

 \mathcal{O}

 \mathcal{O}

 \mathcal{D}

 \mathcal{D}

 \sim

⁻Hardscape Material

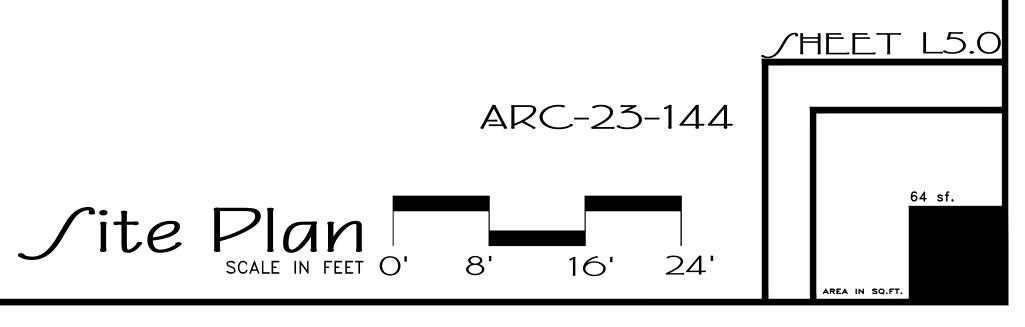


MOTORCOURT BELGIUM BLOCK CONCRETE PAVERS COLOR GREY BY BELGARD



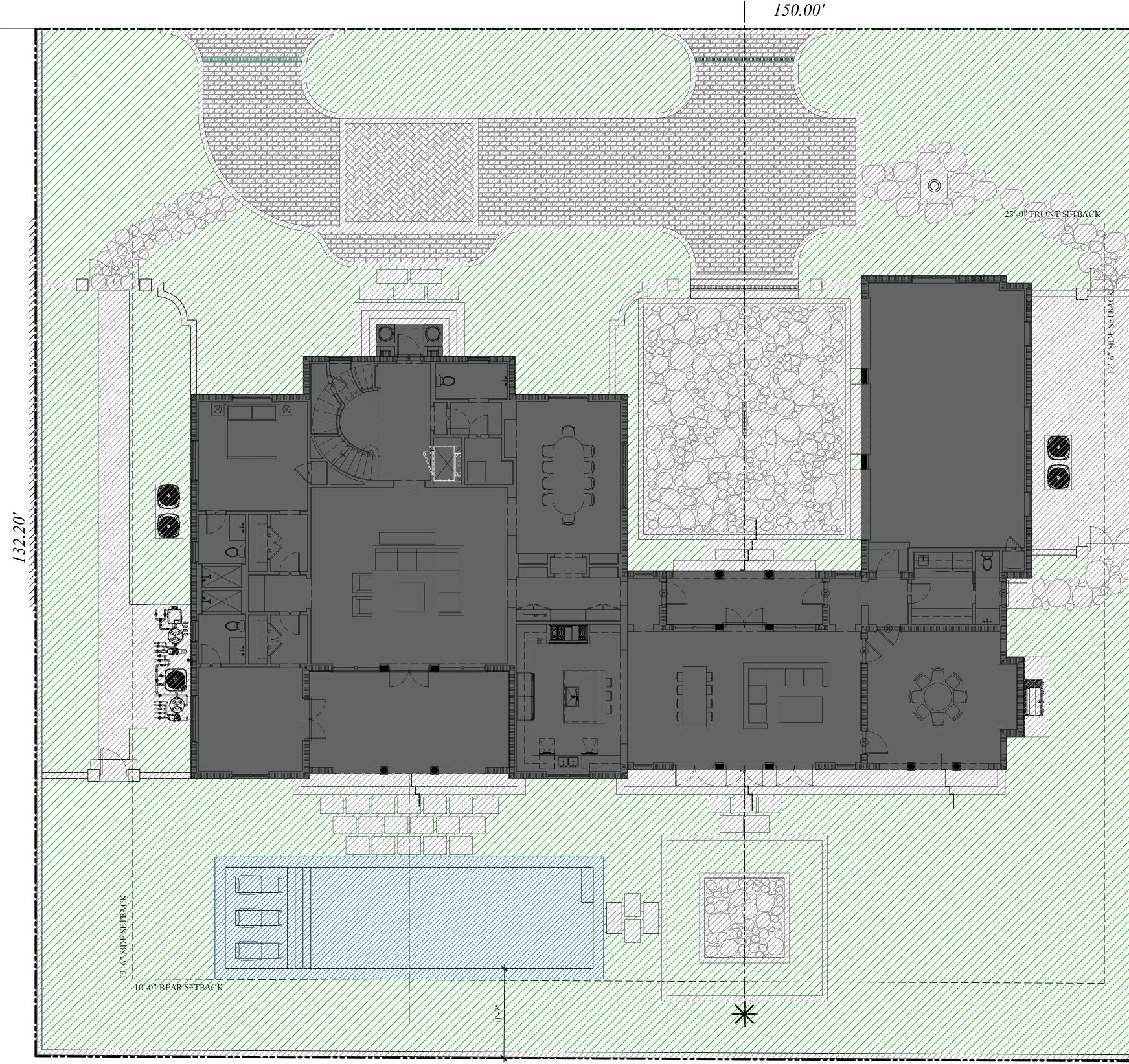


POOL EQUIPMENT ENCLOSURE





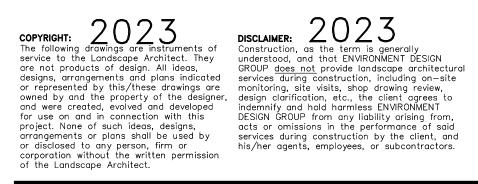
COPYRIGHT: 2023. The following drawings are instruments of service to the Landscape Architect. They are not products of design. All ideas, designs, arrangements and plans indicated or represented by this/these drawings are indicated by and the property of the designer, and were created, evolved and developed for use on and in connection with this project. None of such ideas, designs, arrangements or plans shall be used by or disclosed to any person, firm or corporation without the written permission of the Landscape Architect.



TRADEWIND DRIVE

Legend








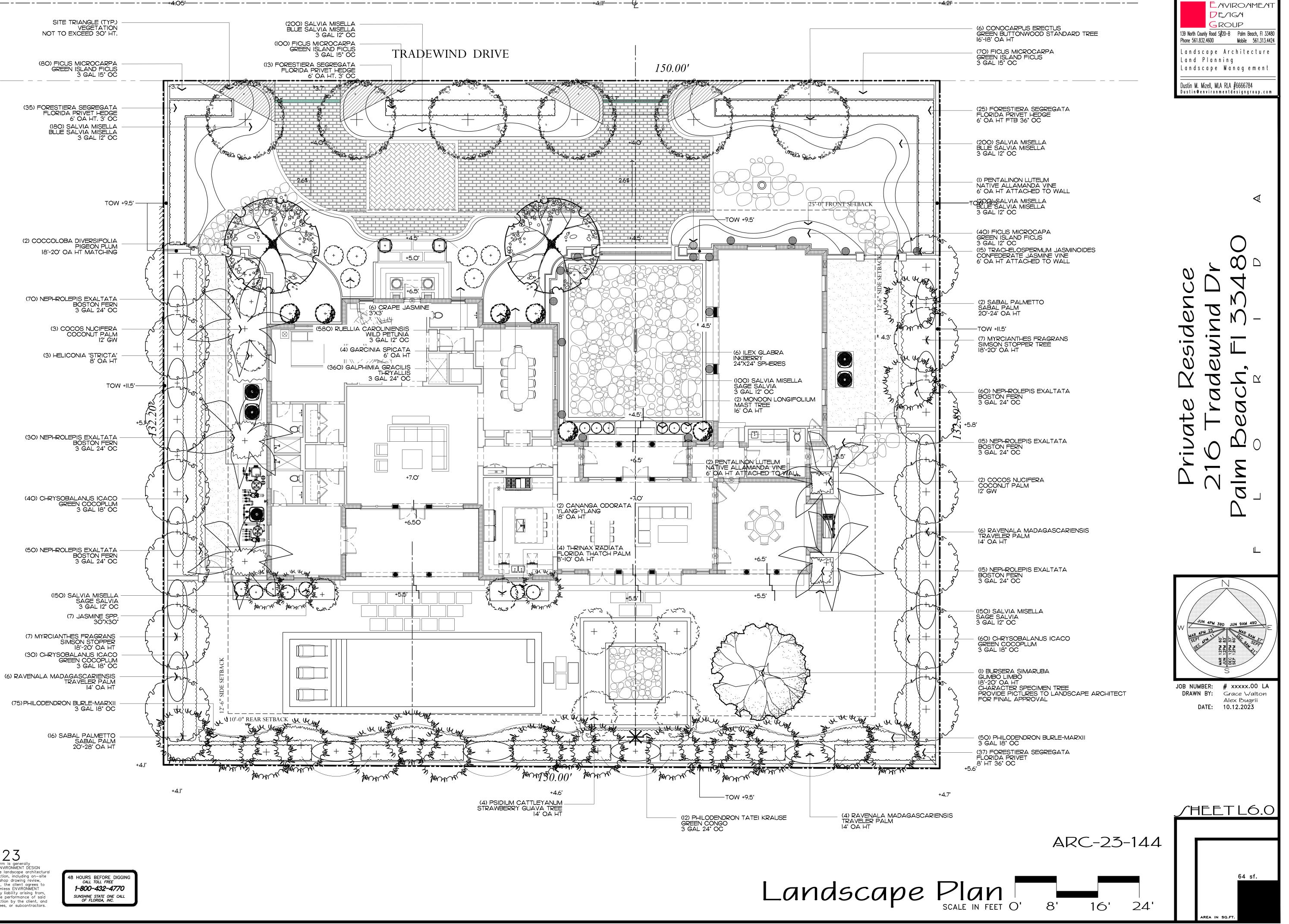


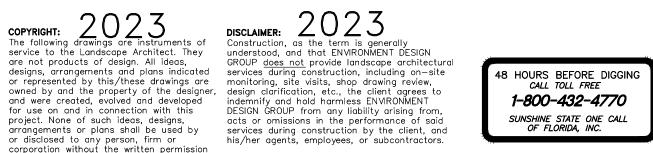
Scale IN FEET O'

∫ite Data				
DESCRIPTION	REQUIRE	D	PR	OPOSED
LOT ZONE			R-B - LOW DE	NSITY RESIDENTIAL
LOT AREA	10,000 S.F. N	1INIMUM	19,8	81 S.F.
OPEN / PERMEABLE SPACE	MINIMUM 45%	8,946 S.F.	45.38%	9,023 S.F.
FRONT YARD LANDSCAPE	MINIMUM 40% OF FRONT YARD	1,500 S.F.	53.73%	2,015 S.F.
PERIMETER LANDSCAPE WITHIN 10' OF PROPERTY LINE	MINIMUM 50% OF REQ'D OPEN SPACE	4,473 S.F.	52.64%	4,710 S.F.

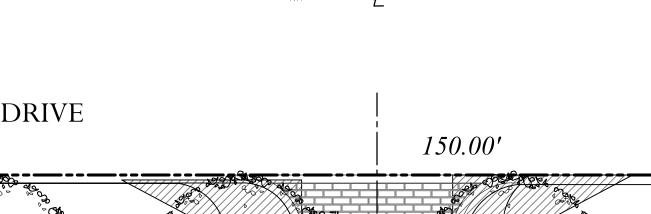
150.00'











2 0-1 $\overline{}$

Trees & Palms / hrubs & Vines							
SYMBOL	PLANT NAME	QTY.	DESCRIPTION	NATIVE	SYMBOL/KEY	PLANT NAME	QTY.
2 + 5 2 + 5 2 + 5	MYRCIANTHES FRAGRANS SIMPSON STOPPER	14	18'-20' OA HT	YES		FICUS MICROCARPA GREEN ISLAND FICUS	290
(+)	COCCOLOBA DIVERSIFOLIA PIGEON PLUM	2	18'-20' OA HT MATCHING	YES	(+)	JASMINE SPP	7
$\left(\begin{array}{c} + \end{array}\right)$	CANANGA ODORATA YLANG YLANG	2	18' OA HT	NO	$\overline{\mathbf{\cdot}}$	TABERNAEMONTANA DIVARICOTA CRAPE JASMINE	6
	BURSERA SIMARUBA	I	18'-20' OA HT	YES		FORESTIERA SEGREGATA FLORIDA PRIVET HEDGE	110
(\cdot)	GUMBO LIMBO CONOCARPUS ERECTUS	6	14'-16' OA HT	YES		RUELLIA CAROLINENSIS WILD PETUNIA	580
	GREEN BUTTONWOOD STANDARD TREE MONOON LONGIFOLIUM MAST TREE	2	16' OA HT	NO		GALPHIMIA GRACILIS THRYALLIS	360
	PSIDIUM CATTLEYANUM STRAWBERY GUAVA TREE	4	14' OA HT	NO		CHRYSOBALANUS ICACO HORIZONTAL COCOPLUM	150
Land in second and	COCOS NUCIFERA COCONUT PALM	5	12' GW	NO		PHILODENDRON TATEI KRAUSE GREEN CONGO	12
V					[NEPHROLEPIS EXALTATA BOSTON FERN	240
ан сан сан сан сан сан сан сан сан сан с	SABAL PALMETTO SABAL PALM	2 16	20'-24' OA HT 20'-28' OA HT	YES		PHILODENDRON BURLE MARX	125
3 3 3 3 3 3 3 3 3 3 3 3 3 3 3 3 3 3 3	THRINAX RADIATA FLORIDA THATCH PALM	4	8'-10' OA HT	YES		NEPHROLEPIS EXALTATA BOSTON FERN	130
+	RAVENALA MADAGASCARIENSIS TRAVELER PALM	16	14' OA HT	NO	+	HELICONIA STRICTA	3
	TOTAL TREES:	31			$\overline{\mathbf{\cdot}}$	ILEX GLABRA	6
	NATIVE SPECIES:	23 (74%)			+	GARCINIA SPICATA	2
	I					PENTALINON LUTEUM NATIVE ALLAMANDA VINE	3
Grou	ndcovers					TRACHELOSPERMUM JASMINOIDES CONFEDERATE JASMINE	15
SYMBOL/KEY	PLANT NAME	SF./QTY.	DESCRIPTION	NATIVE			
	SALVIA MISELLA SAGE SALVIA	SF (1,180)	I GAL 12" OC	YES			
	TOTAL: NATIVE SPECIES:	SF (1,180) SF (100%)				TOTAL: NATIVE SPECIES:	2,039 639 (30.0%)

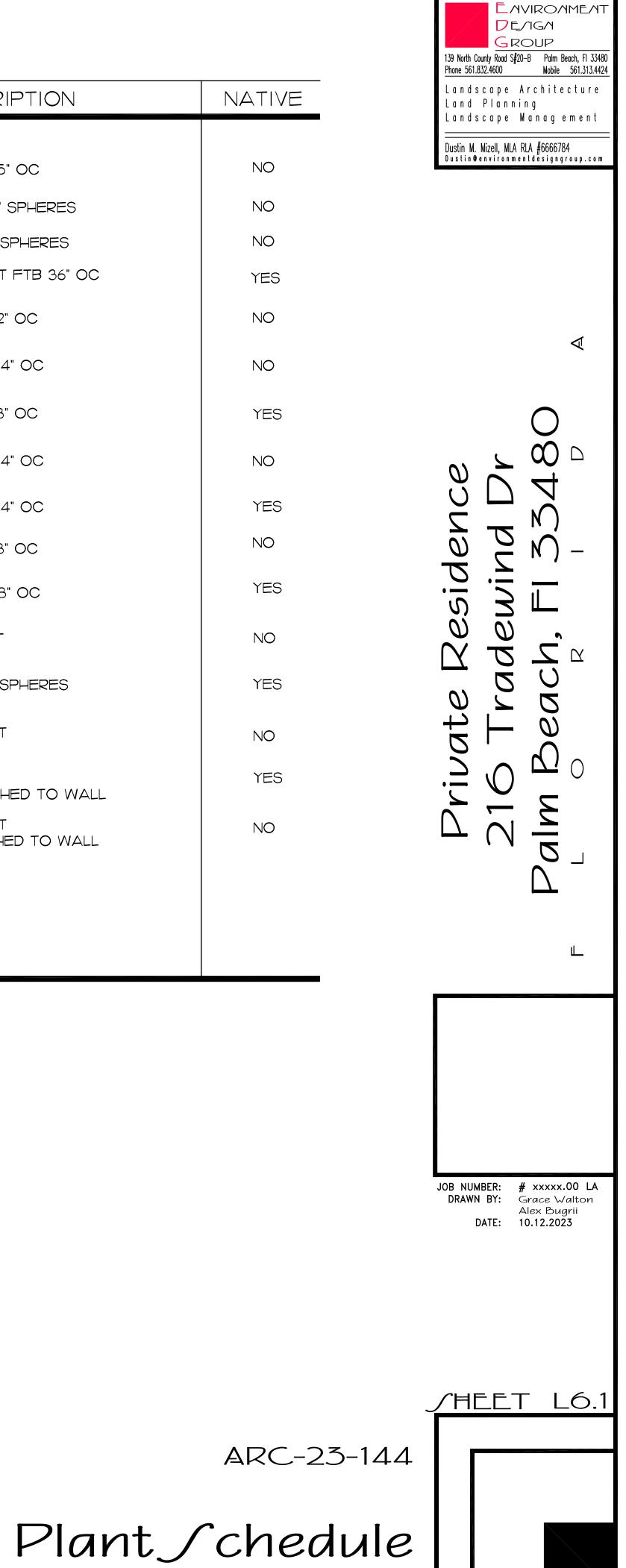
Trees	& Palms				Shruk	os & Vines	
SYMBOL	PLANT NAME	QTY.	DESCRIPTION	NATIVE	SYMBOL/KEY	PLANT NAME	QTY.
y	MYRCIANTHES FRAGRANS SIMPSON STOPPER	14	18'-20' OA HT	YES		FICUS MICROCARPA	290
+	COCCOLOBA DIVERSIFOLIA PIGEON PLUM	2	18'-20' OA HT MATCHING	YES	(\cdot)	GREEN ISLAND FICUS JASMINE SPP	7
+	CANANGA ODORATA YLANG YLANG	2	18' OA HT	NO	$\overbrace{\bullet}$	TABERNAEMONTANA DIVARICOTA CRAPE JASMINE	6
	BURSERA SIMARUBA GUMBO LIMBO	I	18'-20' OA HT	YES		FORESTIERA SEGREGATA FLORIDA PRIVET HEDGE	110
(\cdot)	CONOCARPUS ERECTUS	6	14'-16' OA HT	YES		RUELLIA CAROLINENSIS WILD PETUNIA	580
	GREEN BUTTONWOOD STANDARD TREE MONOON LONGIFOLIUM MAST TREE	2	16' OA HT	NO		GALPHIMIA GRACILIS THRYALLIS	360
	PSIDIUM CATTLEYANUM STRAWBERY GUAVA TREE	4	14' OA HT	NO		CHRYSOBALANUS ICACO HORIZONTAL COCOPLUM	150
in the second se	COCOS NUCIFERA	5	12' GW	NO		PHILODENDRON TATEI KRAUSE GREEN CONGO	12
V						NEPHROLEPIS EXALTATA BOSTON FERN	240
ین در در در بین ۲۰۰۶ - ۲۰۰۶ ۲۰۰۶ - ۲۰۰۶ ۲۰۰۶ - ۲۰۰۶ - ۲۰۰۶ ۲۰۰۶ - ۲۰۰۶ - ۲۰۰۶ ۲۰۰۶ - ۲۰۰۶ - ۲۰۰۶ - ۲۰۰۶ - ۲۰۰۶ - ۲۰۰۶ - ۲۰۰۶ - ۲۰۰۶ - ۲۰۰۶	SABAL PALMETTO SABAL PALM	2 16	20'-24' OA HT 20'-28' OA HT	YES		PHILODENDRON BURLE MARX	125
3 ^{01-01.} 40.40 3 ³ + 8 3 ³ #rar.40	THRINAX RADIATA FLORIDA THATCH PALM	4	8'-10' OA HT	YES		NEPHROLEPIS EXALTATA BOSTON FERN	130
+	RAVENALA MADAGASCARIENSIS TRAVELER PALM	16	14' OA HT	NO	(\cdot)	HELICONIA STRICTA	3
	TOTAL TREES: NATIVE SPECIES:	31 23 (74%)			(\cdot)	ILEX GLABRA	6
					+	GARCINIA SPICATA	2
	T					PENTALINON LUTEUM NATIVE ALLAMANDA VINE	3
Grou	ndcovers					TRACHELOSPERMUM JASMINOIDES CONFEDERATE JASMINE	15
SYMBOL/KEY	PLANT NAME	SF./QTY.	DESCRIPTION	NATIVE			
	SALVIA MISELLA SAGE SALVIA	SF (1,180)	I GAL 12" OC	YES			
	TOTAL: NATIVE SPECIES:	SF (1,180) SF (100%)				TOTAL: NATIVE SPECIES:	2,039 639 (30.0%)

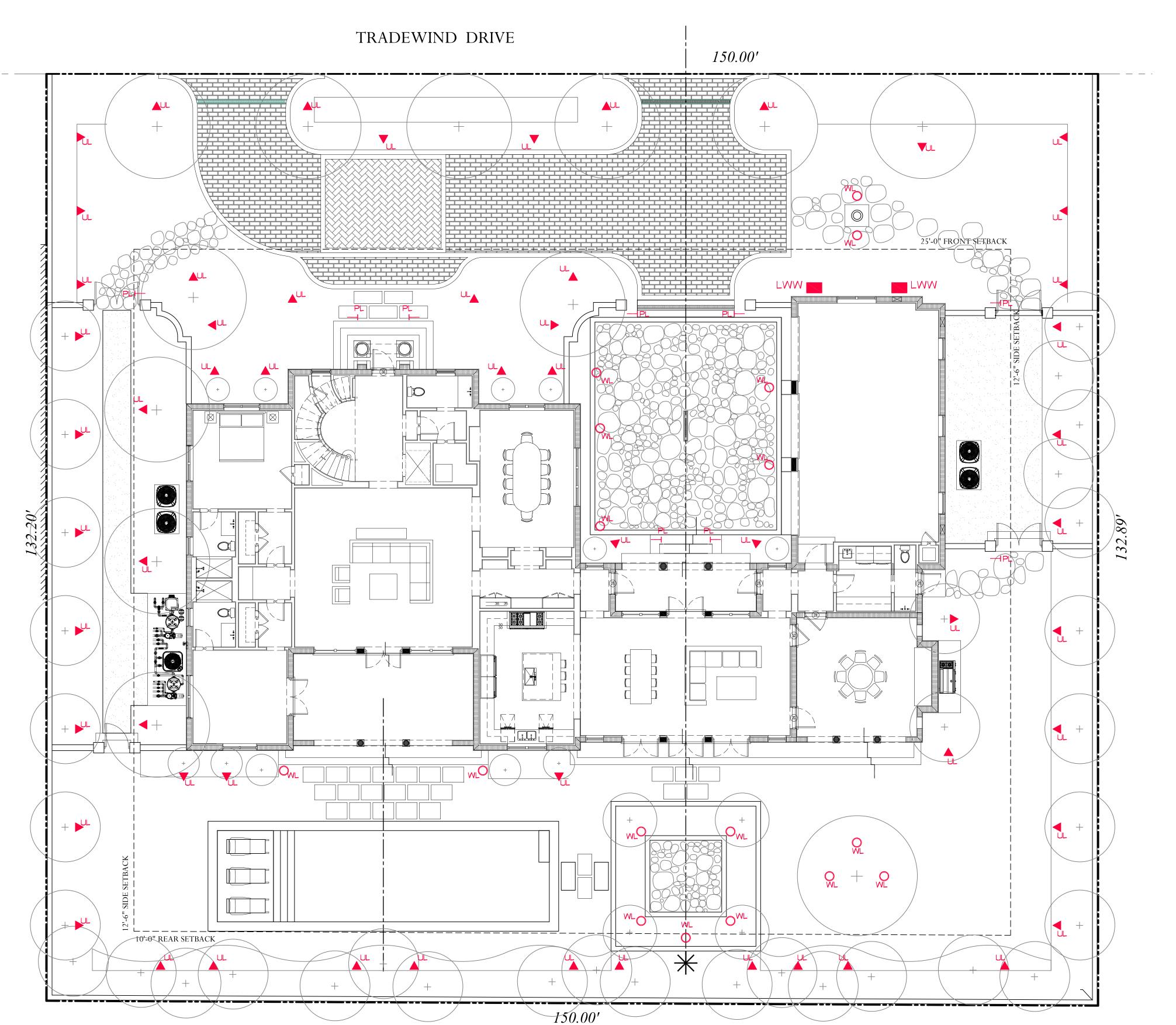
Lawn & Mulch

SYMBOL/KEY	PLANT NAME	QTY.	DESCRIPTION
LAWN	DIAMOND ZOYSIA LAWN	AS NEEDED	SOD PALLETS
PLANTING BED	SHREDDED EUCALYPTUS MULCH	AS NEEDED	MULCH ALL BEDS 3" MIN. DEPTH



DESCRIPTION	NATIVE	
	NO	L (Du Du
3 GAL 15" OC		
30"X30" SPHERES 36"X36" SPHERES	NO	
6' OA HT FTB 36" OC	YES	
3 GAL 12" OC	NO	
3 GAL 24" OC	NO	
3 GAL 18" OC	YES	
3 GAL 24" OC	NO	ſ
3 GAL 24" OC	YES	, , ,
3 GAL 18" OC	NO	Ċ
3 GAL 18" OC	YES	ד ;
8' OA HT	NO) C
24"X24" SPHERES	YES	(
6' OA HT	NO	+)
6' HT. ATTACHED TO WALL	YES	
6' OA HT ATTACHED TO WALL	NO	\square
		JOB D
		ſ
	ARC-23-144	-







Landscape Lighting Plan Scale IN FEET O'

Lighting *S*chedule

SY

(MBOL	DESCRIPTION	QTY.
UL	<u>UPLIGHT</u> - AURORALIGHT - HSL16-R TELLURIDE BRASS - 3 WATTS - LED 2700K	_
) WL	<u>WELL LIGHT</u> - AURORALIGHT - LWL5 LIGHTHAUS BRASS FINISH - 9 WATTS - LED 2700K	-
PL	<u>PATH LIGHT</u> - AURORALIGHT - LPL8 - CORONA BRASS FINISH - 4.5 WATTS - LED 2700K	-
LWW	<u>WALL LIGHT</u> - AURORALIGHT - LWWI - WALLIE BRASS FINISH - 4 WATTS - LED 2700K	-
WL-A	<u>WELL LIGHT</u> - AURORALIGHT - LMWL-R MICRO WELL BRASS FINISH - 3 WATTS - LED 2700K -WIDE OPTIC	-



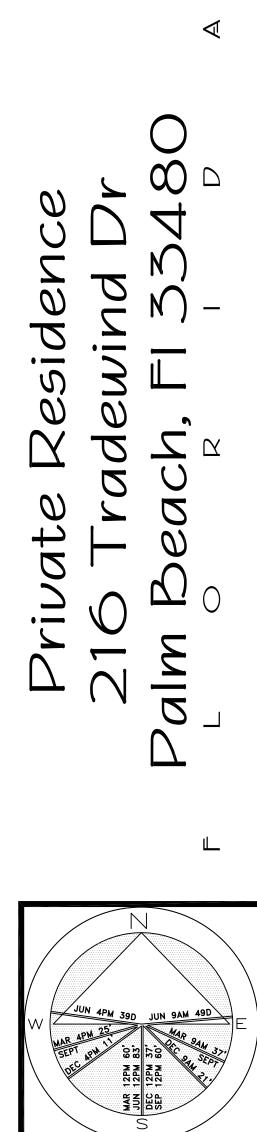


UP LIGHT

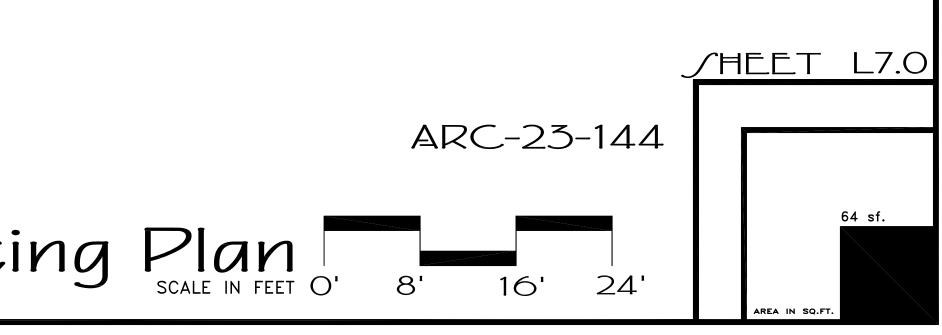




WELL LIGHT



JOB NUMBER: # xxxxx.00 LA DRAWN BY: Grace Walton DATE: 10.12.2023

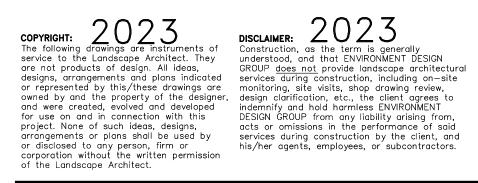




Front / North Elevation



South / Rear Elevation





48 HOURS BEFORE DIGGING *CALL TOLL FREE* **1-800-432-4770** SUNSHINE STATE ONE CALL OF FLORIDA, INC.

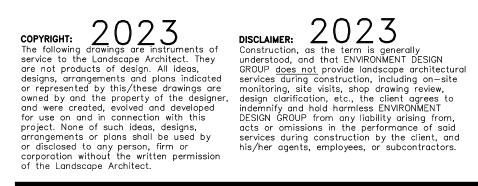




West Elevation



East Elevation





48 HOURS BEFORE DIGGING *CALL TOLL FREE* **1-800-432-4770** SUNSHINE STATE ONE CALL OF FLORIDA, INC.

