SCOPE OF WORK

THE FOLLOWING DRAWINGS ILLUSTRATE THE PROPOSED SCOPE OF WORK FOR **210 VIA DEL MAR** TO BE APPROVED BY PALM BEACH ISLAND:

- REMOVAL OF EXISTING TREES
 INSTALLATION NEW LANDSCAPE PLANTINGS
 INSTALLATION OF NEW IRRIGATION SYSTEM
 INSTALLATION OF NEW HARDSCAPE
 INSTALLATION OF NEW FRONT ENTRY DRIVEWAY
 INSTALLATION OF NEW LANDSCAPE LIGHTING

RECEIVED

By yfigueroa at 11:25 am, Apr 28, 2023

04. 03. 11. 10. 06.	SHEET INDEX			
	LANDS	SCAPE DRAWINGS	DRAWING NOTES	
	LCVR	COVER PAGE		
	L001	GENERAL SITE NOTES		
	L002	EXISTING SITE PHOTOS		
	L003	ILLUSTRATIVE RENDERINGS		
	L004	ILLUSTRATIVE RENDERINGS		
	L005	ILLUSTRATIVE RENDERINGS		
	L006	ELEVATIONS		
	L007	ELEVATIONS		
	L008	CONSTRUCTION STAGING PLAN		
	L100	TREE DISPOSITION NOTES		
	L101	TREE DISPOSITION NOTES		
	L102	TREE DISPOSITION SCHEDULE & IMAGES		
	L103	TREE DISPOSITION PLAN		
	L200	DEMOLITION PLAN & NOTES		
	L300	LANDSCAPE OPEN SPACE DIAGRAM		
	L301	FRONT YARD OPEN SPACE DIAGRAM		
	L302	MATERIALS PLAN		
	L400	GRADING PLAN & NOTES		
	L500	LAYOUT PLAN & NOTES		
	L600	DETAILS		
	L601	DETAILS		
	L700	PLANTING SCHEDULE & NOTES		
	L701	TREE & PALM PLANTING PLAN		
	L702	UNDERSTORY PLANTING PLAN		
	L703	PLANTING DETAILS		
	L900	LIGHTING PLAN, SCHEDULE & NOTES		

LOCATION MAP





landscape architects

1447 cypress drive, 2 jupiter, fl 33469 561.402.9414

www.nielsenlandarch.com

SEAL (S TYLER NIELSEN - LA6667067)



COVER PAGE	E
DATE	ISSUE
06.29.2022	COORDINATION
10.03.2022	FIRST SUBMITTAL
	COA-22-055
10.24.2022	SECOND SUBMITTA
	COA-22-055

11.03.2022 THIRD SUBMITTAL COA-22-055 (ZON-23-025) 04.28.2023 SECOND SUBMITTAL COA-22-055 (ZON-23-025)



SITEWORK GENERAL NOTES

- . THE GENERAL CONTRACTOR SHALL BE RESPONSIBLE FOR COORDINATING ALL WORK BY THE SUBCONTRACTORS.
- 2. CONTRACTOR SHALL VERIFY ALL CONDITIONS AT JOB SITE AND NOTIFY LANDSCAPE ARCHITECT AND GENERAL CONTRACTOR OF DIMENSIONAL ERRORS, OMISSIONS OR DISCREPANCIES BEFORE BEGINNING ANY WORK.
- 3. CONTRACTOR TO OBTAIN ALL NECESSARY PERMITS PRIOR TO CONSTRUCTION. ALL CONTRACTORS MUST COMPLY WITH PERMIT REQUIREMENTS, LOCAL, STATE AND FEDERAL JURISDICTIONS AND GOVERNING BODIES/AGENCIES RULES AND REGULATIONS AND LAND USE APPROVAL CONDITIONS AT ALL TIMES.
- 4. WORK PERFORMED WITHOUT APPROVAL OF LOCAL, STATE AND FEDERAL JURISDICTIONS AND GOVERNING BODIES/AGENCIES AND/OR NOT IN COMPLIANCE WITH SPECIFICATIONS AND/OR DRAWINGS IS SUBJECT TO REMOVAL AT CONTRACTOR'S EXPENSE.
- 5. ALL WORK SHALL CONFORM TO THE APPROPRIATE AGENCIES. CONTRACTOR SHALL VERIFY LOCATION OF ALL EXISTING UTILITIES, LINES AND STRUCTURES PRIOR TO EXCAVATION OR TRENCHING. DAMAGE SHALL BE REPAIRED BY THE CONTRACTOR AT NO COST TO THE OWNER. THE LANDSCAPE ARCHITECT ASSUMES NO RESPONSIBILITY FOR UTILITIES OR STRUCTURES NOT SHOWN ON THE DRAWINGS. CONTRACTOR IS TO VERIFY THE EXACT LOCATION OF UTILITIES PRIOR TO CONSTRUCTION AND NOTIFY THE LANDSCAPE ARCHITECT OF ANY DISCREPANCIES. CONTRACTOR SHALL USE EXTREME CAUTION WHEN WORKING OVER OR NEAR EXISTING GAS AND ELECTRICAL LINES.
- 6. THE CONTRACTOR SHALL BE RESPONSIBLE FOR RESETTING ALL LAND MONUMENTS DISRUPTED BY CONSTRUCTION ACTIVITIES OR NEGLIGENCE ON THE PART OF THE CONTRACTOR. RESETS SHALL BE PERFORMED UNDER THE SUPERVISION OF A REGISTERED LAND SURVEYOR AND MONUMENT RECORDS MUST BE FILED AS REQUIRED BY STATUTE FOR ALL MONUMENTS.
- 7. THE CONTRACTOR SHALL TAKE ALL PRECAUTIONARY MEASURES NECESSARY TO PROTECT EXISTING IMPROVEMENTS FROM DAMAGE AND ALL SUCH IMPROVEMENTS AND STRUCTURES DAMAGED BY THE CONTRACTOR'S OPERATIONS SHALL BE REPAIRED OR RECONSTRUCTED SATISFACTORY TO THE LANDSCAPE ARCHITECT AT THE CONTRACTOR'S EXPENSE.
- 8. ALL BARRICADING AND TEMPORARY TRAFFIC CONTROL DEVICES OR METHODS USED DURING CONSTRUCTION SHALL BE IN ACCORDANCE WITH LOCAL, STATE AND FEDERAL JURISDICTIONS AND GOVERNING BODIES/AGENCIES STANDARDS. PROVIDE ADEQUATE TIME FOR REVIEW AND APPROVAL BY THE ABOVE JURISDICTIONS PRIOR TO COMMENCEMENT.
- 9. THE LANDSCAPE ARCHITECT IS NOT RESPONSIBLE FOR THE CONSTRUCTION MEANS, METHODS, TECHNIQUES, SEQUENCES UTILIZED OR FOR SAFETY PRECAUTIONS OR PROBLEMS IN CONNECTION WITH THE WORK. THE LANDSCAPE ARCHITECT WILL NOT BE RESPONSIBLE FOR THE CONTRACTOR'S FAILURE TO CARRY OUT THE WORK IN ACCORDANCE WITH THE CONTRACT DOCUMENTS. CONTRACT DOCUMENTS INCLUDE THE CONSTRUCTION DOCUMENT DRAWING SET/TECHNICAL SPECIFICATIONS MANUAL/LASIS.
- 10. CONTRACTOR TO VERIFY ALL QUANTITIES. IN CASE OF ANY DISCREPANCIES, GRAPHICALLY SHOWN MATERIAL QUANTITIES SHALL TAKE PRECEDENCE.
- 11. A SYSTEM OF DIAGRAMMATIC SYMBOLS, HATCHES AND NOTATIONS IS USED IN THESE DRAWINGS. REVIEW NOTATIONS CAREFULLY, NOTIFY LANDSCAPE ARCHITECT AND REQUEST CLARIFICATION OF ANY UNCLEAR NOTATION OR DISCREPANCY PRIOR TO COMMENCING WORK.

SITEWORK GENERAL NOTES CONTINUED

- 1. PROVIDE SLEEVES AS REQUIRED FOR DRAINAGE, IRRIGATION AND ELECTRICAL LINES. IRRIGATION AND ELECTRICAL SLEEVES AND SUBSURFACE DRAINAGE SYSTEMS SHALL BE CONSTRUCTED PRIOR TO PAVING AND LANDSCAPE WORK. UTILITY SLEEVES ARE REQUIRED IN ALL PLANT BEDS ISOLATED BY PAVEMENT OR ANY OTHER STRUCTURES.
- 2. SPECIAL CONSIDERATION IS GIVEN TO THE DESIGN AND INTENDED RELATIONSHIP BETWEEN ARCHITECTURE, PLANTING AREAS AND PAVING SYSTEMS. PAVEMENT JOINTING, PAVERS, STONE, FINISHES AND GRADES HAVE BEEN STRICTLY COORDINATED IN THE CONTRACT DOCUMENTS. CONSTRUCTION OF THESE SYSTEMS SHALL BE STRICTLY COORDINATED.
- 3. VEHICLES, EQUIPMENT, AND/OR MATERIALS SHALL NOT BE PARKED OR STORED IN AREAS OF EXISTING VEGETATION, INCLUDING WITHIN THE DRIPLINE OF EXISTING TREES TO REMAIN.
- 4. CONSTRUCTION WASTE-INCLUDING BUT NOT LIMITED TO: PLANT MATERIAL, BUILDING MATERIALS, DEMOLISHED MATERIALS, PACKAGING, LEFTOVER PAINT AND CONCRETE SLURRY-SHOULD BE PROPERLY REUSED, RECYCLED, DISPOSED OF LEGALLY OFF-SITE OR IN DESIGNATED WASH-OUT AREAS DETERMINED BY THE GENERAL CONTRACTOR.
- 5. RECYCLING AND TRASH BINS TO BE PROVIDED ON SITE. SEPARATE BINS FOR CARDBOARD, CO-MINGLED, AND OTHER RECYCLABLE/REUSABLE MATERIALS IDENTIFIED BY THE LOCAL JURISDICTION SHALL BE MAINTAINED. ALL BINS TO BE WILDLIFE-PROOF.
- 6. ON-SITE FUEL STORAGE FOR CONSTRUCTION EQUIPMENT IS DISCOURAGED.
 CONSTRUCTION EQUIPMENT USED ON SITE TO BE CHECKED REGULARLY TO
 ASSURE CONTAMINATION CONCERNS FROM OILS AND GREASES ARE ELIMINATED.
 NO TOXIC MATERIALS SHALL BE STORED ON-SITE.
- 7. GENERAL CONTRACTOR TO KEEP ALL ITEMS IMPLEMENTED BY LANDSCAPE ARCHITECT IN PROPER WORKING ORDER THROUGHOUT THE DURATION OF THE PROJECT.
- 8. THE CONSTRUCTION SITE TO BE INSPECTED ON A MONTHLY BASIS BY LANDSCAPE ARCHITECT AND/OR CIVIL ENGINEER TO ASSURE THAT THE SILT FENCE AND MUD TRACKING PAD ARE PROPERLY IN PLACE AND FUNCTIONING AS DESIGNED.
- 9. GREEN BUILDING PRACTICES SHALL BE EMPLOYED TO THE EXTENT FEASIBLE.
 SUCH PRACTICES INCLUDE: CARPOOLING/VANPOOLING TO JOB SITE, MINIMIZING
 MATERIALS PACKING BEFORE ARRIVAL TO JOB SITE, REDUCING
 MATERIAL/RESOURCE INEFFICIENCIES BY COORDINATING WORK.
- 10. THE PROJECT LIMIT OF CONSTRUCTION AND ALL EXISTING VEGETATION TO REMAIN IS TO BE CLEARLY DEFINED BY STURDY, WEATHERPROOF FENCING AT A MINIMUM OF FOUR (4) FEET HIGH.
- 11. WATERPROOFING OF SUBGRADE AND OTHER ARCHITECTURAL SPACES BELOW AND/OR ADJACENT TO IMPROVEMENTS DESIGNED BY THE LANDSCAPE ARCHITECT IS TO BE ADEQUATELY DESIGNED AND DETAILED BY OTHERS TO PERMANENTLY REPEL ALL WATER SOURCES INCLUDING, BUT NOT LIMITED TO: PRECIPITATION, STORM WATER RUNOFF, GROUND WATER, IRRIGATION, ROOF RUNOFF, GROUND WATER, AND PLUMBING LEAKS.
- 12. STRUCTURAL DESIGN TO SUPPORT IMPROVEMENTS DESIGNED BY THE LANDSCAPE ARCHITECT AND LOCATED ABOVE, BELOW, AND/OR ADJACENT TO SUBGRADE AND OTHER ARCHITECTURAL SPACES IS THE RESPONSIBILITY OF THE STRUCTURAL ENGINEER. THE STRUCTURAL DESIGN SHOULD BE ADEQUATELY DESIGNED TO SUPPORT ALL POSSIBLE LOADS INCLUDING, BUT NOT LIMITED TO: BACKFILL, COMPACTION, PLANTINGS, HARDSCAPES, RETAINING AND FREESTANDING SITE WALLS, AND CONSTRUCTION MATERIALS/EQUIPMENT/ACTIVITY.

SOIL EROSION CONTROL NOTES

- 1. PRIOR TO BEGINNING ANY EARTH CHANGE, THE CONTRACTOR SHALL INSTALL AND MAINTAIN ALL SESC MEASURES AS SHOWN ON THE CONTRACT DOCUMENTS AND AS REQUIRED BY ANY GOVERNING AGENCIES.
- 2. ALL SESC MEASURES TO BE MAINTAINED DAILY.
- 3. THE CONTRACTOR TO CONDUCT ALL EXCAVATION, FILLING, GRADING, AND CLEANUP OPERATIONS IN A MANNER SUCH THAT SEDIMENT, GENERATED BY WIND OR WATER IS NOT DISCHARGED INTO ANY STORM SEWER, DRAINAGE DITCH, RIVER, LAKE, AIR, OR UNDERGROUND UTILITY SYSTEM. STAGE WORK TO MINIMIZE THE AREA OF EXPOSED SOIL, THEREBY REDUCING THE OPPORTUNITY FOR SOIL EROSION.
- 4. WATER FROM TRENCHES AND OTHER EXCAVATION TO BE PUMPED INTO A FILTRATION BAG TO REMOVE SEDIMENTS FROM THE WATER.
- 5. NORTH AMERICAN GREEN SC-150 OR EQUIVALENT EROSION CONTROL FABRIC IS REQUIRED ON ALL DISTURBED SLOPES GREATER THAN 3:1 UNTIL PROJECT AREA IS REVEGETATED PER THE PLANTING PLAN.
- 6. PROVIDE POSITIVE DRAINAGE AWAY FROM ALL STRUCTURES.
- 7. CONTRACTOR TO PROVIDE ONSITE WATERING TO REDUCE FUGITIVE DUST LEAVING THE SITE DURING CONSTRUCTION.
- 8. SOIL EROSION CONTROL MEASURES TO BE PROVIDED FOR ALL EXISTING AND PROPOSED DRAINAGE STRUCTURES WITHIN THE PROJECT LIMITS.
- 9. CONSTRUCTION STAGING AND PHASING SHALL OCCUR, WHERE APPLICABLE, TO MINIMIZE SOIL DISTURBANCE TIME.
- 10. BEST MANAGEMENT PRACTICES (BMPs) SHALL BE ADJUSTED AS NEEDED TO MEET ANY OTHER UNFORESEEN CONDITIONS.
- 11. THE GENERAL CONTRACTOR IS RESPONSIBLE FOR INSTALLING A MUD TRACKING PAD/WASHING PAD AT THE CONSTRUCTION ENTRANCES TO MINIMIZE MUD DETACHMENT FROM TRUCK TIRES. 1-1/2 INCH SCREENED ROCK TO BE PLACED ON MIRAFI 140-N FILTER FABRIC. ADDITIONAL CLEAN GRAVEL TO BE ADDED THROUGHOUT THE DURATION OF CONSTRUCTION AS NEEDED.
- 12. CONTRACTOR SHALL ABIDE BY THE LOCAL, STATE AND FEDERAL JURISDICTIONS AND GOVERNING BODIES/AGENCIES CONSTRUCTION MANAGEMENT PLAN REQUIREMENTS.
- 13. RESEED AS INDICATED IN SEEDING NOTES.





1447 cypress drive, 2 jupiter, fl 33469 561.402.9414

www.nielsenlandarch.com

210 VIA DEL MAR GARDEN

SEAL (S TYLER NIELSEN - LA6667067)



04.28.2023

DAT	E	ISSUE
06.2	9.2022	COORDINATION
10.0	3.2022	FIRST SUBMITTAL
		COA-22-055
10.2	4.2022	SECOND SUBMITTAL
		COA-22-055
11.0	3.2022	THIRD SUBMITTAL COA-22-055 (ZON-23-025)

GENERAL SITE NOTES

04.28.2023 SECOND SUBMITTAL COA-22-055 (ZON-23-025)

03.01.2023 DROP OFF SUBMITTAL

L001

EXISTING SITE REFERENCE





































SEAL (S TYLER NIELSEN - LA6667067)



EXISTING SITE PHOTOS		
DATE	ISSUE	
06.29.2022	COORDINATION	
10.03.2022	FIRST SUBMITTAL	
	COA-22-055	
10.24.2022	SECOND SUBMITTA	
	COA-22-055	
11.03.2022	THIRD SUBMITTAL	
	COA-22-055 (ZON-23	

04.28.2023 SECOND SUBMITTAL COA-22-055 (ZON-23-025)

SEAL (S TYLER NIELSEN - LA6667067)



LLUSTRATIVE RENDERINGS				
DATE	ISSUE			
06.29.2022	COORDINATION			
10.03.2022	FIRST SUBMITTAL			
	COA-22-055			
10.24.2022	SECOND SUBMITT			


COA-22-055

11.03.2022 THIRD SUBMITTAL COA-22-055 (ZON-23-025)

04.28.2023 SECOND SUBMITTAL COA-22-055 (ZON-23-025)








SEAL (S TYLER NIELSEN - LA6667067)



LUSTRATI	VE RENDERINGS
ATE	ISSUE
5.29.2022	COORDINATION
.03.2022	FIRST SUBMITTA
	COA-22-055
24 2022	SECOND SUBMIT

10.24.2022 SECOND SUBMITTAL COA-22-055 11.03.2022 THIRD SUBMITTAL COA-22-055 (ZON-23-025)

04.28.2023 SECOND SUBMITTAL COA-22-055 (ZON-23-025)












ILLUSTRATIVE RENDERINGS DATE

06.29.2022 COORDINATION 10.03.2022 FIRST SUBMITTAL COA-22-055 10.24.2022 SECOND SUBMITTAL COA-22-055

11.03.2022 THIRD SUBMITTAL COA-22-055 (ZON-23-025) 03.01.2023 DROP OFF SUBMITTAL 04.28.2023 SECOND SUBMITTAL COA-22-055 (ZON-23-025)









TOWNSTONE OF THE PROPERTY OF T



1447 cypress drive, 2 jupiter, fl 33469 561.402.9414

www.nielsenlandarch.com

SEAL (S TYLER NIELSEN - LA6667067)



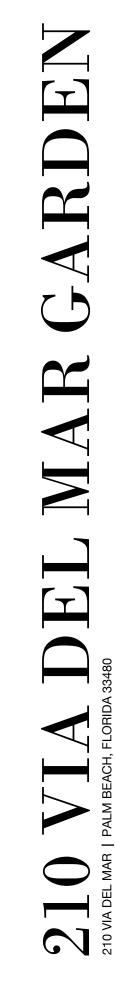
LEVATIONS	•
ATE	ISSUE
6.29.2022	COORDINATION
0.03.2022	FIRST SUBMITTAL
	COA-22-055
0 24 2022	SECOND SHDMIT

10.24.2022 SECOND SUBMITTAL COA-22-055 11.03.2022 THIRD SUBMITTAL COA-22-055 (ZON-23-025)

COA-22-055 (ZON-23-025)
03.01.2023 DROP OFF SUBMITTAL
04.28.2023 SECOND SUBMITTAL
COA-22-055 (ZON-23-025)

L006





1447 cypress drive, 2 jupiter, fl 33469 561.402.9414

www.nielsenlandarch.com



LEVATIONS	•
ATE	ISSUE
6.29.2022	COORDINATION
0.03.2022	FIRST SUBMITTAL
	COA-22-055
0.24.2022	SECOND SUBMITTAL
	COA 22 055

11.03.2022 THIRD SUBMITTAL COA-22-055 (ZON-23-025)

03.01.2023 DROP OFF SUBMITTAL
04.28.2023 SECOND SUBMITTAL
COA-22-055 (ZON-23-025)





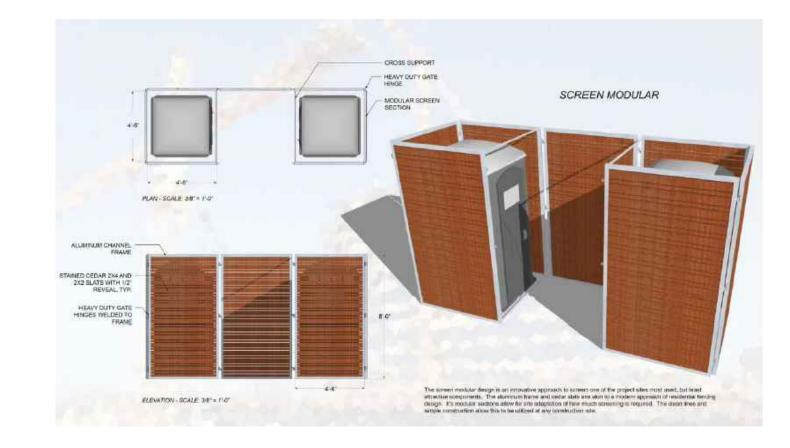
1447 cypress drive, 2 jupiter, fl 33469 561.402.9414

www.nielsenlandarch.com



CONSTRUCTION FENCE

NO SCALE



PORTA-POTTY

NO SCALE



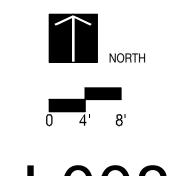
SEAL (S TYLER NIELSEN - LA6667067)

CONSTRUCTION STAGING PLAN DATE

06.29.2022 COORDINATION 10.03.2022 FIRST SUBMITTAL COA-22-055 10.24.2022 SECOND SUBMITTAL

COA-22-055 11.03.2022 THIRD SUBMITTAL COA-22-055 (ZON-23-025)

03.01.2023 DROP OFF SUBMITTAL 04.28.2023 SECOND SUBMITTAL COA-22-055 (ZON-23-025)





CONTROL OF DAMAGE TO LAWNS, CURBS, RIGHTS OF WAY OR ANY FOLIAGE BY CONTRACTORS, WORKERS, AND EQUIPMENT. REPAIRS NEED TO BE COMPLETED IMMEDIATELY.

CONTRACTOR QUALIFICATIONS

- 1. CONTRACTOR MUST BE A LICENSED LANDSCAPE CONTRACTOR.
- 2. CONTRACTOR MUST HAVE A MINIMUM OF 10 YEARS OF PROVEN EXPERIENCE RELOCATING LARGE SPECIMEN TREES AND PALMS IN SOUTH FLORIDA.
- 3. CONTRACTOR MUST HAVE PROVEN EXPERIENCE RELOCATING TREES AND PALMS OF THE SAME SPECIES AND SIZE AS THOSE TO BE RELOCATED FOR THE CURRENT PROJECT.
- 4. CONTRACTOR MUST HAVE A CERTIFIED ARBORIST ON STAFF

CONTRACTOR REQUIREMENTS

- 1. CONTRACTOR MUST VISIT THE JOBSITE AND INSPECT ALL TREES AND PALMS TO BE RELOCATED AS WELL AS EXISTING SITE CONDITIONS AND RESTRICTIONS PRIOR TO PREPARING BID.
- 2. CONTRACTOR MUST VERIFY AND ENSURE THAT ALL TREES AND PALMS IDENTIFIED ON THE PLANS AND THOSE TAGGED ON THE JOBSITE CORRESPOND AS TO NUMBER AND DESCRIPTION. ANY DISCREPANCIES MUST BE BROUGHT TO THE ATTENTION OF THE LANDSCAPE ARCHITECT IMMEDIATELY, PRIOR TO PREPARING BID.
- 3. CONTRACTOR MUST CONDUCT ALL WORK ASSOCIATED WITH RELOCATION AND MAINTENANCE OF TREES AND PALMS TO BE RELOCATED. NO WORK IS TO BE SUBCONTRACTED WITHOUT PRIOR WRITTEN CONSENT OF THE OWNER AND/OR LANDSCAPE ARCHITECT.
- 4. CONTRACTOR MUST DESIGNATE A COMPETENT, ENGLISH-SPEAKING SUPERVISOR OR FOREMAN OVERSEE AND DIRECT ALL RELOCATION AND MAINTENANCE ACTIVITIES AS OUTLINED IN THESE SPECIFICATIONS.
- 5. CONTRACTOR MUST SCHEDULE ROOT PRUNING TO PROVIDE THE MAXIMUM POSSIBLE TIME FOR NEW ROOT GROWTH. EVEN TREES AND PALMS THAT TYPICALLY DO NOT REQUIRE LONG (OR ANY) ROOT PRUNING WILL BENEFIT FROM MORE ROOT PRUNING TIME; THEREFORE, ALL TREES AND PALMS TO BE RELOCATED MUST BE ROOT PRUNED. CONTRACTOR MUST PROVIDE A ROOT PRUNE SCHEDULE FOR EACH TREE OR PALM TO BE RELOCATED AS AN ATTACHMENT TO THE BID.
- 6. CONTRACTOR MUST CALL SUNSHINE 811 TO HAVE ALL UNDERGROUND UTILITIES LOCATED UNDER OR IN THE VICINITY OF THE CURRENT OF FUTURE LOCATIONS OF ALL TREES AND PALMS TO BE RELOCATED PRIOR TO WORK COMMENCING.
- 7. CONTRACTOR MUST VERIFY WITH THE GENERAL CONTRACTOR THE ABSENCE OF ANY UNDERGROUND CONSTRUCTION OR OBSTRUCTIONS (E.G., BULKHEADS, SEPTIC SYSTEMS, ETC.) IN THE CURRENT AND FUTURE LOCATIONS OF ALL TREES AND PALMS TO BE RELOCATED.
- CONTRACTOR MUST ALERT THE LANDSCAPE ARCHITECT OF ANY TREES OR PALMS THAT WILL NOT SUCCESSFULLY RELOCATE DUE TO POOR HEALTH PRIOR TO BEGINNING ROOT PRUNING.
- 9. CONTRACTOR MUST FLAG ALL PROPOSED TRANSPLANT LOCATION FOR THE LANDSCAPE ARCHITECT'S APPROVAL A MINIMUM OF 15 DAYS PRIOR TO RELOCATION.
- 10. CONTRACTOR MUST ENSURE THAT ALL TREES AND PALMS TO BE RELOCATED ARE INSTALLED AT THE CORRECT GRADE OR ELEVATION, ACCORDING TO THE GRADING
- 11. CONTRACTOR MUST BE ENSURE THAT ALL ROOT FLARES ARE EXPOSED AFTER RELOCATION.
- 12. CONTRACTOR MUST REMOVE ALL RESIDUAL ROOTS, STUMPS, AND PORTIONS THEREOF AND BACKFILL PITS FROM WHICH RELOCATED TREES AND PALMS WERE REMOVED WITH CLEAN FILL FLUSH WITH THE SURROUNDING GRADE.
- 13. CONTRACTOR MUST BE REPAIR ANY DAMAGE TO OTHER PLANTS, LAWN, HARDSCAPES, OR NEW CONSTRUCTION WITHIN THE RELOCATION AREA AT CONTRACTOR'S EXPENSE. HARDSCAPES INCLUDE BUT ARE NOT LIMITED TO CURBS, WALKS, ROADS, FENCES, SITE FURNISHINGS, ETC.
- 14. CONTRACTOR MUST PHOTOGRAPHICALLY DOCUMENT NEW ROOT GROWTH FOLLOWING EACH ROOT PRUNE AND SUBMIT THIS DOCUMENTATION TO THE LANDSCAPE ARCHITECT. THE PURPOSE OF THIS REQUIREMENT IS TO ENSURE THAT SUFFICIENT ROOT GROWTH HAS OCCURRED PRIOR TO THE SECOND AND SUBSEQUENT ROOT PRUNES AND FOLLOWING THE FINAL ROOT PRUNE PRIOR TO RELOCATION.
- 15. CONTRACTOR MUST INSTALL AND MAINTAIN PROTECTION FENCING AROUND EACH TREE AND PALM TO BE RELOCATED BOTH DURING ROOT PRUNING AND AFTER RELOCATION. PROTECTION FENCING MUST CONSIST OF GALVANIZED WELDED WIRE FABRIC OR PLASTIC MESH ATTACHED TO 4" X 4" POSTS INSERTED AROUND THE PERIMETER OF THE DRIPLINE OF THE TREE OR PALM. PROTECTION FENCING MUST BE PLUMB, TAUT, AND STURDY AT ALL TIMES AND MUST REMAIN IN PLACE THROUGHOUT THE ROOT PRUNING AND WARRANTY PERIODS, OR AS DIRECTED BY THE LANDSCAPE ARCHITECT.
- 16. CONTRACTOR MUST OBTAIN ALL NECESSARY OR REQUIRED PERMITS FOR THE RELOCATION AND TRANSPORTATION OF THE TREES AND PALMS TO BE RELOCATED.
- 17. CONTRACTOR MUST GUARANTEE ALL RELOCATED TREES AND PALMS FOR ONE YEAR FROM THE DATE OF RELOCATION TO THE FINAL LOCATION. GUARANTEE MUST INCLUDE TREE HEALTH AND SETTLING.
- 18. CONTRACTOR MUST PROVIDE ALL MATERIAL NECESSARY TO PERFORM THE WORK COVERED HEREIN, INCLUDING BUT NOT LIMITED TO BACKFILL MATERIAL, PROTECTION FENCING, FLAGGING, ADDITIVES AND SUPPLEMENTS, TEMPORARY IRRIGATION, BURLAP. WIRE. SHRINK WRAP. AND ALL NECESSARY TOOLS AND EQUIPMENT.

TREE ROOT PRUNING SPECIFICATIONS

- 1. ALL TREES AND PALMS TO BE RELOCATED MUST BE WATERED DAILY FOR AT LEAST 2-3 DAYS PRIOR TO ANY ROOTS BEING CUT TO ENSURE THAT THEY ARE FULLY HYDRATED. EACH WATERING MUST THOROUGHLY SATURATE THE ROOTBALL TO ITS FULL DEPTH.
- 2. EACH TREE AND PALMS MUST THEN BE WATERED EVERY OTHER DAY, NOT RELYING ON RAIN, DURING THE ENTIRE ROOT PRUNING PROCESS EITHER BY A TEMPORARY IRRIGATION SYSTEM OR BY HAND, EACH WATERING MUST THOROUGHLY SATURATE THE ROOTBALL TO ITS FULL DEPTH.
- 3. TREE AND PALM RELOCATION ACTIVITIES MUST BE SCHEDULED SO THAT REMOVAL AND REPLANTING TAKE PLACE IN THE SAME 24-HOUR PERIOD. NO TREES OR PALMS MAY BE "STOCKPILED" ONSITE OR OFFSITE FOR ANY PERIOD OF TIME WITHOUT PRIOR WRITTEN APPROVAL OF THE LANDSCAPE ARCHITECT. WHEN ALLOWED, APPROVAL FOR THE METHOD OF "STOCKPILING" MUST BE OBTAINED FROM THE LANDSCAPE ARCHITECT
- 4. ALL DIGGING IN THE ROOT ZONE DURING THE ROOT PRUNE PROCESS MUST BE DONE BY HAND; NO MACHINERY WILL BE ALLOWED. PRUNING OF ROOTS MUST BE DONE BY HAND WITH CLEAN, SHARP TOOLS. DO NOT PAINT CUT ROOTS WITH TREE PAINT OR ANY KIND OF SEALANT.
- 5. MYCORRHIZA (ROOTS® TRANSPLANT OR EQUIVALENT) MUST BE INCORPORATED INTO THE BACKFILL SOIL PRIOR TO BACKFILLING AS PER MANUFACTURER'S RECOMMENDATIONS.
- 6. AFTER EACH ROOT PRUNE, EACH SECTION OF ROOTBALL THAT IS PRUNED MUST BE WRAPPED WITH BLACK PLASTIC AND THE TRENCH BACKFILLED WITH ORIGINAL EXCAVATED SOIL. A TREE RING WITH A MINIMUM HEIGHT OF 6" MUST BE CONSTRUCTED 6-12" OUTSIDE THE OUTERMOST EDGE OF THE ROOTBALL AND AROUND THE ENTIRE PERIMETER OF THE ROOTBALL TO DIRECT IRRIGATION WATER AND ANY ADDED SUPPLEMENTS DOWN INTO THE ROOTBALL DURING ROOT REGENERATION.
- 7. ONCE THE TREE RING IS CONSTRUCTED AFTER EACH ROOT PRUNE, A HIGH-PHOSPHORUS ROOT STIMULANT MUST BE LIBERALLY APPLIED TO THE SURFACE OF THE ROOTBALL AND THOROUGHLY WATERED IN TO ENCOURAGE NEW ROOT GROWTH.
- 8. PRIOR TO ANY ROOTS BEING CUT, ALL MAJOR ROOTS MUST BE IDENTIFIED TO DETERMINE THE ROOTBALL DIAMETER BASED ON THE RELATIVE LOCATION AND SIZE OF THE ROOTS.
- 9. MANY TREE RELOCATION SPECIFICATIONS USE "GENERAL RULES" TO CALCULATE MINIMUM ROOTBALL DIAMETER, SUCH AS MULTIPLYING THE DIAMETER AT BREAST HEIGHT (DBH) OF THE TREE BY A FACTOR OF 10 OR ALLOWING A MINIMUM OF 9"-12" OF ROOTBALL FOR EVERY 1" OF TREE CALIPER. OTHERS LIST UNREALISTIC MINIMUM SIZES FOR THE ROOTBALLS OF VARIOUS TREE CALIPERS OR OTHERS LIST UNREALISTIC MINIMUM SIZES FOR THE ROOTBALLS OF VARIOUS TREE CALIPERS OR HEIGHTS. IN MANY CASES. SUCH APPROACHES RESULT IN ROOTBALLS THAT ARE EITHER TOO LARGE OR TOO SMALL FOR A GIVEN TREE. THE FOLLOWING TABLE LIST MINIMUM ROOTBALL DIAMETERS BASED ON REAL-WORLD EXPERIENCE OF TREE RELOCATION SPECIALISTS IN SOUTH FLORIDA.

OTBAL
(feet)
}
0
15
25
eded
1 2

- WHENEVER POSSIBLE, ROOTBALLS MUST BE CIRCULAR IN SHAPE WITH AN EQUAL DISTANCE FROM THE TRUNK TO THE EDGE OF ROOTBALL ALL AROUND.
- MINIMUM ROOTBALL DEPTH MUST BE 24"-36" FOR ALL TREES TO BE RELOCATED, WITH THE ACTUAL DEPTH TO BE DETERMINED ONLY AFTER A THOROUGH EXAMINATION OF ALL ROOTS DURING THE INITIAL ROOT INSPECTION AND BASED ON THE ABSENCE OF MAJOR ROOTS AT THE BOTTOM OF THE ROOTBALL. ROOTBALLS DEEPER THAN 36" MAY BE REQUIRED FOR LARGE SPECIMEN TREES. DEPENDING ON THE RELATIVE LOCATIONS AND DEPTHS OF THE MAJOR ROOTS AS OBSERVED DURING THE INITIAL ROOT INSPECTION.
- AS A GENERAL RULE, MINIMUM ROOT PRUNE TIME FOR TREES WITH A DBH OF LESS THAN 10" IS 12 WEEKS. THE FIRST ROOT PRUNE MUST BE ON TWO OPPOSING SIDES OF THE ROOTBALL, WITH THE SECOND ROOT PRUNE ON ONE OF THE OTHER TWO SIDES DONE A MINIMUM OF 6 WEEKS LATER, AND A THIRD ROOT PRUNE ON THE LAST SIDE DONE A MINIMUM OF 3 WEEKS AFTER THAT. THE SECOND AND THIRD ROOT PRUNES MAY ONLY BE DONE WHEN HEALTHY NEW ROOT GROWTH FROM EARLIER ROOT PRUNES IS EVIDENT (SEE SECTION 2.14 ABOVE FOR SPECIFICATIONS ON PHOTOGRAPHICALLY DOCUMENTING NEW ROOT GROWTH DURING THE ROOT PRUNE PROCESS). MORE TIME MAY BE NEEDED DURING THE COOLER MONTHS OF THE YEAR
- AS A GENERAL RULE, MINIMUM ROOT PRUNE TIME FOR TREES WITH A DBH OF 10" OR GREATER IS 24 WEEKS, THE FIRST ROOT PRUNE MUST BE ON TWO OPPOSING SIDES OF THE ROOTBALL, WITH THE SECOND ROOT PRUNE ON ONE OF THE OTHER TWO SIDES DONE A MINIMUM OF 12 WEEKS LATER, AND A THIRD ROOT PRUNE ON THE LAST SIDE DONE A MINIMUM OF 6 WEEKS AFTER THAT. THE SECOND AND THIRD ROOT PRUNES MAY ONLY BE DONE WHEN HEALTHY NEW ROOT GROWTH FROM EARLIER ROOT PRUNES IS EVIDENT (SEE SECTION 2.14 ABOVE FOR SPECIFICATIONS ON PHOTOGRAPHICALLY DOCUMENTING NEW ROOT GROWTH DURING THE ROOT PRUNE PROCESS). MORE TIME MAY BE NEEDED DURING THE COOLER MONTHS OF THE YEAR
- CERTAIN HARDWOOD TREES AND GYMNOSPERMS REQUIRE LONGER ROOT PRUNING TIMES. THESE INCLUDE, BUT ARE NOT LIMITED TO, THE FOLLOWING:
 - AVOCADO (PERSEA AMERICANA)
- BLACK OLIVE (BUCIDA BUCERAS)
- BRIDALVEIL (CAESALPINIA GRANADILLO)
- CASSIAS (ALL SPECIES OF CASSIA)
- LIGNUM VITAE (GUA/ACUM SANCTUM & G. OFFICINALE) PODOCARPUS (PODOCARPUS SP.)
- LIVE OAK (QUERCUS VIRGINIANA)
- MAHOGANY (SWIETENIA MAHAGONI) MANGO (MANGIFERA INDICA)

PALM ROOT PRUNING SPECIFICATIONS

THE FOLLOWING TABLE LISTS MINIMUM ROOTBALL DIAMETERS FOR VARIOUS SPECIES OF PALMS BASED ON REAL-WORLD EXPERIENCE OF RELOCATION SPECIALISTS IN SOUTH FLORIDA

> SABAL/CABBAGE PALM QUEEN & FOXTAIL PALMS **ROYAL & COCONUT PALMS** CANARY DATE PALM SLOW-GROWING PALMS

ROOTBALL SPECIFICATIONS 36" diameter 12"from trunk in all directions 18-24" from trunk in all directions 24" from trunk in all directions 24" from trunk in all directions

- 2. PALM ROOTBALL MUST BE A MINIMUM OF 24" DEEP, WHENEVER POSSIBLE, ROOTBALLS MUST BE CIRCULAR IN SHAPE WITH AN EQUAL DISTANCE FROM THE TRUNK TO THE EDGE OF THE ROOTBALL ALL AROUND.
- 3. AS A GENERAL RULE, MINIMUM ROOT PRUNE TIME FOR PALMS IS 6-8 WEEKS. THE FIRST ROOT PRUNE MUST BE ON TWO OPPOSING SIDES OF THE ROOTBALL, WITH THE SECOND ROOT PRUNE ON ONE OF THE OTHER TWO SIDES DONE A MINIMUN OF 3-4 WEEKS LATER, AND A THIRD ROOT PRUNE ON THE LAST SIDE DONE A MINIMUM OF 4.5-6 WEEKS AFTER THAT. THE SECOND AND THIRD ROOT PRUNES MAY ONLY BE DONE WHEN HEALTHY NEW ROOT GROWTH FROM EARLIER ROOT PRUNES IS EVIDENT (SEE SECTION 2.14 ABOVE FOR SPECIFICATIONS ON PHOTOGRAPHICALLY DOCUMENTING NEW ROOT GROWTH DURING THE ROOT PRUNE PROCESS). MORE TIME MAY BE NEEDED DURING THE COOLER MONTHS OF THE YEAR.
- CERTAIN PALMS, IN PARTICULAR THOSE THAT ARE SLOW GROWING, REQUIRE LONGER ROOT PRUNING TIME. THESE INCLUDE, BUT ARE NOT LIMITED TO, THE FOLLOWING.
 - ALL SPECIES OF ARCHONTOPHOENIX
 - ALL SPECIES OF CORYPHA
 - AMERICAN OIL PALMS (ALL SPECIES OF ATTALEA)
 - BISMARCK PALM (BISMARCKIA NOBILIS)
 - CUBAN & CARIBBEAN COPERNICIA
 - CUBAN BELLY PALM (GASTROCOCOS CRISPA)
 - GINGERBREAD/DOUM PALMS (ALL SPECIES OF HYPHAENE) PALMYRA PALMS (ALL SPECIES OF BORASSUS)
 - SATAKE PALM (SATAKENTIA LIUKIUENSIS)
 - SAW PALMETTO (SERENOA REPENS)
 - SILVER PALM (COCCOTHRINAX ARGENTATA)
 - ZOMBIE PALM (ZOMBIA ANTILLARUM)

FOR THESE PALMS, THE MINIMUM ROOT PRUNING TIME IS 4-6 MONTHS OR GREATER. ONLY WHEN SUFFICIENT NEW ROOT GROWTH HAS TAKEN PLACE FOLLOWING AN EARLIER ROOT PRUNE CAN THE NEXT ROOT PRUNE BE DONE, AND ONLY WHEN SUFFICIENT NEW ROOT GROWTH HAS TAKEN PLACE FOLLOWING THE FINAL ROOT PRUNE MAY THE TREE BE RELOCATED (SEE SECTION 2.14 ABOVE FOR SPECIFICATIONS ON PHOTOGRAPHICALLY DOCUMENTING NEW ROOT GROWTH DURING THE ROOT PRUNE PROCESS)

TREE CANOPY PRUNING SPECIFICATIONS

- PRIOR TO RELOCATION, THE CANOPY OF EACH TREE TO BE RELOCATED MUST BE SELECTIVELY PRUNED TO REMOVE CROSSING DEAD, DISEASED, BROKEN, AND LOW HANGING BRANCHES THAT MAY INTERFERE WITH CONSTRUCTION ACTIVITIES, OR THAT MAY INTERFERE OR RESTRICT STRAPPING OR LIFTING THE TREE DURING RELOCATION.
- 2. FOR TREES BEING RELOCATED ONSITE. THE CANOPY MAY BE SELECTIVELY THINNED AND REDUCED BY NO MORE THAN 1/3 OF THE OVERALL CANOPY MASS. AT THE DIRECTION OF THE LANDSCAPE ARCHITECT; HOWEVER, THE BASIC SHAPE, FORM, AND CHARACTER OF THE TREES MUST BE PRESERVED.
- 3. FOR TREES BEING RELOCATED OFFSITE, THE CANOPY MUST BE PRUNED, AT THE DIRECTIONS OF THE LANDSCAPE ARCHITECT, TO FIT ON THE TRAILER FOR TRANSPORT EVERY EFFORT MUST BE MADE TO RETAIN AS MANY BRANCHES AS POSSIBLE. TO THE WIDEST LOAD WIDTH ALLOWABLE BY THE FLORIDA DEPARTMENT OF TRANSPORTATION CONTRACTOR MUST OBTAIN ALL NECESSARY PERMITS AND ESCORTS TO TRANSPORT WIDE LOADS, PER FLORIDA LAW.
- 4. ALL CANOPY PRUNING MUST BE CONDUCTED FOLLOWING ANSI A-300 TREE PRUNING STANDARDS AND BEST MANAGEMENT PRACTICES.
- 5. ALL DEBRIS GENERATED DURING CANOPY PRUNING MUST BE REMOVED OFFSITE AND DISPOSED.

PALM CANOPY PRUNING SPECIFICATIONS

- 1. IT IS WELL KNOW THAT SOME PALMS SURVIVE RELOCATION BETTER WHEN ALL OF THE LEAVES ARE REMOVED (E.G., CABBAGE PALM, SABAL PALMETTO), AND THAT OTHER PALMS BENEFIT FROM HAVING THEIR LEAVES CUT IN HALF DURING RELOCATION (E.G., COCONUT PALM, COCOS NUCIFERA). BOTH OF THESE HORTICULTURAL PRACTICES, WHILE TRUE, ARE ONLY APPLICABLE WHEN PALMS ARE NOT ROOT PRUNED. LEAVES DO NOT NEED TO BE CUT IN HALF OR REMOVED FROM PALMS THAT ARE ADEQUATELY ROOT PRUNED. ON OCCASION WHEN SUFFICIENT ROOT PRUNING TIME IS NOT AVAILABLE, PALMS TO BE RELOCATED MAY HAVE THEIR LEAVES CUT IN HALF OR REMOVED ENTIRELY AT THE DIRECTION OF THE LANDSCAPE ARCHITECT.
- 2. PALMS LEAVES MUST BE TIED UP WITH 2-PLY BIODEGRADABLE TWINE PRIOR TO RELOCATION TO PREVENT MECHANICAL DAMAGE DURING THE RELOCATION PROCESS.
- 3. PALM TRUNKS SHALL ONLY BE 'CLEANED UP' ACCORDING TO THE LANDSCAPE ARCHITECT'S SPECIFICATIONS SPECIFIC TO EACH PALM.



1447 cypress drive, 2 jupiter, fl 33469 561.402.9414

www.nielsenlandarch.com

SEAL (S TYLER NIELSEN - LA6667067)



TREE DISPOSITION NOTES

DATE ISSUE COORDINATION 06.29.2022 FIRST SUBMITTAL 10.03.2022 COA-22-055 SECOND SUBMITTAL 10.24.2022

COA-22-055 11.03.2022 THIRD SUBMITTAL COA-22-055 (ZON-23-025)

DROP OFF SUBMITTAL 04.28.2023 SECOND SUBMITTAL COA-22-055 (ZON-23-025)

TREES PROTECTION NOTES

- 1. CONTRACTOR TO PROTECT ALL EXISTING TREES PRIOR TO THE DEMOLITION OF THE EXISTING STRUCTURE.
- 2. UPON COMPLETION OF OF SITE DEMOLITION, CONTRACTOR TO RELOCATE ALL SPECIFIED TREES AND PALMS FOR RELOCATION. CONTRACTOR TO REINSTALL TREE PROTECTION FENCE AROUND RELOCATED AND EXISTING TREES.
- FENCING AT A MINIMUM FOUR (4) FEET HEIGHT INSTALLED NO CLOSER TO THE TREE TRUNK THAN ITS DRIPLINE. THIS FENCE SHALL BE MAINTAINED IN WORKING ORDER DURING ALL PHASES OF CONSTRUCTION. MAINTAIN TREE PROTECTION ZONES FREE OF WEEDS AND TRASH.
- 4. THE PROJECT LIMIT OF CONSTRUCTION AND ALL EXISTING VEGETATION TO REMAIN IS TO BE CLEARLY DEFINED BY STURDY, WEATHERPROOF FENCING AT A MINIMUM OF FOUR (4) FEET HIGH.
- 5. STURDY TEMPORARY BARRIERS SHALL BE INSTALLED AROUND ALL TREE PROTECTION ZONES. BARRIERS SHALL BE A MINIMUM OF FOUR FEET HIGH, AND SHALL BE CONSTRUCTED OF CONTINUOUS CHAIN LINK FENCE WITH METAL POSTS AT EIGHT-FOOT SPACING, OR OF TWO-BY-FOUR INCH POSTS WITH THREE EQUALLY SPACED TWO-BY-FOUR RAILS. POSTS MAY BE SHIFTED TO AVOID ROOTS.

MAINTENANCE SPECIFICATIONS

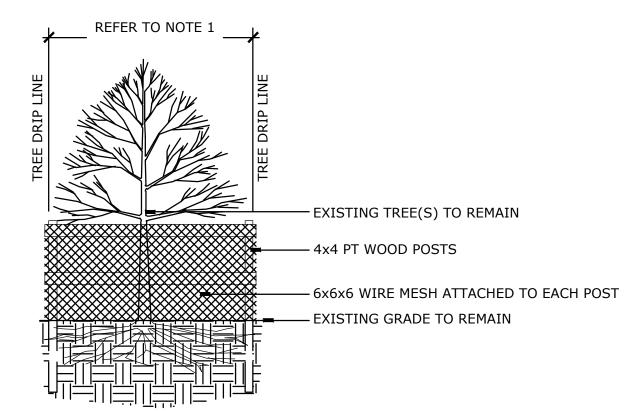
- 1. ALL RELOCATED TREES AND PALMS MUST BE MAINTAINED FOR ONE YEAR FROM THE DATE OF RELOCATION TO THEIR FINAL LOCATIONS.
- 2. CONTRACTOR MUST MAINTAIN ALL RELOCATED TREES AND PALMS FOR ONE FULL YEAR FROM THE DATE OF RELOCATION TO THE FINAL LOCATION.
- 3. WHENEVER POSSIBLE, EACH TREE AND PALM MUST BE WATERED BY A PERMANENT AUTOMATIC IRRIGATION SYSTEM FOLLOWING RELOCATION. EACH WATERING MUST THOROUGHLY SATURATE THE ROOTBALL TO ITS FULL DEPTH; THIS WILL REQUIRE 25-50 GALLONS OF WATER FOR SMALL TREES AND PALMS DEPENDING ON ROOTBALL SIZE, WHILE LARGE TREES WILL REQUIRE A MINIMUM OF 10 GALLONS PER FOOT OF ROOTBALL DIAMETER (I.E., A 10' DIAMETER ROOTBALL WILL REQUIRE A MINIMUM OF 100 GALLONS PER WATERING EVENT).WATERING FREQUENCY MUST BE EVERY DAY FOR THE FIRST TWO WEEKS, EVERY OTHER DAY FOR THE NEXT THREE WEEKS, AND EVERY THIRD DAY FOR THE NEXT 6-8 WEEKS.
- 4. WHEN AN AUTOMATIC IRRIGATION SYSTEM IS NOT POSSIBLE, CONTRACTOR IS RESPONSIBLE FOR HAND WATERING RELOCATED TREES AND PALMS THROUGHOUT THE MAINTENANCE PERIOD AND UNTIL FINAL ACCEPTANCE BY THE LANDSCAPE ARCHITECT AND/OR CLIENT.
- 5. IMMEDIATELY AFTER RELOCATION TO THE FINAL LOCATION. A HIGH-PHOSPHORUS ROOT STIMULANT MUST BE APPLIED TO THE SURFACE OF THE ROOTBALL AT THE RECOMMENDED LABEL RATE AND WATERED IN WITH A DRENCH CONSISTING OF A SYSTEMIC INSECTICIDE AND A CONTACT ROOT ROT FUNGICIDE, FOLLOWING LABEL INSTRUCTIONS, AS INITIAL PREVENTATIVE MAINTENANCE.
- 6. EVERY THREE MONTHS THEREAFTER, A HIGH-PHOSPHORUS ROOT STIMULANT MUST BE APPLIED TO THE SURFACE OF THE ROOTBALL AT THE RECOMMENDED LABEL RATE AND WATERED IN WITH A DRENCH CONSISTING OF A SYSTEMIC INSECTICIDE AND A BROAD-SPECTRUM SYSTEMIC FUNGICIDE, FOLLOWING LABEL INSTRUCTIONS, AS CONTINUING PREVENTATIVE MAINTENANCE.
- 7. IRRIGATION AND BRACING MUST BE CHECKED AND EACH TREE OR PALM THOROUGHLY INSPECTED FOR SIGNS OF STRESS, DISEASE, OR PEST PROBLEMS ON A MONTHLY BASIS.
- 8. IMMEDIATELY AFTER RELOCATION TO THE FINAL LOCATION AND EVERY THREE MONTHS THEREAFTER, A HIGH-QUALITY, SLOW-RELEASE 15-2-15 GRANULAR FERTILIZER MUST BE APPLIED, AT THE RECOMMENDED LABEL RATE, SPREAD EVENLY ACROSS THE SURFACE OF THE ROOTBALL.
- 9. IMMEDIATELY AFTER RELOCATION TO THE FINAL LOCATION AND EVERY THREE MONTHS THEREAFTER A HIGH-QUALITY, SLOW-RELEASE 15-2-15 GRANULAR FERTILIZER MUST BE APPLIED, AT THE RECOMMENDED LABEL RATE, SPREAD EVENLY ACROSS THE SURFACE OF THE ROOTBALL.
- 10. FOLIAR FEED FOUR TIMES PER YEAR.
- 11. STRING MUST BE REMOVED FROM THE TIED UP LEAVES IMMEDIATELY AFTER RELOCATION TO THE FINAL LOCATION IF THE PALM WAS ROOT PRUNED OR WITHIN 30-45 DAYS AFTER RELOCATION ON THE OCCASION THE LANDSCAPE ARCHITECT APPROVED RELOCATION WITHOUT ROOT PRUNING DUE TO TIME CONSTRAINTS.
- 12. IMMEDIATELY AFTER RELOCATION TO THE FINAL LOCATION AND EVERY THREE MONTHS THEREAFTER A HIGH-QUALITY, SLOW-RELEASE 8-4-12 GRANULAR PALM FERTILIZER WITH MINORS MUST BE APPLIED. AT THE RECOMMENDED LABEL RATE, SPREAD EVENLY ACROSS THE SURFACE OF THE ROOTBALL.
- 13. FOLIAR FEED PALMS SIX TIMES PER YEAR.

RELOCATION SPECIFICATIONS

- 1. LANDSCAPE CONTRACTOR TO FLAG ALL PROPOSED PLANT LOCATIONS FOR LANDSCAPE ARCHITECT'S APPROVAL PRIOR TO INSTALLATION. NOTIFY LANDSCAPE ARCHITECT A MINIMUM OF 15 DAYS PRIOR TO REVIEW.
- 2. ALL TREES AND PALMS TO BE RELOCATED MUST BE WATERED DAILY FOR AT LEAST 5 DAYS PRIOR TO ANY RELOCATION TO ENSURE THAT THEY ARE FULLY HYDRATED. EACH WATERING MUST THOROUGHLY SATURATE THE ROOTBALL TO ITS FULL DEPTH.
- 3. ALL ROOTBALLS MUST BE WRAPPED IN BURLAP AND THE TIGHTLY WIRE-WRAPPED (USING REDLINE HORSE WIRE OR EQUIVALENT) TO KEEP THE ENTIRE ROOTBALL INTACT DURING RELOCATION. TREES AND PALMS GROWING IN LIMESTONE MUST BE DUG AND RELOCATED WITH THE ROOT ATTACHED TO A SECTION OF ROCK AS PART OF THE ROOTBALL SUCH THAT THE ROOTS REMAIN INTACT, ROOTBALLS COMING FROM SAND OR SANDY SOIL MAY ALSO NEED TO BE BOXED PRIOR TO RELOCATION, AT THE DISCRETION OF THE LANDSCAPE ARCHITECT.
- 4. TREES AND PALMS BEING RELOCATED OFFSITE MUST HAVE THEIR ENTIRE ROOTBALLS THOROUGHLY AND TIGHTLY WRAPPED WITH PLASTIC SHRINK WRAP ON THE OUTSIDE OF THE WIRE WRAP, AND THE ENTIRE TREE OR PALM (INCLUDING CANOPY, TRUNK, AND ROOTBALL) MUST BE COVERED WITH A BREATHABLE TARP (E.G., SHADE CLOTH) DURING TRANSPORT.
- 5. NEW PLANTING PITS FOR RELOCATED TREES AND PALMS MUST BE PREPARED PRIOR TO LIFTING THE PALM OR TREE FROM ITS CURRENT LOCATION AND MUST BE AT LEAST 3-4 FEET WIDER THAN THE ROOTBALL AND THE SAME DEPTH AS THE ROOTBALL, SUCH THAT THE FINAL ELEVATION OF THE TOP OF THE ROOTBALL IS AT OR SLIGHTLY ABOVE (NO MORE THAN 2" HIGHERO FINAL GRADE.
- 6. TREES AND PALMS TO BE RELOCATED MUST BE LIFTED BY THE ROOTBALL ONLY, USING APPROPRIATELY SIZED (LENGTH AND STRENGTH) LIFTING STRAPS OR CHAINS. DURING LIFTING, THE TREE OR PALM MUST BE BALANCED IN A MORE-OR-LESS UPRIGHT POSITION, WITH THE STRAP THE TRUNK USED ONLY FOR BALANCING AND MANEUVERING THE TREE OR PALM INTO A POSITION. NO CHAINS MAY BE USED AROUND OR AGAINST THE TRUNK AT ANY TIME. AT NO TIME SHALL 100% OF THE WEIGHT OF THE TREE OR PALM BE ON THE STRAP ATTACHED TO THE TRUNK. TRUNKS MUST BE HEAVILY PADDED WITH 30-60 LAYERS (DEPENDING ON SIZE AND WEIGHT) OF BURLAP BENEATH THE BALANCING STRAP.
- 7. TREES AND PALMS MUST BE LIFTED WITH A CRANE OR BACKHOE APPROPRIATELY SIZED FOR THE SIZE AND WEIGHT OF THE TREE OR PALM AND LIFTED OR CARRIED DIRECTLY TO THE FINAL INSTALL LOCATION OR TRANSPORT TRAILER.
- 8. ONCE LIFTING BEINGS, ANY UNCUT ROOTS UNDER OR AROUND THE ROOTBALL THAT MAY YET REMAIN MUST BE IMMEDIATELY SEVERED WITH HAND PRUNING TOOLS TO MINIMIZE TEARING AND ROOT DAMAGE.
- 9. AGRIFORM PLANTING TABLETS (OR APPROVED EQUIVALENT) MUST BE EVENLY DISTRIBUTED AROUND THE PERIMETER OF THE PLANTING PIT AT THE RATE OF 2 TABLETS PER 1" TRUNK CALIPER PRIOR TO BACKFILLING.
- 10. MYCORRHIZA (ROOTS® TRANSPLANT OR EQUIVALENT) MUST BE INCORPORATED INTO THE BACKFILL SOIL PRIOR TO BACKFILLING.
- 11. RELOCATED TREES AND PALMS MUST BE CENTERED IN THE PLANTING PIT, AND THE PIT BACKFILLED USING A 1:1 MIXTURE OF EXISTING SOIL AND 80:20 (DOT SAND:MUCK) SOIL MIX THOROUGHLY BLENDED TOGETHER. DO NOT USE MUDDY SOIL AS BACKFILL.
- 12. SMALL TREES AND PALMS MUST BE FIRMLY BRACED USING A MINIMUM OF FOUR 4"X 4" WOODEN BRACES ATTACHED TO 2" X 4" WOODEN BATTENS HELD IN PLACE WITH TWO STEEL BANDS. LARGER TREES MAY REQUIRE 6"X 6" WOODEN POSTS OR EVEN TELEPHONE POLES TO PROVIDE SUFFICIENT BRACING STRENGTH TO PREVENT TOPPLING DURING WIND EVENTS. A SUFFICIENT NUMBER OF BATTENS MUST BE STRATEGICALLY PLACED AROUND THE TRUNK SUCH THAT THE STEEL BANDS NEVER CONTACT THE TRUNK. NO BURLAP IS TO REMAIN UNDER THE WOODEN BATTENS ON TREES DURING BRACING, BUT SEVERAL LAYERS OF BURLAP SHOULD BE LEFT UNDER THE WOODEN BATTENS WHEN BRACING PALMS. NAILS SHALL NEVER BE DRIVEN DIRECTLY INTO THE TRUNK DURING BRACING. BRACING MUST REMAIN IN PLACE FOR A MINIMUM OF ONE YEAR.
- 13. A TREE RING WITH A MINIMUM HEIGHT OF 6" MUST BE CONSTRUCTED 6-12" OUTSIDE THE OUTERMOST EDGE OF THE ROOTBALL AND AROUND THE ENTIRE PERIMETER OF THE ROOTBALL TO DIRECT IRRIGATION WATER AND ANY SUPPLEMENTS THAT ARE ADDED DOWN INTO THE ROOTBALL DURING ROOT REGENERATION.
- 14. ONCE THE TREE RING IS CONSTRUCTED, A HIGH-PHOSPHORUS ROOT STIMULANT MUST BE LIBERALLY APPLIED TO THE SURFACE AND THOROUGHLY WATERED IN.
- 15. ROOTBALLS MUST BE A THOROUGHLY WATERED IN USING A HOSE AND JOHNSON BAR INSERTED TO THE VERY BOTTOM OF THE ROOTBALL AND SWUNG BACK AND FORTH TO PREVENT FORMATION OF AIR POCKETS. THE JOHNSON BAR TECHNIQUE MUST BE REPEATED AT LEAST ONCE MORE WITHIN 6" OF THE TRUNK. MULCH MUST NOT BE APPLIED OR ALLOWED TO ACCUMULATE DIRECTLY AGAINST THE TRUNK.
- 6. ORGANIC MULCH (MELALEUCA IS PREFERRED) MUST BE APPLIED WITHIN 48 HOURS OF RELOCATION AT A DEPTH OF 3-4" OVER THE ENTIRE TOP OF THE ROOTBALL FROM THE TREE RING TO WITHIN 6" OF THE TRUNK. MULCH MUST NOT BE APPLIED OR ALLOWED TO ACCUMULATE DIRECTLY AGAINST THE TRUNK.
- 17. PITS FROM WHICH THE RELOCATED TREES AND PALMS WERE REMOVED MUST BE CLEANED OFF ALL RESIDUAL ROOTS, STUMPS, AND PORTIONS THEREOF AND BACKFILLED WITH CLEAN FILL FLUSH WITH THE SURROUNDING GRADE.
- 18. RESTORE THE SURFACE WITH MATERIAL TO MATCH ADJACENT AREAS, MATERIAL TO BE APPROVED BY LANDSCAPE ARCHITECT. CONTRACTOR TO PROVIDE A MINIMUM OF ONE YEAR WARRANTY ON SETTLING AND PLANT MATERIAL FROM THE SUBSTANTIAL COMPLETION.
- 19. MULTI-TRUNK TREES AND PALMS MUST BE RELOCATED AS ONE UNIT WITH A SINGLE ROOTBALL.
- 20. PLANTING PITS FOR EDIBLE DATE PALMS (PHOENIX DACTYLIFERA) MUST BE BACKFILLED WITH PURE DOT SILICA SAND.

WARRANTY NOTES

- ALL RELOCATED TREES AND PALMS MUST BE GUARANTEED FOR ONE YEAR FROM THE DATE OF RELOCATION TO THEIR FINAL LOCATIONS.
- 2. IF A TREE OR PALM DIES WITHIN THE 1-YEAR WARRANTY PERIOD, IT MUST BE REMOVED AND REPLACED AT CONTRACTOR'S EXPENSE.
- 3. IF A TREE OR PALM PERFORMS POORLY WITHIN THE 1-YEAR WARRANTY PERIOD, IT MUST BE REMOVED AND REPLACED AT CONTRACTOR'S EXPENSE. THE DECISION TO REPLACE BASED ON POOR HEALTH IS AT THE DISCRETION OF THE LANDSCAPE ARCHITECT.
- 4. IF A TREE OR PALM SETTLES TO AN UNHEALTHY DEPTH WITHIN THE 1-YEAR WARRANTY PERIOD, AS DEEMED BY THE BY THE LANDSCAPE ARCHITECT, IT MUST BE RAISED TO THE CORRECT GRADE AT CONTRACTOR'S EXPENSE.



NOTE:

- 1. DUE TO SITE CONSTRAINTS TREE PROTECTION FENCE MAY BE CONTINUOUS TO PROTECT MULTIPLE TREES. TREE PROTECTION FENCE TO BE INSTALLED AT EDGE OF EXISTING HARDSCAPE. WHERE SPACE ALLOWS TREE PROTECTION FENCE TO ALIGN WITH DRIPLINE OF TREE / PALM.
- MAINTAIN FENCE THROUGHOUT CONSTRUCTION.
 REFER TO LOCAL, STATE AND FEDERAL JURISDICTIONS AND GOVERNING BODIES/AGENCIES FOR ADDITIONAL REQUIREMENTS.

TREE PROTECTION FENCE

Scale: 1/4" = 1'- 0"



1447 cypress drive, 2 jupiter, fl 33469 561.402.9414

www.nielsenlandarch.com

210 VIA DEL MAR GARDEN

SEAL (S TYLER NIELSEN - LA6667067)



04.28.2023

TREE DISPOSITION NOTES

DATE ISSUE

06.29.2022 COORDINATION
10.03.2022 FIRST SUBMITTAL
COA-22-055

10.24.2022 SECOND SUBMITTAL
COA-22-055

11.03.2022 THIRD SUBMITTAL COA-22-055 (ZON-23-025)
03.01.2023 DROP OFF SUBMITTAL
04.28.2023 SECOND SUBMITTAL

03.01.2023 DROP OFF SUBMITTAL
04.28.2023 SECOND SUBMITTAL
COA-22-055 (ZON-23-025)

L101

© COPYRIGHT NIFLSEN LANDSCAPE ARCHITECTS LL

SEAL (S TYLER NIELSEN - LA6667067)



29.2022	COORDINATION
3.2022	FIRST SUBMITTAL
	COA-22-055
24.2022	SECOND SUBMITTA
	COA-22-055
3.2022	THIRD SUBMITTAL



THEE DISPU	SITION SCHEDULE
DATE	ISSUE
06.29.2022	COORDINATION
10.03.2022	FIRST SUBMITTAL
	COA 22 055

TREE DISPOSITION SCHEDULE

#	BOTANICAL NAME	COMMON NAME	DBH.	HT.	SPREAD	ACTION	NOTES
1	BUCIDA BUCERAS	BLACK OLIVE	10"	18'	16'	RELOCATE	PLANT MATERIAL CONFLICTS WITH CONSTRUCTION ENVELOPE
2	BUCIDA BUCERAS	BLACK OLIVE	10"	18'	16'	PRESERVE	CONTRACTOR TO PROTECT AND CARE FOR PLANT MATERIAL
3	COCCOLOBA DIVERSIFOLIA	PIGEON PLUM	6"	18'	8'	PRESERVE	CONTRACTOR TO PROTECT AND CARE FOR PLANT MATERIAL
4	CARYOTA MITIS	FISHTAIL PALM	4"	16'	6'	REMOVE	PLANT MATERIAL DOES NOT CORRESPOND WITH PROPOSED PLANT COMPOSITION
5	CARYOTA MITIS	FISHTAIL PALM	4"	16'	6'	REMOVE	PLANT MATERIAL DOES NOT CORRESPOND WITH PROPOSED PLANT COMPOSITION
6	CARYOTA MITIS	FISHTAIL PALM	4"	16'	6'	REMOVE	PLANT MATERIAL DOES NOT CORRESPOND WITH PROPOSED PLANT COMPOSITION
7	CARYOTA MITIS	FISHTAIL PALM	4"	16'	6'	REMOVE	PLANT MATERIAL DOES NOT CORRESPOND WITH PROPOSED PLANT COMPOSITION
8	CARYOTA MITIS	FISHTAIL PALM	4"	16'	6'	REMOVE	PLANT MATERIAL DOES NOT CORRESPOND WITH PROPOSED PLANT COMPOSITION
9	RAVENALA MADAGASCARIENSIS	TRAVELERS PALM	CLU	22'	20'	REMOVE	PLANT MATERIAL DOES NOT CORRESPOND WITH PROPOSED PLANT COMPOSITION
10	FICUS BENJAMINA	SAME	8"	20'	8'	REMOVE	PLANT MATERIAL DOES NOT CORRESPOND WITH PROPOSED PLANT COMPOSITION
11	FICUS BENJAMINA	SAME	8"	20'	8'	REMOVE	PLANT MATERIAL DOES NOT CORRESPOND WITH PROPOSED PLANT COMPOSITION
12	FICUS BENJAMINA	SAME	8"	20'	8'	REMOVE	PLANT MATERIAL DOES NOT CORRESPOND WITH PROPOSED PLANT COMPOSITION
13	FICUS BENJAMINA	SAME	8"	20'	8'	REMOVE	PLANT MATERIAL DOES NOT CORRESPOND WITH PROPOSED PLANT COMPOSITION
14	FICUS BENJAMINA	SAME	8"	20'	8'	REMOVE	PLANT MATERIAL DOES NOT CORRESPOND WITH PROPOSED PLANT COMPOSITION
15	FICUS BENJAMINA	SAME	8"	20'	8'	REMOVE	PLANT MATERIAL DOES NOT CORRESPOND WITH PROPOSED PLANT COMPOSITION
16	PHOENIX DACTYLIFERA 'MEDJOOL	' MEDJOOL DATE PALM	10"	24'	18'	RELOCATE	PLANT MATERIAL CONFLICTS WITH CONSTRUCTION ENVELOPE
17	PHOENIX DACTYLIFERA 'MEDJOOL	' MEDJOOL DATE PALM	10"	24'	18'	RELOCATE	PLANT MATERIAL CONFLICTS WITH CONSTRUCTION ENVELOPE
18	PHOENIX DACTYLIFERA 'MEDJOOL	' MEDJOOL DATE PALM	10"	24'	18'	RELOCATE	PLANT MATERIAL CONFLICTS WITH CONSTRUCTION ENVELOPE
19	PHOENIX DACTYLIFERA 'MEDJOOL	' MEDJOOL DATE PALM	10"	24'	18'	RELOCATE	PLANT MATERIAL CONFLICTS WITH CONSTRUCTION ENVELOPE
20	PHOENIX DACTYLIFERA 'MEDJOOL	' MEDJOOL DATE PALM	10"	24'	18'	RELOCATE	PLANT MATERIAL CONFLICTS WITH CONSTRUCTION ENVELOPE
21	PHOENIX DACTYLIFERA 'MEDJOOL	' MEDJOOL DATE PALM	10"	24'	18'	RELOCATE	PLANT MATERIAL CONFLICTS WITH CONSTRUCTION ENVELOPE
22	FICUS RUBIGINOSA	RUSTY LEAF FIG	28"	20'	20'	PRESERVE	CONTRACTOR TO PROTECT AND CARE FOR PLANT MATERIAL
23	PHOENIX DACTYLIFERA 'MEDJOOL	' MEDJOOL DATE PALM	10"	24'	14'	PRESERVE	CONTRACTOR TO PROTECT AND CARE FOR PLANT MATERIAL
24	ELAEOCARPUS DECIPIENS	JAPANESE BLUEBERRY	12"	14'	14'	RELOCATE	PLANT MATERIAL CONFLICTS WITH CONSTRUCTION ENVELOPE

REFERENCE IMAGERY
















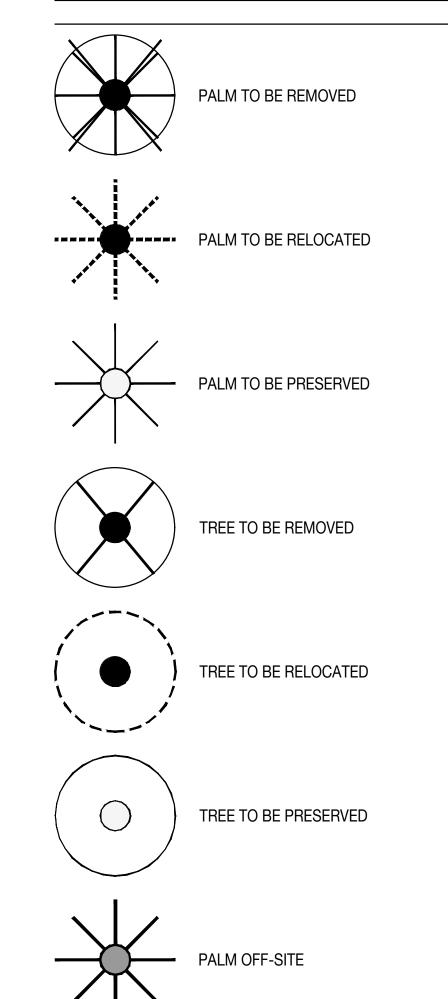












TREE DISPOSITION SCHEDULE

# BOTANICAL NAME COMMON NAME 1 BUCIDA BUCERAS BLACK OLIVE 2 BUCIDA BUCERAS BLACK OLIVE 3 COCCOLOBA DIVERSIFOLIA PIGEON PLUM 4 CARYOTA MITIS FISHTAIL PALM 5 CARYOTA MITIS FISHTAIL PALM 6 CARYOTA MITIS FISHTAIL PALM 7 CARYOTA MITIS FISHTAIL PALM 8 CARYOTA MITIS FISHTAIL PALM 9 RAVENALA MADAGASCARIENSIS TRAVELERS PALM 10 FICUS BENJAMINA SAME 11 FICUS BENJAMINA SAME 12 FICUS BENJAMINA SAME 13 FICUS BENJAMINA SAME 14 FICUS BENJAMINA SAME	ACTION RELOCATE PRESERVE PRESERVE REMOVE
2 BUCIDA BUCERAS 3 COCCOLOBA DIVERSIFOLIA PIGEON PLUM 4 CARYOTA MITIS FISHTAIL PALM 5 CARYOTA MITIS FISHTAIL PALM 6 CARYOTA MITIS FISHTAIL PALM 7 CARYOTA MITIS FISHTAIL PALM 8 CARYOTA MITIS FISHTAIL PALM 9 RAVENALA MADAGASCARIENSIS TRAVELERS PALM 10 FICUS BENJAMINA SAME 11 FICUS BENJAMINA SAME 12 FICUS BENJAMINA SAME 13 FICUS BENJAMINA SAME	PRESERVE PRESERVE REMOVE REMOVE REMOVE REMOVE REMOVE REMOVE REMOVE REMOVE
3 COCCOLOBA DIVERSIFOLIA PIGEON PLUM 4 CARYOTA MITIS FISHTAIL PALM 5 CARYOTA MITIS FISHTAIL PALM 6 CARYOTA MITIS FISHTAIL PALM 7 CARYOTA MITIS FISHTAIL PALM 8 CARYOTA MITIS FISHTAIL PALM 9 RAVENALA MADAGASCARIENSIS TRAVELERS PALM 10 FICUS BENJAMINA SAME 11 FICUS BENJAMINA SAME 12 FICUS BENJAMINA SAME 13 FICUS BENJAMINA SAME	PRESERVE REMOVE REMOVE REMOVE REMOVE REMOVE REMOVE REMOVE
4 CARYOTA MITIS 5 CARYOTA MITIS 6 CARYOTA MITIS 7 CARYOTA MITIS 8 CARYOTA MITIS 9 RAVENALA MADAGASCARIENSIS 10 FICUS BENJAMINA 11 FICUS BENJAMINA 12 FICUS BENJAMINA SAME 13 FICUS BENJAMINA SAME SAME 13 FICUS BENJAMINA SAME	REMOVE REMOVE REMOVE REMOVE REMOVE REMOVE REMOVE
5 CARYOTA MITIS FISHTAIL PALM 6 CARYOTA MITIS FISHTAIL PALM 7 CARYOTA MITIS FISHTAIL PALM 8 CARYOTA MITIS FISHTAIL PALM 9 RAVENALA MADAGASCARIENSIS TRAVELERS PALM 10 FICUS BENJAMINA SAME 11 FICUS BENJAMINA SAME 12 FICUS BENJAMINA SAME 13 FICUS BENJAMINA SAME	REMOVE REMOVE REMOVE REMOVE REMOVE
6 CARYOTA MITIS 7 CARYOTA MITIS 8 CARYOTA MITIS 9 RAVENALA MADAGASCARIENSIS 10 FICUS BENJAMINA 11 FICUS BENJAMINA 12 FICUS BENJAMINA 13 FICUS BENJAMINA SAME 13 FICUS BENJAMINA SAME	REMOVE REMOVE REMOVE REMOVE
7 CARYOTA MITIS FISHTAIL PALM 8 CARYOTA MITIS FISHTAIL PALM 9 RAVENALA MADAGASCARIENSIS TRAVELERS PALM 10 FICUS BENJAMINA SAME 11 FICUS BENJAMINA SAME 12 FICUS BENJAMINA SAME 13 FICUS BENJAMINA SAME	REMOVE REMOVE REMOVE
8 CARYOTA MITIS FISHTAIL PALM 9 RAVENALA MADAGASCARIENSIS TRAVELERS PALM 10 FICUS BENJAMINA SAME 11 FICUS BENJAMINA SAME 12 FICUS BENJAMINA SAME 13 FICUS BENJAMINA SAME	REMOVE REMOVE
9 RAVENALA MADAGASCARIENSIS TRAVELERS PALM 10 FICUS BENJAMINA SAME 11 FICUS BENJAMINA SAME 12 FICUS BENJAMINA SAME 13 FICUS BENJAMINA SAME	REMOVE
10FICUS BENJAMINASAME11FICUS BENJAMINASAME12FICUS BENJAMINASAME13FICUS BENJAMINASAME	
11FICUS BENJAMINASAME12FICUS BENJAMINASAME13FICUS BENJAMINASAME	REMOVE
12 FICUS BENJAMINA SAME 13 FICUS BENJAMINA SAME	I ILIVIOVE
13 FICUS BENJAMINA SAME	REMOVE
	REMOVE
14 FICUS BENJAMINA SAME	REMOVE
	REMOVE
15 FICUS BENJAMINA SAME	REMOVE
16 PHOENIX DACTYLIFERA 'MEDJOOL' MEDJOOL DATE PALM	RELOCATE
17 PHOENIX DACTYLIFERA 'MEDJOOL 'MEDJOOL DATE PALM	RELOCATE
18 PHOENIX DACTYLIFERA 'MEDJOOL MEDJOOL DATE PALM	RELOCATE
19 PHOENIX DACTYLIFERA 'MEDJOOL 'MEDJOOL DATE PALM	RELOCATE
20 PHOENIX DACTYLIFERA 'MEDJOOL 'MEDJOOL DATE PALM	RELOCATE
21 PHOENIX DACTYLIFERA 'MEDJOOL 'MEDJOOL DATE PALM	RELOCATE
22 FICUS RUBIGINOSA RUSTY LEAF FIG	PRESERVE
23 PHOENIX DACTYLIFERA 'MEDJOOL' MEDJOOL DATE PALM	
24 ELAEOCARPUS DECIPIENS JAPANESE BLUEBERRY	PRESERVE

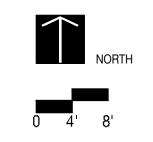
SEAL (S TYLER NIELSEN - LA6667067)

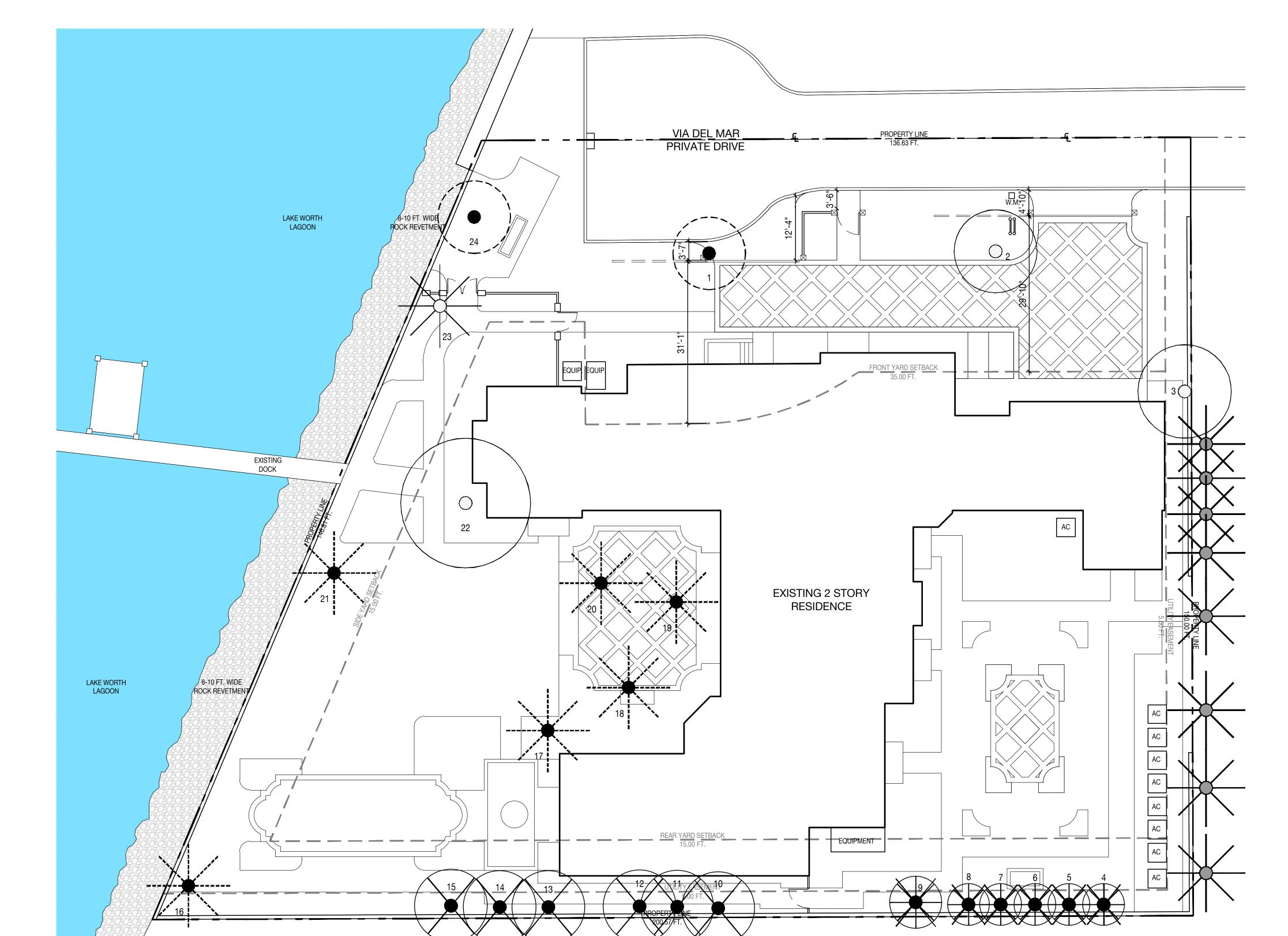


TREE DISPOSITION PLAN			
DATE	ISSUE		
06.29.2022	COORDINATION		
10.03.2022	FIRST SUBMITTAL		
	COA-22-055		
10 24 2022	SECOND SUBMITT		

10.24.2022 SECOND SUBMITTAL COA-22-055 11.03.2022 THIRD SUBMITTAL COA-22-055 (ZON-23-025)

03.01.2023 DROP OFF SUBMITTAL 04.28.2023 SECOND SUBMITTAL COA-22-055 (ZON-23-025)

























210 VIA DEL MAR GARDE 210 VIA DEL MAR GARDE

1447 cypress drive, 2 jupiter, fl 33469 561.402.9414

www.nielsenlandarch.com

SEAL (S TYLER NIELSEN - LA6667067)

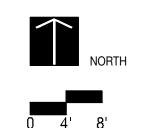


DEMOLITIO	ON PLA
DATE	ISS
•	

06.29.2022 COORDINATION
10.03.2022 FIRST SUBMITTAL
COA-22-055
10.24.2022 SECOND SUBMITTAL

10.24.2022 SECOND SUBMITTAL COA-22-055 11.03.2022 THIRD SUBMITTAL COA-22-055 (ZON-23-025)

03.01.2023 DROP OFF SUBMITTAL
04.28.2023 SECOND SUBMITTAL
COA-22-055 (ZON-23-025)



L200

DEMOLITION NOTES

1. THE CONTRACTOR SHALL TAKE ALL PRECAUTIONARY MEASURES NECESSARY TO PROTECT EXISTING IMPROVEMENTS FROM DAMAGE AND ALL SUCH IMPROVEMENTS AND STRUCTURES DAMAGED BY THE CONTRACTOR'S OPERATIONS SHALL BE REPAIRED OR RECONSTRUCTED SATISFACTORY TO THE LANDSCAPE ARCHITECT AT THE CONTRACTOR'S EXPENSE.

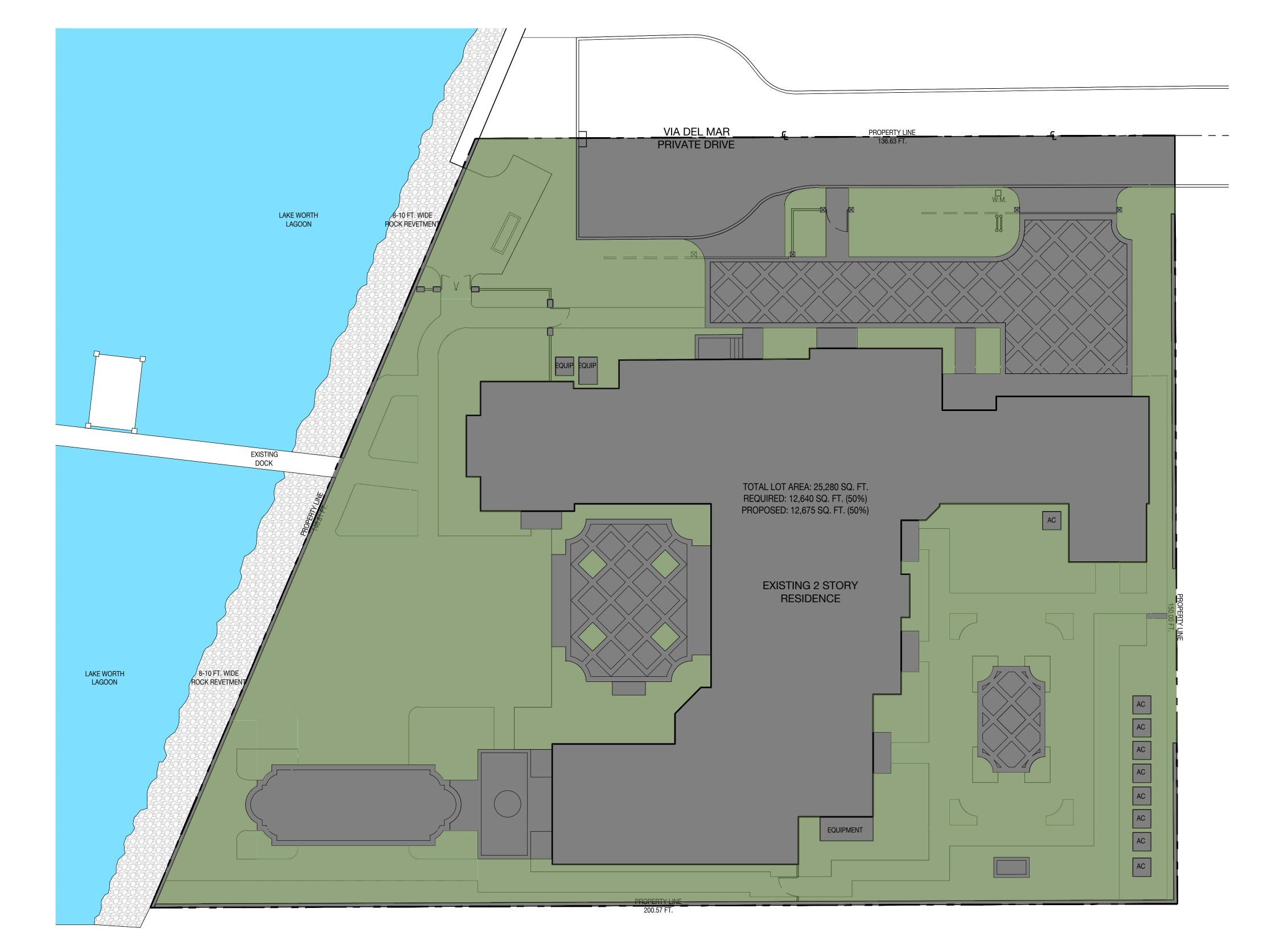
- 2. THE CONTRACTOR IS TO REMOVE ALL FEATURES SPECIFIED FOR DEMOLITION IN A SAFE MANNER.
- 3. THE CONTRACTOR IS TO RECYCLE ALL CONSTRUCTION DEBRIS WHERE APPLICABLE. ALL OTHER DEBRIS TO BE TAKEN FROM THE SITE AND LAWFULLY DUMPED.

DEMOLITION AREAS

- REMOVE EXISTING TABBY CONRETE & BRICK
 PAVER MOTOR COURT & BASE.
- REMOVE EXISTING BRICK & STUCCO COLUMNS
 REMOVE EXISTING BRICK & STUCCO COLUMNS
- 4. REMOVE EXISTING TABBY CONCRETE & BRICK
- PAVER MOTOR COURT & BASE.

 5. REMOVE EXISTING LAWN, CONCRETE & BRICK
- PAVER HARDSCAPE W/ BASE

 6 REMOVE EXISTING TARRY CONCRETE & BRICK
- REMOVE EXISTING TABBY CONCRETE & BRICK PAVER MOTOR COURT & BASE.
- 7. REMOVE EXISTING BRICK & STUCCO COLUMNS
- 8. REMOVE EXISTING LAWN
- REMOVE EXISTING CONCRETE PAVER & BRICK PATIO W/ BASE
- 10. REMOVE EXISTING CORAL STONE PATIO &
- 11. REMOVE EXISTING FLAGSTONE PAD & BASE





MATERIALS LEGEND



Town of Palm Beach

Lot Size (sq ft) 20,000 SQ FT.

Front Yard LOS (Sq Ft and %) 2,307 SQ. FT. (45%)

Native* Trees % 35%

Native* Palms % 35%

Native* Shrubs % 35%

Property Address:

Landscape Open Space (LOS) (Sq Ft and %) 12,640 SQ FT. (50%)

Perimeter LOS (Sq Ft and %) N/A

Native* Vines / Ground Cover % 35%

Planning Zoning and Building 360 S County Rd Palm Beach, FL 33480 www.townofpalmbeach.com

Landscape Legend

*To determine appropriate native vegetation, the <u>Institute for Regional Conservation ("IRC")</u>, Natives for Your Neighborhood guide shall be used.

Required

210 VIA DEL MAR

Proposed

25,280 SQ FT. (EXISTING

12,675 SQ. FT. (50%)

2,995 SQ FT. (58%)

TOT:43 Native:37 (86%)

TOT:8 Native:3 (37.5%)

TOT:340 Native:184(54%)

TOT:1,444 Native:1,431(99%


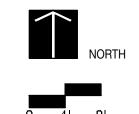
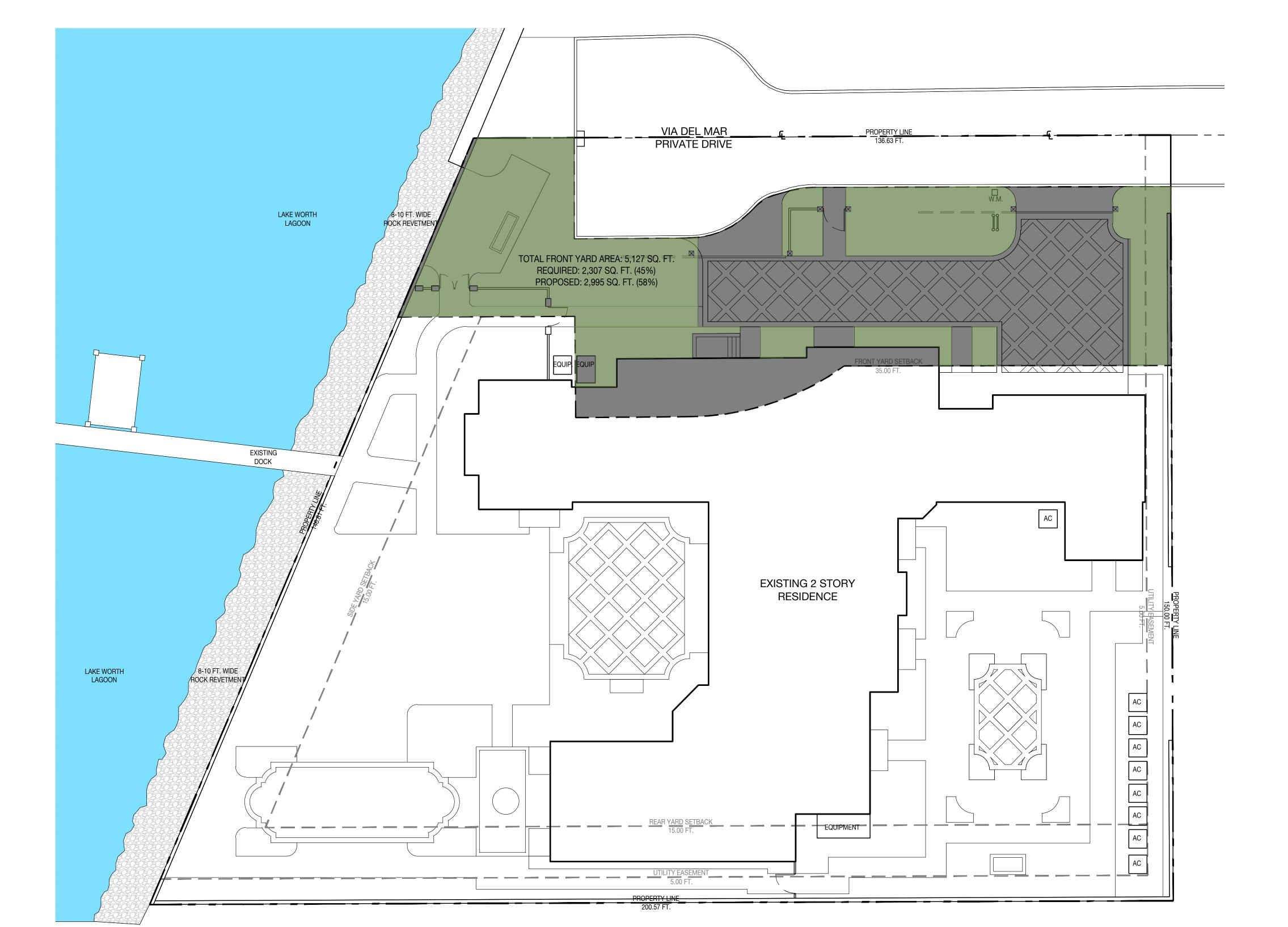




DIAGRAM	
DATE	ISSUE
06.29.2022	COORDINATION
10.03.2022	FIRST SUBMITTAL
	COA-22-055
10.24.2022	SECOND SUBMITTAL
	COA-22-055
11.03.2022	THIRD SUBMITTAL
	COA-22-055 (ZON-23-025)
03.01.2023	DROP OFF SUBMITTAL
04.28.2023	SECOND SUBMITTAL
	COA-22-055 (ZON-23-025)




LANDSCAPE OPEN SPACE





MATERIALS LEGEND



210 VIA DEL MAR GARDE



	V	www.townofpalmbeach.com		
Line #	Landscape Legend			
1	Property Address:	210 VI	A DEL MAR	
4		Required	Proposed	
5	Lot Size (sq ft)	20,000 SQ FT.	25,280 SQ FT. (EXISTING	
6	Landscape Open Space (LOS) (Sq Ft and %)	12,640 SQ FT. (50%)	12,675 SQ. FT. (50%)	
7	Perimeter LOS (Sq Ft and %)	N/A	N/A	
8	Front Yard LOS (Sq Ft and %)	2,307 SQ. FT. (45%)	2,995 SQ FT. (58%)	
9	Native* Trees %	35%	TOT:43 Native:37 (86%)	
10	Native* Palms %	35%	TOT:8 Native:3 (37.5%)	
11	Native* Shrubs %	35%	TOT:340 Native:184(54%)	
12	Native* Vines / Ground Cover %	35%	TOT:1,444 Native:1,431(999	

*To determine appropriate native vegetation, the <u>Institute for Regional Conservation ("IRC"), Natives for Your</u>


<u>Neighborhood</u> guide shall be used.

SEAL (S TYLER NIELSEN - LA6667067)



04.28.2023
FRONT YARD OPEN SPACE
DIAGRAM

DIAGRAM	
DATE	ISSUE
06.29.2022	COORDINATION
10.03.2022	FIRST SUBMITTAL
	COA-22-055
10.24.2022	SECOND SUBMITTAL
	COA-22-055
11.03.2022	THIRD SUBMITTAL
	COA-22-055 (ZON-23-025)
03.01.2023	DROP OFF SUBMITTAL
04.28.2023	SECOND SUBMITTAL
	COA-22-055 (ZON-23-025)



L301



ZOYSIA SOD

CORAL STONE PAVERS


PLANTING AREA TYPICAL

WATER

LAKESHORE BLEND BRICK PAVERS

MATERIALS LEGEND

GRAVEL



CORAL STONE 12X24



Planning Zoning and Building 360 S County Rd Palm Beach, FL 33480 www.townofpalmbeach.com

Line#	Landscape Legend		
1	Property Address:	210 VIA DEL MAR	
4		Required	Proposed
5	Lot Size (sq ft)	20,000 SQ FT.	25,280 SQ FT. (EXISTING)
6 Landscape Open Space (LOS) (Sq Ft and %)		12,640 SQ FT. (50%)	12,675 SQ. FT. (50%)
7	Perimeter LOS (Sq Ft and %)	N/A	N/A
8	Front Yard LOS (Sq Ft and %)	2,307 SQ. FT. (45%)	2,995 SQ FT. (58%)
9	Native* Trees %	35%	TOT:43 Native:37 (86%)
10	Native* Palms %	35%	TOT:8 Native:3 (37.5%)
11	Native* Shrubs %	35%	TOT:340 Native:184(54%)
12	Native* Vines / Ground Cover %	35%	TOT:1,444 Native:1,431(99%)

*To determine appropriate native vegetation, the <u>Institute for Regional Conservation ("IRC"), Natives for Your</u>

<u>Neighborhood</u> guide shall be used.

MATERIALS NOTES

LAKE WORTH

- I. CONTRACTOR TO VERIFY ALL
 QUANTITIES. IN CASE OF ANY
 DISCREPANCIES, GRAPHICALLY
 SHOWN MATERIAL QUANTITIES SHALL
 TAKE PRECEDENCE.
- 2. ALL CONSTRUCTION AND MATERIALS
 NOT SPECIFICALLY ADDRESSED IN THE
 CONTRACT DOCUMENTS OR
 SPECIFICATIONS SHALL BE IN
 ACCORDANCE WITH LOCAL, STATE
 AND FEDERAL JURISDICTIONS AND
 GOVERNING BODIES/AGENCIES
 STANDARDS.
- 3. THE CONTRACTOR SHALL PROVIDE A FULL-SCALE MOCKUP AND RECEIVE APPROVAL FROM THE LANDSCAPE ARCHITECT FOR ALL SYSTEMS BEFORE BEGINNING CONSTRUCTION OF PAVEMENT.
- EXPANSION JOINTS SHALL BE
 PROVIDED WHERE FLATWORK MEETS
 VERTICAL STRUCTURES, SUCH AS
 WALLS, CURBS, STEPS, AND OTHER
 HARDSCAPE ELEMENTS. EXPANSION
 JOINTS SHALL ALSO BE PROVIDED AT
 MATERIAL CHANGES. EXPANSION
 JOINT MATERIALS/METHODS SHALL BE
 SUBMITTED TO THE LANDSCAPE
 ARCHITECT FOR REVIEW AND
 APPROVAL PRIOR TO INSTALLATION.

EXISTING POOL TO REMAIN

PLANTING AREA

8-10 FT. WIDE

ZOYSIA ZEON

(5,665 SQ FT.)

PROPOSED HARDSCAPE TERRACE

BOCK REVETMEN

LAKE WORTH

LAGOON

EXISTING DOCK

8-10 FT. WIDE

- CONTROL JOINTS SHOULD BE SPACED NO GREATER THAN TEN (10) LINEAR FEET MAXIMUM, UNLESS OTHERWISE SPECIFIED. EXPANSION JOINTS SHOULD BE SPACED NO GREATER THAN FORTY (40) LINEAR FEET MAXIMUM, UNLESS OTHERWISE SPECIFIED. CONTRACTOR SHALL ADVISE ON OTHER JOINTS AS NEEDED TO MINIMIZE CRACKING. THIS
- INFORMATION SHALL BE SUBMITTED TO THE LANDSCAPE ARCHITECT FOR REVIEW AND APPROVAL PRIOR TO INSTALLATION.

PROPOSED HARDSCAPE

PROPOSED BBQ

VIA DEL MAR

PRIVATE DRIVE

PROPOSED COLUMNS —

SLIDING VEHICULAR GATE

PLANTING AREA

TYPICAL

PROPOSED KNOX BOX -

PROPOSED -

LOCATION

- CONTROL JOINTS SHALL BE PROVIDED AS SPECIFIED IN THE CONTRACT DOCUMENTS. CONTROL JOINT MATERIALS, METHODS AND RECOMMENDATIONS ON ADDITIONAL CONTROL JOINTS TO MINIMIZE CRACKING SHALL BE SUBMITTED TO THE LANDSCAPE ARCHITECT FOR REVIEW AND APPROVAL.
- 7. ALL STEPS SHALL HAVE TWELVE (12) INCH TREADS AND SIX (6) INCH RISERS, UNLESS OTHERWISE SPECIFIED.
- . HOLD TOP OF WALLS AND FENCES LEVEL, UNLESS OTHERWISE SPECIFIED.

CONTRACTOR SHALL NOT INSTALL WORK LOCATED ON TOP OF ARCHITECTURAL STRUCTURES WITHOUT FIRST REVIEWING ARCHITECTURAL DRAWINGS.

EQUIPMENT

SLIDING VEHICULAR GATE

PLANTING AREA

TYPICAL

PROPÓSED
COURTYARD PATIO
W/TRELLIS FEATURE

PROPOSED WATER FOUNTAIN

FEATURE

PROPOSED AUTO COURTYARD

W/CORAL STONE BORDER &

EXISTING 2 STORY RESIDENCE

10. SAMPLES OF SPECIFIED MATERIALS SHALL BE SUBMITTED TO THE LANDSCAPE ARCHITECT FOR REVIEW AND APPROVAL PRIOR TO ORDERING FOR JOB.

SEAL (S TYLER NIELSEN - LA6667067) VANDSCAP TYLER NEW TYLER OF STATE OF

250P2 A

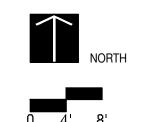
04.20.2023		
MATERIALS PLAN		
DATE	ISSUE	
06.29.2022	COORDINATION	
10.03.2022	FIRST SUBMITTAL	
	COA-22-055	
10.24.2022	SECOND SUBMITTAL	
	COA-22-055	
11.03.2022	THIRD SUBMITTAL	
	COA-22-055 (ZON-23-025	

03.01.2023 DROP OFF SUBMITTAL

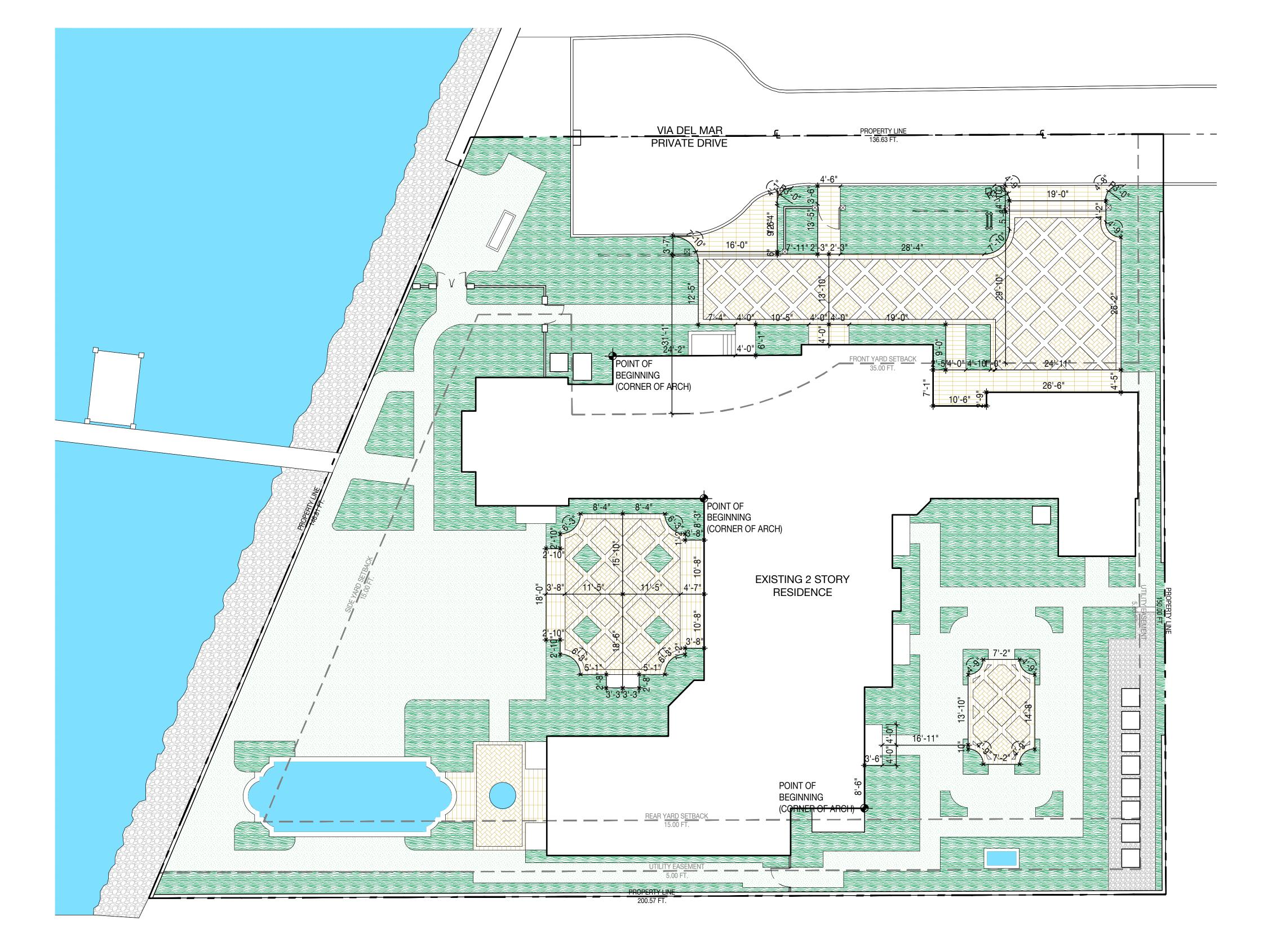
SECOND SUBMITTAL

COA-22-055 (ZON-23-025)

04.28.2023



L302





SEAL (S TYLER NIELSEN - LA6667067)



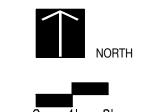
LAYOUT NOTES

- 1. LAYOUT AND VERIFY DIMENSIONS PRIOR TO CONSTRUCTION. NOTIFY LANDSCAPE ARCHITECT OF ANY DISCREPANCIES. LANDSCAPE ARCHITECT TO REVIEW AND APPROVE ALL LAYOUTS CONTAINED IN THE CONSTRUCTION DOCUMENTS PRIOR TO CONSTRUCTION.
- 2. WRITTEN DIMENSIONS SHALL TAKE PRECEDENCE OVER SCALED DIMENSIONS. DO NOT SCALE DIMENSIONS FROM REDUCED DRAWINGS.
- 3. DIMENSIONS REFERRED TO AS "EQUAL" INDICATE SPACING WHICH IS EQUIDISTANT MEASURED TO THE CENTERLINES.
- 4. MEASUREMENTS ARE TO THE FINISHED FACE OF BUILDINGS, WALLS, OR OTHER FIXED SITE IMPROVEMENTS. DIMENSIONS TO CENTERLINES ARE IDENTIFIED AS SUCH.
- 5. INSTALL INTERSECTING ELEMENTS AT 90-DEGREE ANGLES, UNLESS OTHERWISE INDICATED. MAINTAIN HORIZONTAL ALIGNMENT OF ADJACENT ELEMENTS AS INDICATED IN CONTRACT DOCUMENTS.
- SPECIAL CONSIDERATION IS GIVEN TO THE DESIGN AND INTENDED RELATIONSHIP BETWEEN ARCHITECTURE, PLANTING AREAS AND PAVING SYSTEMS. PAVEMENT JOINTING, PAVERS, STONE, FINISHES AND GRADES HAVE BEEN STRICTLY COORDINATED IN THE CONTRACT DOCUMENTS. CONSTRUCTION OF THESE SYSTEMS SHALL BE STRICTLY COORDINATED.

LAYOUT PLAN	
DATE	ISSUE
06.29.2022	COORDINATION
10.03.2022	FIRST SUBMITTA
	COA-22-055

10.24.2022 SECOND SUBMITTAL COA-22-055 11.03.2022 THIRD SUBMITTAL COA-22-055 (ZON-23-025)

DROP OFF SUBMITTAL 04.28.2023 SECOND SUBMITTAL COA-22-055 (ZON-23-025)



SEAL (S TYLER NIELSEN - LA6667067)



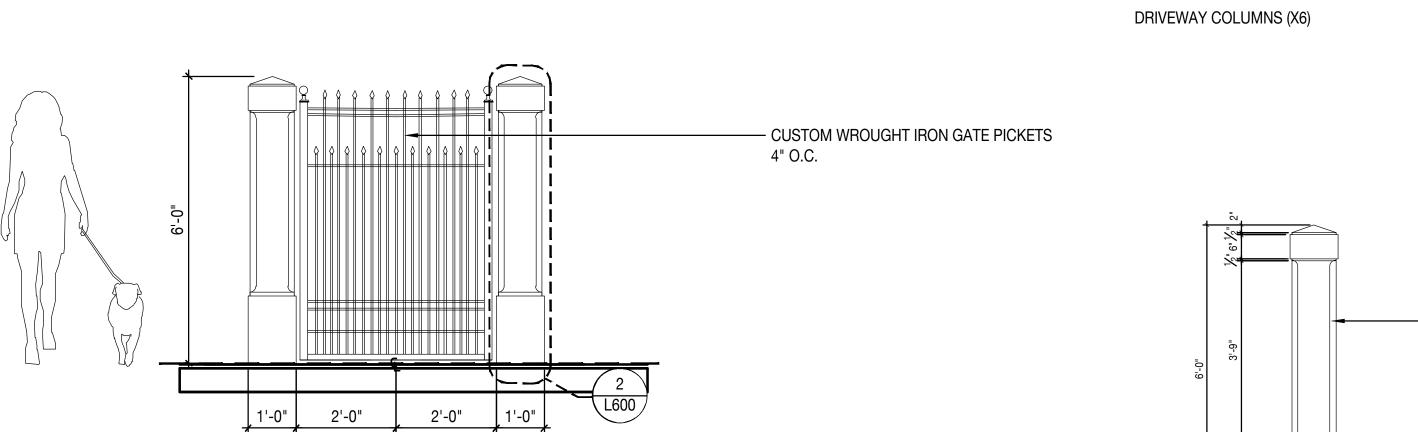
CONSTRU	JCTION DETAILS
DATE	ISSUE

DAIL	1330L
06.29.2022	COORDINATION
10.03.2022	FIRST SUBMITTA COA-22-055
10.24.2022	SECOND SUBMIT COA-22-055

11.03.2022 THIRD SUBMITTAL COA-22-055 (ZON-23-025) 03.01.2023 DROP OFF SUBMITTAL

04.28.2023 SECOND SUBMITTAL COA-22-055 (ZON-23-025)

SCALE AS NOTED:



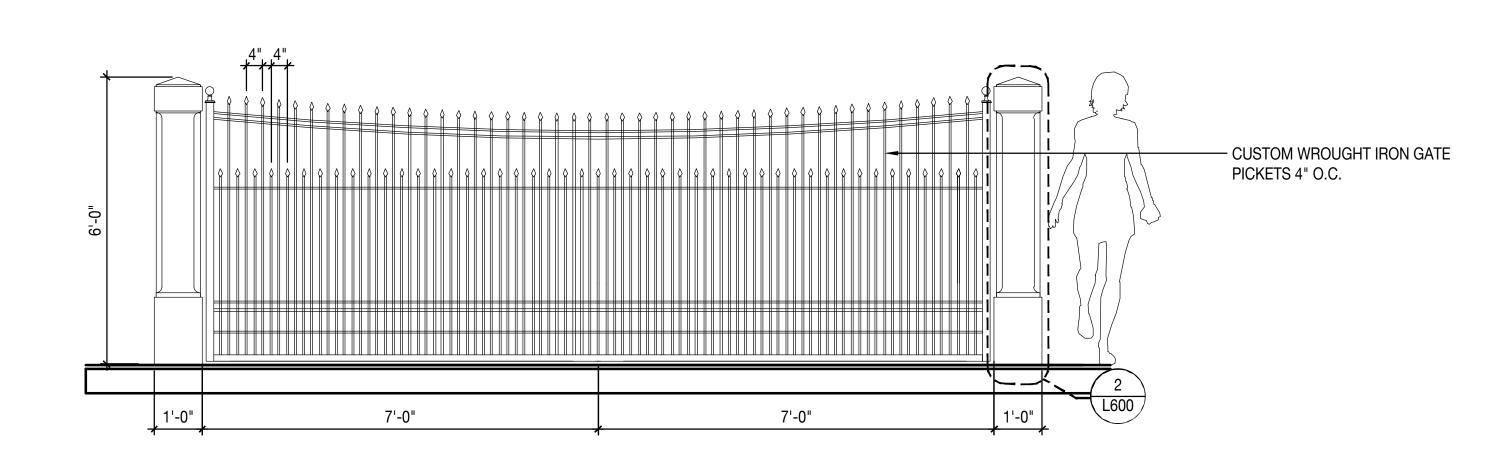
MEXICAN SAND SW-7519 — CHAMFERED EDGE - WESTERN RED CEDAR TIMBER W/ SHERWIN WILLIAMS PAINT FINISH - MEXICAN SAND SW 7519

FRONT ENTRY PEDESTRIAN GATE

FRONT ENTRY COLUMNS

Scale: 1/2" = 1'- 0"

PROPOSED PAINT FINISH



PROPOSED ENTRY VEHICULAR GATE

Scale: 1/2" = 1'- 0"

PLANTING NOTES

- PLANT MATERIAL IS TO BE HEALTHY SPECIMENS FREE FROM DISEASE OR DAMAGE, AND IS TO BE MAINTAINED IN EXCELLENT CONDITION WHILE ON THE JOBSITE. LANDSCAPE ARCHITECT SHALL INSPECT PLANT MATERIAL UPON ARRIVAL TO JOBSITE AND WILL REJECT PLANT MATERIAL THAT DOES NOT MEET THE STANDARDS DESCRIBED WITHIN THE CONTRACT DOCUMENTS.
- 2. PROVIDE MATCHING SIZES AND FORMS FOR EACH PLANT OF THE SAME SPECIES UNLESS OTHERWISE INDICATED.
- CONTRACTOR TO VERIFY ALL QUANTITIES. IN CASE OF DISCREPANCIES, GRAPHICALLY SHOWN QUANTITIES SHALL TAKE PRECEDENCE.
- 4. ALL PLANT MATERIAL SHALL BE INSTALLED PLUMB AND PER THE SPECIFICATIONS CONTAINED WITHIN THE CONTRACT DOCUMENTS. ANY NECESSARY STAKING AND/OR OTHER SUPPORTS MATERIALS/METHODS SHALL BE SUBMITTED TO THE LANDSCAPE ARCHITECT FOR REVIEW AND APPROVAL PRIOR TO INSTALLATION.
- THE CONTRACTOR SHALL PRUNE EXISTING AND/OR NEW TREES ONLY PER LANDSCAPE ARCHITECT DIRECTION.
- 6. THE CONTRACTOR SHALL STAKE THE LOCATIONS OF ALL TREES AND B&B SHRUBS FOR LANDSCAPE ARCHITECT REVIEW AND APPROVAL, PRIOR TO INSTALLATION.
- 7. ALL ROOT-WRAPPING MATERIALS THAT ARE NOT BIO-DEGRADABLE SHALL BE REMOVED FROM THE ROOT BALL. ROOT BALLS SHALL BE FREE OF WEEDS.
- SPECIFIED PLANT MATERIAL SIZES SHALL BE CONSIDERED MINIMUM SIZES.
- 9. FINISH GRADE OF PLANTING BEDS SHALL BE ONE (1) INCH BELOW ADJACENT FLATWORK, UNLESS SPECIFIED OTHERWISE.
- 10. MULCH OR PLANTING BED DRESSING SHALL BE PLACED IN ALL PLANTING AREAS AS SPECIFIED. MULCH OR PLANTING BED DRESSING SHALL NOT BE PLACED WITHIN SIX (6) INCHES OF TREE TRUNKS. MULCHING SHOULD BE REPEATED ANNUALLY DURING THE AUTUMN TO A THREE (3) INCH DEPTH.
- 11. ALL PLANT MATERIAL SHOULD RECEIVE AN ORGANIC FERTILIZER IN LIMITED APPLICATION FOLLOWING INSTALLATION. TYPE AND APPLICATION RATE AND METHOD OF APPLICATION TO BE SPECIFIED BY THE CONTRACTOR AND APPROVED BY THE LANDSCAPE ARCHITECT.
- 12. EXCESS FERTILIZER SHALL BE DISPOSED OF PROPERLY OFF-SITE. IT SHALL NOT BE DISPOSED OF IN STORM DRAINS AND/OR DRYWELLS.
- 13. STOCKPILED PLANT MATERIAL TO BE PLACED IN THE SHADE AND PROPERLY HAND-WATERED UNTIL PLANTED.
- 14. MINI-NUGGET TYPE DECORATIVE BARK MULCH WILL BE USED TO RETURN NUTRIENTS TO THE SOIL, REDUCE MAINTENANCE AND MINIMIZE EVAPORATION FOR AREAS APPROXIMATE TO THE RESIDENCE. LARGER SHREDDED BARK MULCH WILL BE USED FOR STEEP AREAS SO SLOUGHING IS LESS LIKELY TO OCCUR.
- 15. PRESERVE & PROTECT ALL EXISTING VEGETATION INDICATED TO REMAIN AT ALL TIMES.
- 16. ALL VEGETATION PROPOSED FOR OUTSIDE THE BUILDING ENVELOPE TO BE NATIVE UNLESS OTHERWISE NOTED. PLANTING THAT OCCURS OUTSIDE THE BUILDING ENVELOPE IS FOR RESTORATION PURPOSES ONLY OR IS SPECIFIC TO UTILITIES RESTORATION.
- 17. SIX (6) INCH PLANT MIX SHALL BE PROVIDED FOR ALL LAWN, TURF, AND NATIVE PLANTING ZONES. 18 INCH PLANT MIX SHALL BE PROVIDED FOR ALL PERENNIAL PLANTING BEDS UNLESS OTHERWISE NOTED.
- 18. ALL PLANT MATERIAL SHALL BE FLORIDA GRADE #1 OR BETTER AS OUTLINED IN GRADES AND STANDARDS FOR NURSERY PLANTS, PARTS I AND II OF THE LATEST EDITION, PUBLISHED BY THE FLORIDA DEPARTMENT OF AGRICULTRE AND CONSUMER SERVICES.

PLANTING SCHEDULE

ABR.	QUANTITY	BOTANICAL NAME	COMMON NAME	SPECIFICATIONS	NATIVE
TRE	ES				
CDI	36	COCCOLOBA DIVERSIFOLIA	PIGEON PLUM	FG. 12-14 FT. HT	YES
CUV	1	COCCOLOBA UVIFERA	SEA GRAPE	COLLECTED SPECIMEN 30 FT. OA.	YES
CGR	6	CAESALPINIA GRANADILLO	BRIDALVEIL TREE	100 GAL. 16 FT. OA. HT. 3.5 IN. DBH	NO
PALI	MS		•	·	
AAL	4	ARCHONTOPHOENIX ALEXANDRAE	KING ALEXANDER PALM	FG. TRIPLE 16-18 FT. HT.	NO
ACO	1	ATTALEA COHUNE	COHUNE PALM	FG. 20 FT. HT.	NO
TRA	3	THRINAX RADIATA	FLORIDA THATCH PALM	FG. SINGLE 8 FT. GW.	YES
UND	ERSTORY S	SHRUBS	•	·	
GL	129	GYMNANTHES LUCIDA	CRABWOOD	25 GAL. 8 FT. HT.	YES
GS	15	GARCINIA SPICATA	MANGOSTEEN	15 GAL. 6 FT. HT.	NO
ACC	ENTS		•		
LF	82	LEUCOPHYLLUM FRUTESCENS	TEXAS SAGE	5 GAL.	NO
AO	6	ALOCASIA ODORA 'CALIFORNIA'	ELEPHANT EAR	7 GAL.	NO
HP	55	HAMELIA PATENS	BAHAMA FIREBUSH	7 GAL.	YES
TG	53	TIBOUCHINA GRANDIFLORA	LARGE LEAF PRINCESS FLOWER	7 GAL.	NO
GRO	UNDCOVE	RS			
EL	1,425	ERNODEA LITTORALIS	GOLDEN CREEPER	3 GAL. 18 IN. OC.	YES
VINE	S				
BK	6	BOUGAINVILLEA 'BARBARA KARST'	SAME	15 GAL. TRELLIS	YES
FP	13	FICUS PUMILA	CREEPING FIG VINE	3 GAL. TRELLIS	NO
MISC).				
ALL	SOD AREAS	S TO BE REPLACED WITH ZOYSIA 'ZEON'			

TREE DISPOSITION SCHEDULE

LANDSCAPE ARCHITECT TO HAVE \$2000 WHOLESALE ACCENT PLANT ALLOWANCE

#	BOTANICAL NAME	COMMON NAME	DBH.	HT.	SPREAD	ACTION	NOTES
1	BUCIDA BUCERAS	BLACK OLIVE	10"	18'	16'	RELOCATE	PLANT MATERIAL CONFLICTS WITH CONSTRUCTION ENVELOPE
16	PHOENIX DACTYLIFERA 'MEDJOOL	' MEDJOOL DATE PALM	10"	24'	18'	RELOCATE	PLANT MATERIAL CONFLICTS WITH CONSTRUCTION ENVELOPE
17	PHOENIX DACTYLIFERA 'MEDJOOL	' MEDJOOL DATE PALM	10"	24'	18'	RELOCATE	PLANT MATERIAL CONFLICTS WITH CONSTRUCTION ENVELOPE
18	PHOENIX DACTYLIFERA 'MEDJOOL	' MEDJOOL DATE PALM	10"	24'	18'	RELOCATE	PLANT MATERIAL CONFLICTS WITH CONSTRUCTION ENVELOPE
19	PHOENIX DACTYLIFERA 'MEDJOOL	' MEDJOOL DATE PALM	10"	24'	18'	RELOCATE	PLANT MATERIAL CONFLICTS WITH CONSTRUCTION ENVELOPE
20	PHOENIX DACTYLIFERA 'MEDJOOL	' MEDJOOL DATE PALM	10"	24'	18'	RELOCATE	PLANT MATERIAL CONFLICTS WITH CONSTRUCTION ENVELOPE
21	PHOENIX DACTYLIFERA 'MEDJOOL	' MEDJOOL DATE PALM	10"	24'	18'	RELOCATE	PLANT MATERIAL CONFLICTS WITH CONSTRUCTION ENVELOPE
24	ELAEOCARPUS DECIPIENS	JAPANESE BLUEBERRY	12"	14'	14'	RELOCATE	PLANT MATERIAL CONFLICTS WITH CONSTRUCTION ENVELOPE

PLANT REFERENCE IMAGES



COCCOLOBA UVIFERA



ARCHONTOPHOENIX ALEXANDRAE



ATTALEA COHUNE



COCCOLOBA DIVERSIFOLIA









LEUCOPHYLLUM FRUTESCENS



HAMELIA PATENS



GYMNANTHES LUCIDA



GARCINIA SPICATA



FICUS PUMILA



BOUGAINVILLEA 'BARBARA KARST'



ALOCASIA ODORA 'CALIFORNIA'



ERNODEA LITTORALIS



THRINAX RADIATA



1447 cypress drive, 2 jupiter, fl 33469 561.402.9414

www.nielsenlandarch.com

SEAL (S TYLER NIELSEN - LA6667067)



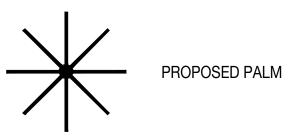
PLANTING SCHEDULE & NOTES

DATE	ISSUE
06.29.2022	COORDINATION
10.03.2022	FIRST SUBMITTAL
	COA-22-055
10.24.2022	SECOND SUBMITTA
	COA-22-055
11 03 2022	THIRD SUBMITTAL

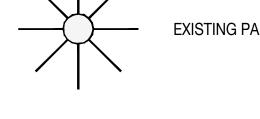
SECOND SUBMITTAL COA-22-055 (ZON-23-025)

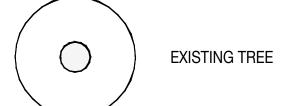


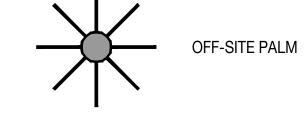
PLANTING LEGEND

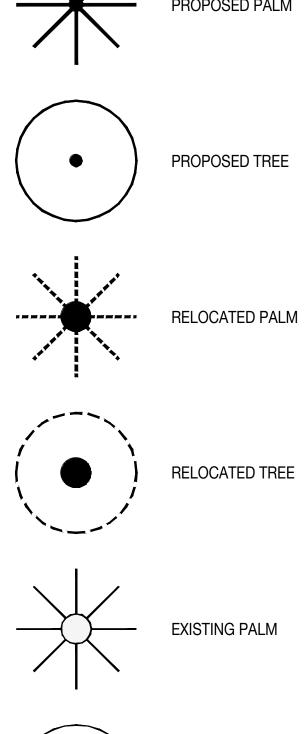












SEAL (S TYLER NIELSEN - LA6667067)

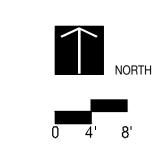


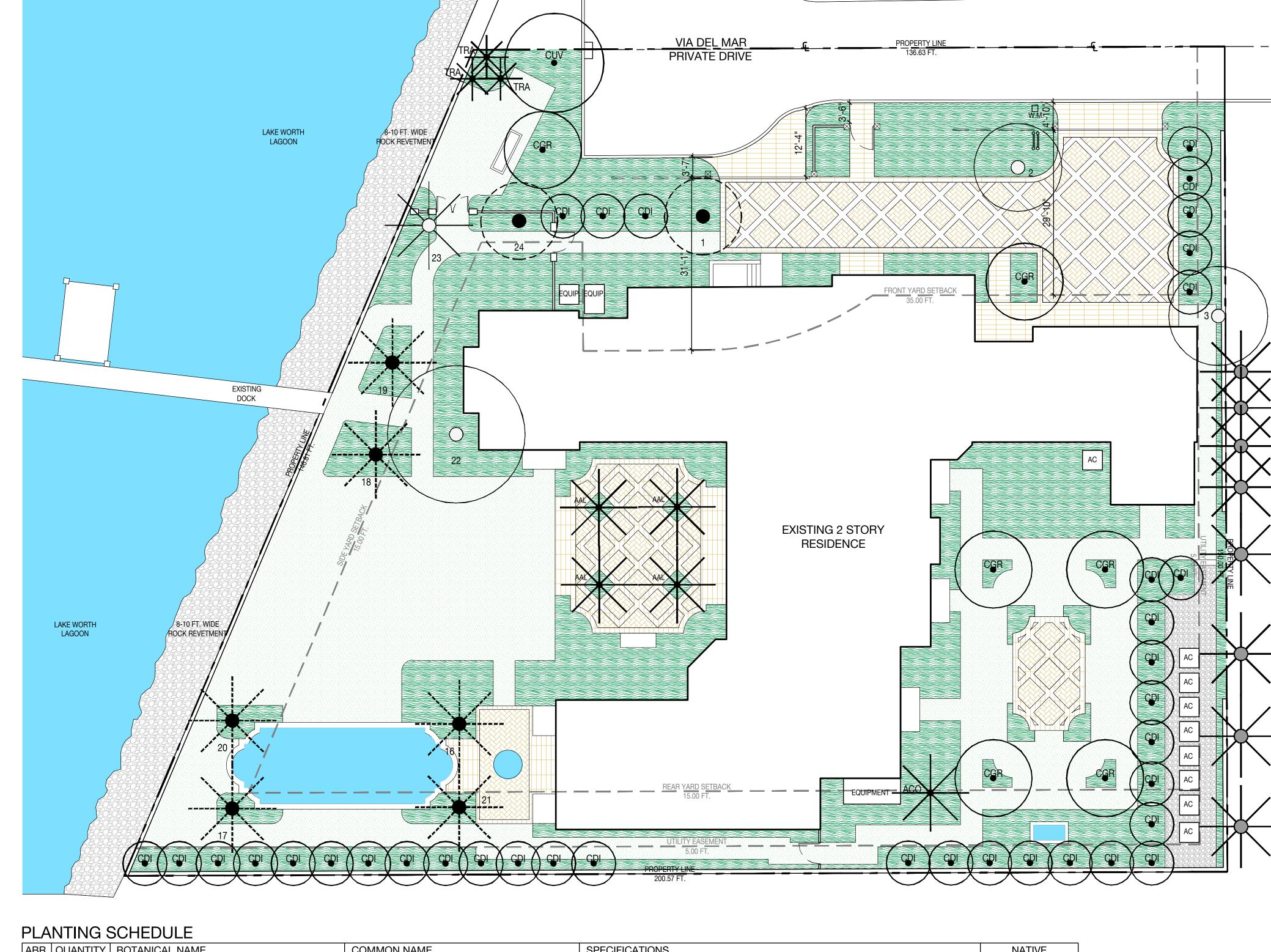
REE & PALI	M PLANTING PLAN
ATE	ISSUE
6.29.2022	COORDINATION

10.03.2022 FIRST SUBMITTAL COA-22-055 10.24.2022 SECOND SUBMITTAL COA-22-055 11.03.2022 THIRD SUBMITTAL

COA-22-055 (ZON-23-025) 03.01.2023 DROP OFF SUBMITTAL 04.28.2023 SECOND SUBMITTAL

COA-22-055 (ZON-23-025)



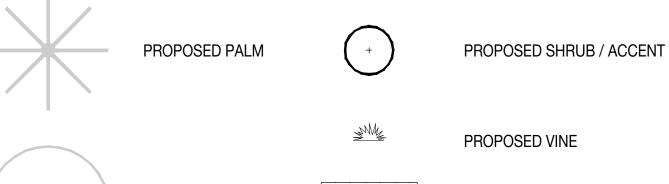


	MIING	SCHEDULE			
ABR.	QUANTITY	BOTANICAL NAME	COMMON NAME	SPECIFICATIONS	NATIVE
TRE	ES			·	·
CDI	36	COCCOLOBA DIVERSIFOLIA	PIGEON PLUM	FG. 12-14 FT. HT	YES
CUV	1	COCCOLOBA UVIFERA	SEA GRAPE	COLLECTED SPECIMEN 30 FT. OA.	YES
CGR	6	CAESALPINIA GRANADILLO	BRIDALVEIL TREE	100 GAL. 16 FT. OA. HT. 3.5 IN. DBH	NO
PAL	MS				
AAL	4	ARCHONTOPHOENIX ALEXANDRAE	KING ALEXANDER PALM	FG. TRIPLE 16-18 FT. HT.	NO
ACO	1	ATTALEA COHUNE	COHUNE PALM	FG. 20 FT. HT.	NO
TRA	3	THRINAX RADIATA	FLORIDA THATCH PALM	FG. SINGLE 8 FT. GW.	YES

TREE DISPOSITION SCHEDULE

#	BOTANICAL NAME	COMMON NAME	DBH.	HT.	SPREAD	ACTION
1	BUCIDA BUCERAS	BLACK OLIVE	10"	18'	16'	RELOCATE
16	PHOENIX DACTYLIFERA 'MEDJOOL	' MEDJOOL DATE PALM	10"	24'	18'	RELOCATE
17	PHOENIX DACTYLIFERA 'MEDJOOL	' MEDJOOL DATE PALM	10"	24'	18'	RELOCATE
18	PHOENIX DACTYLIFERA 'MEDJOOL	' MEDJOOL DATE PALM	10"	24'	18'	RELOCATE
19	PHOENIX DACTYLIFERA 'MEDJOOL	' MEDJOOL DATE PALM	10"	24'	18'	RELOCATE
20	PHOENIX DACTYLIFERA 'MEDJOOL	' MEDJOOL DATE PALM	10"	24'	18'	RELOCATE
21	PHOENIX DACTYLIFERA 'MEDJOOL	' MEDJOOL DATE PALM	10"	24'	18'	RELOCATE
24	ELAEOCARPUS DECIPIENS	JAPANESE BLUEBERRY	12"	14'	14'	RELOCATE

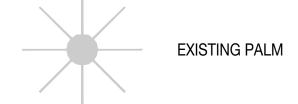
PLANTING LEGEND





PROPOSED TREE









PROPOSED GROUNDCOVER

SEAL (S TYLER NIELSEN - LA6667067)



04.28.2023	

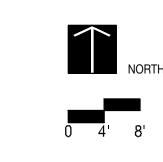
UNDERSTORY PLANTING PLAN

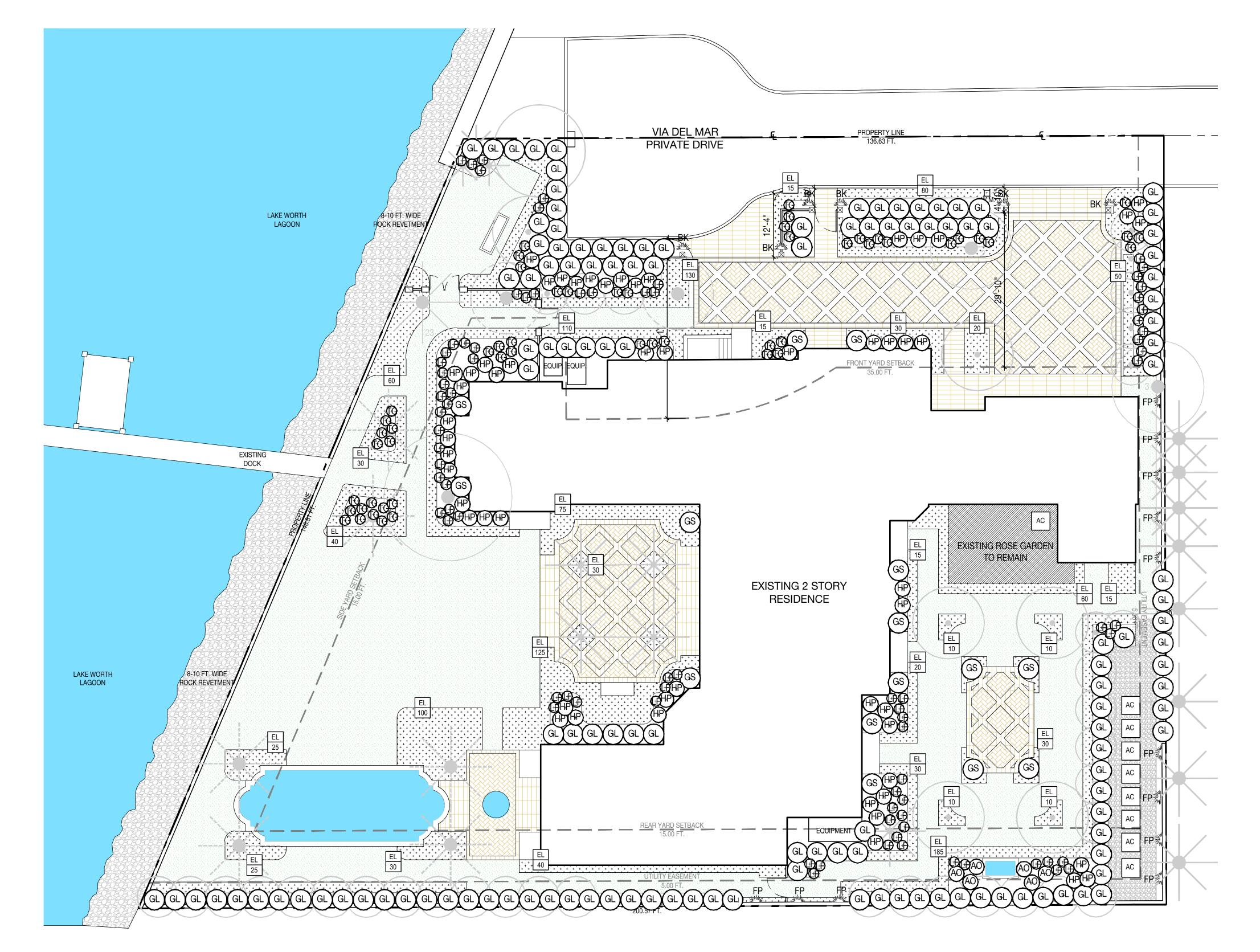
DATE

	COODDINATION
5.29.2022	COORDINATION
.03.2022	FIRST SUBMITTAL
	COA-22-055
.24.2022	SECOND SUBMITTAL
	COA-22-055
U3 3U33	THIDD CHIDMITTAL

11.03.2022 THIRD SUBMITTAL COA-22-055 (ZON-23-025)

SECOND SUBMITTAL COA-22-055 (ZON-23-025)





ANTING COHEDINE

PLA	NTING S	SCHEDULE			
ABR.	QUANTITY	BOTANICAL NAME	COMMON NAME	SPECIFICATIONS	NATIVE
UND	ERSTORY S	SHRUBS			
GL	129	GYMNANTHES LUCIDA	CRABWOOD	25 GAL. 8 FT. HT.	YES
GS	15	GARCINIA SPICATA	MANGOSTEEN	15 GAL. 6 FT. HT.	NO
ACC	ENTS				
LF	82	LEUCOPHYLLUM FRUTESCENS	TEXAS SAGE	5 GAL.	NO
AO	6	ALOCASIA ODORA 'CALIFORNIA'	ELEPHANT EAR	7 GAL.	NO
HP	55	HAMELIA PATENS	BAHAMA FIREBUSH	7 GAL.	YES
TG	53	TIBOUCHINA GRANDIFLORA	LARGE LEAF PRINCESS FLOWER	7 GAL.	NO
GRO	UNDCOVER	RS			
EL	1,425	ERNODEA LITTORALIS	GOLDEN CREEPER	3 GAL. 18 IN. OC.	YES
VINE	S				
BK	6	BOUGAINVILLEA 'BARBARA KARST'	SAME	15 GAL. TRELLIS	YES
FP	13	FICUS PUMILA	CREEPING FIG VINE	3 GAL. TRELLIS	NO





PLANT (TYP.)

"D"

TRIANGULAR PLANT

SPACING CHART FOR GROUNDCOVERS

AND PERENNIALS

ROW

15" 0.C.

21" 0.C.

31" 0.C.

"D"


18" 0.C.

24" 0.C.

36" 0.C.

GROUNDCOVER & PERENNIAL SPACING





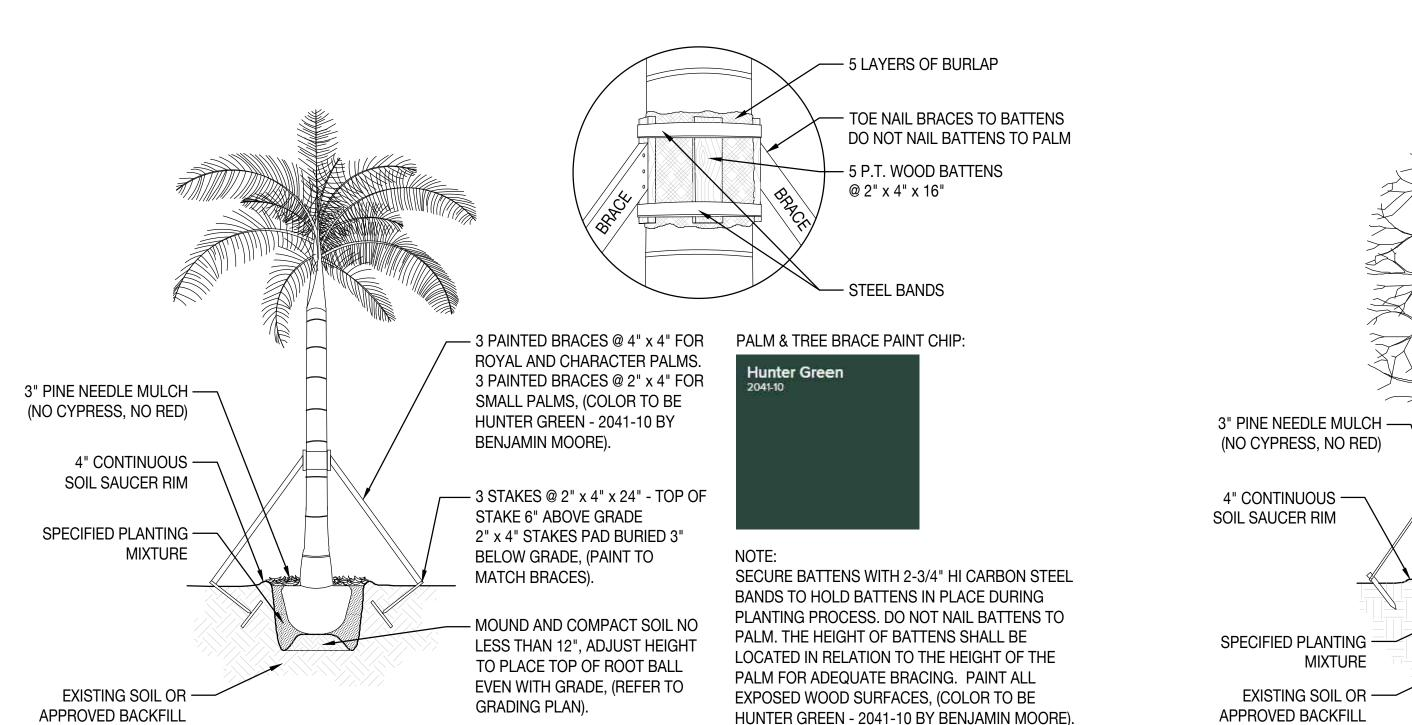
SCALE AS NOTED:

04.28.2023

DROP OFF SUBMITTAL

COA-22-055 (ZON-23-025)

SECOND SUBMITTAL



PALM PLANTING AND STAKING DETAIL

TREE PLANTING AND STAKING DETAIL

SCALE: 3/32" = 1'- 0"

SCALE: 3/32" = 1'- 0"

UNDERSTORY TREE PLANTING AND STAKING DETAIL SCALE: 3/32" = 1'- 0"

MIXTURE

2x BALL DIA.

LOOSEN & SCORE **BOUND ROOTS** - REMOVE POT AND RECYCLE - 3" PINE NEEDLE MULCH (NO CYPRESS, NO RED) - 3" CONTINUOUS SOIL SAUCER RIM EXISTING SOIL OR APPROVED BACKFILL SPECIFIED PLANTING MIXTURE MOUND AND COMPACT SOIL NO LESS THAN 6", ADJUST HEIGHT TO PLACE TOP OF 2x BALL DIA. ROOT BALL EVEN WITH GRADE SHRUB PLANTING DETAIL SCALE: 3/32" = 1'- 0"

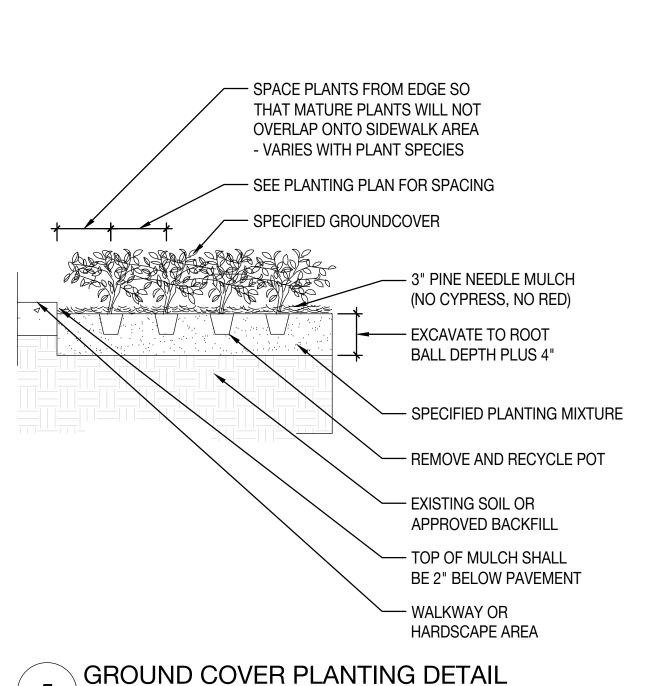
- LOCATE PLANTS WITH

EQUAL SPACING OR

PLANTING LEGEND.

AS INDICATED ON THE

- 5 LAYERS OF BURLAP - TOE NAIL BRACES TO BATTENS DO NOT NAIL BATTENS TO PALM - 5 P.T. WOOD BATTENS @ 2" x 4" x 16" - STEEL BANDS 3 PAINTED BRACES @ 4" x 4" FOR PALM & TREE BRACE PAINT CHIP: TREES AND CHARACTER TREES. Hunter Green 3 PAINTED BRACES @ 2" x 4" FOR 3" PINE NEEDLE MULCH SMALL TREES, (COLOR TO BE (NO CYPRESS, NO RED) HUNTER GREEN - 2041-10 BY BENJAMIN MOORE). 4" CONTINUOUS — SOIL SAUCER RIM 7 3 STAKES @ 2" x 4" x 24" - TOP OF STAKE 6" ABOVE GRADE SPECIFIED PLANTING -2" x 4" STAKES PAD BURIED 3" MIXTURE **BELOW GRADE** SECURE BATTENS WITH 2-3/4" HI CARBON STEEL BANDS TO HOLD BATTENS IN PLACE DURING PLANTING PROCESS. DO NOT NAIL BATTENS TO MOUND AND COMPACT SOIL TREE. THE HEIGHT OF BATTENS SHALL BE NO LESS THAN 12", ADJUST LOCATED IN RELATION TO THE HEIGHT OF THE HEIGHT TO PLACE TOP OF TREE FOR ADEQUATE BRACING. PAINT ALL ROOT BALL EVEN WITH GRADE EXISTING SOIL OR -EXPOSED WOOD SURFACES, (COLOR TO BE APPROVED BACKFILL 2X BALL DIA. HUNTER GREEN - 2041-10 BY BENJAMIN MOORE).



SCALE: 3/32" = 1'- 0"

NOTE:

GUY-WIRE TO HAVE PROTECTIVE

CONTACT WITH PLANT MATERIAL.

- LOCATE BLACK GUY-WIRE

ABOVE FIRST BRANCH

- ADJUSTABLE SLIP KNOT

- SAFETY BLACK GUYING

LINE-FASTING TO STAKE

— 3 STAKES @ 2" x 4" x 24"

TOP OF STAKE 6" ABOVE GRADE

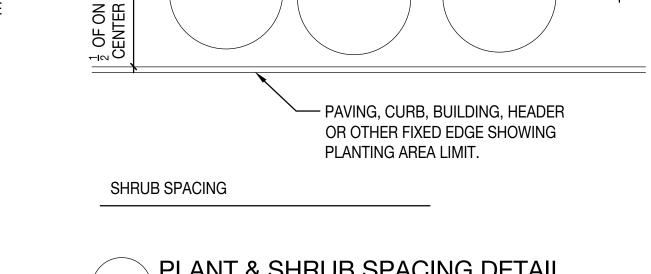
- MOUND AND COMPACT SOIL

NO LESS THAN 12", ADJUST

ROOT BALL EVEN WITH GRADE

HEIGHT TO PLACE TOP OF

RUBBER SLEEVE WHEN IN



EQUAL

ON CENTER

PLANT & SHRUB SPACING DETAIL SCALE: 3/32" = 1'- 0"



EXTERIOR LIGHTING NOTES

- THE EXTERIOR LIGHTING PLAN ILLUSTRATES FIXTURE LOCATION AND TYPE SOLELY. ALL ELECTRICAL LOADS, WIRING, AND CALCULATIONS ARE BY OTHERS.
- CONTRACTOR TO COORDINATE WITH CLIENT AND LANDSCAPE ARCHITECT CONTROL SYSTEM FOR EXTERIOR LIGHTING.
- THE CONTRACTOR TO PROVIDE SLEEVES AND CONDUIT AS NEEDED FOR ALL EXTERIOR LIGHTING FIXTURES..
- THE CONTRACTOR IS TO STAKE ALL EXTERIOR LIGHTING FIXTURES FOR LANDSCAPE ARCHITECT REVIEW.
- ALL EXTERIOR FIXTURES TO BE INSTALLED TO PREVENT GLARE AND UNWANTED DIRECTED LIGHT. CONTRACTOR TO ENSURE ALL FIXTURES DO NOT DIRECT LIGHT ONTO ADJACENT PROPERTIES. ALL FIXTURES TO BE PROVIDED WITH SHROUD, REFER TO CUT SHEETS & SCHEDULE OF SHROUD DETAILS.


- ALL FIXTURES EAST OF THE COASTAL CONSTRUCTION CONTROL LINE TO BE PLACED ON SEPARATE ZONE. THIS ZONE IS TO BE COMPLETELY TURNED OFF DURING TURTLE SEASON (MAY 1st - OCTOBER 31st).
- THE CONTRACTOR IS TO NOTIFY THE LANDSCAPE ARCHITECT TWO WEEKS IN ADVANCE OF SCHEDULED EXTERIOR LIGHT INSTALLATION. UPON **COMPLETION OF THE EXTERIOR** LIGHT INSTALLATION, CONTRACTOR TO PROVIDE NIGHTTIME WALK THROUGH WITH LANDSCAPE ARCHITECT FOR FINAL REVIEW.
- LANDSCAPE LIGHTING FIXTURES SHALL BE UNOBTRUSIVE OR HIDDEN FROM VIEW.

LIGHTING LEGEND





UP-LIGHT SMALL / TAOS (26)



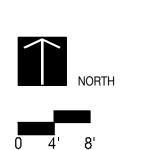
11.03.2022 THIRD SUBMITTAL

03.01.2023 DROP OFF SUBMITTAL

04.28.2023 SECOND SUBMITTAL


SEAL (S TYLER NIELSEN - LA6667067)

- * -STATE



COA-22-055 (ZON-23-025)

COA-22-055 (ZON-23-025)



5.00 FT.









IN-GRADE / LIGHTHAUS (24)