

Town-wide

Map Description:

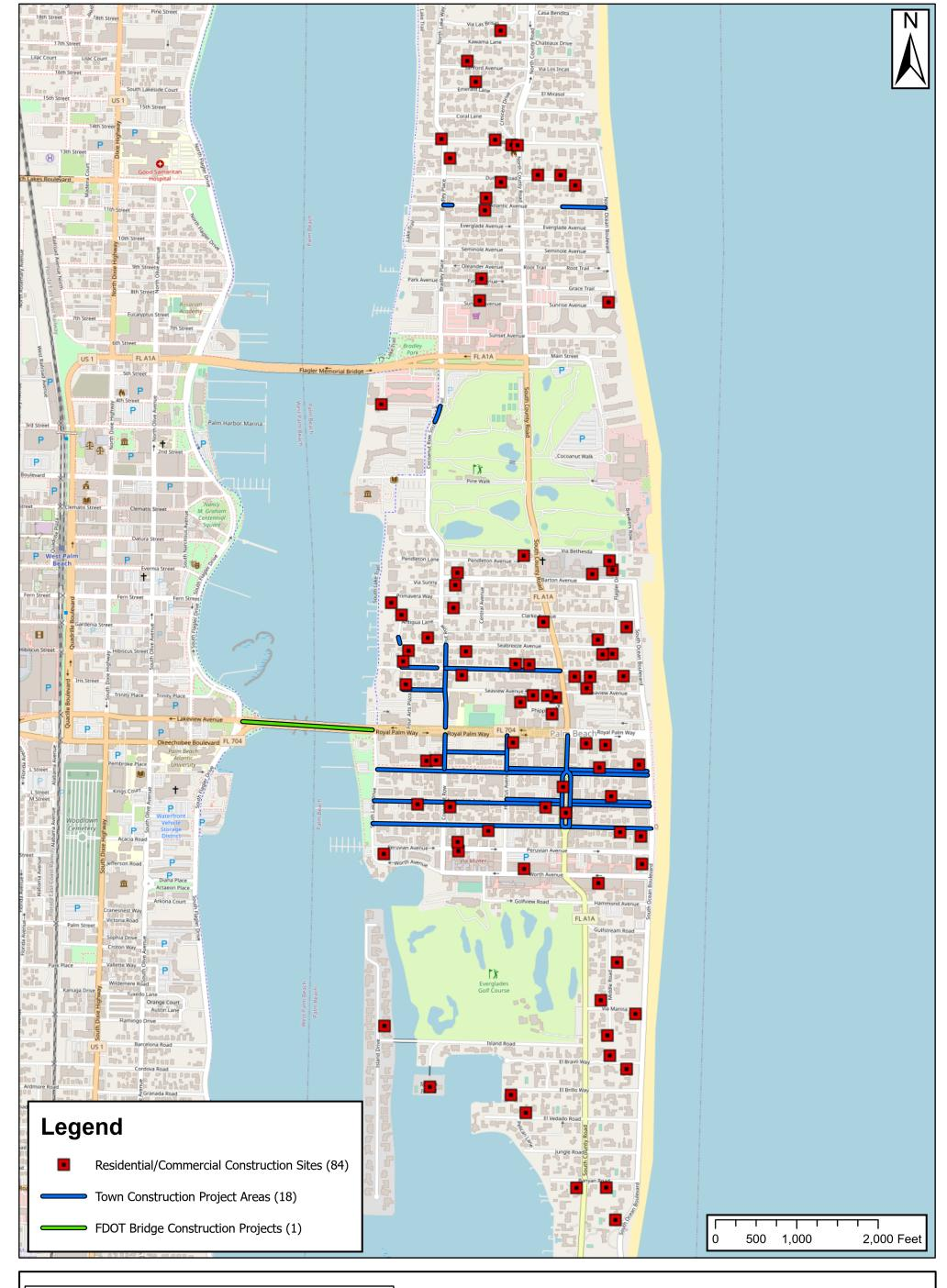
This map shows approximate locations of residential/commercial construction sites, as well as Town and FDOT project areas within Town boundaries.



Ongoing Construction Projects on 05/23/2023

GIS Department

Sheet No. 1 of 4



Town-wide

Map Description:

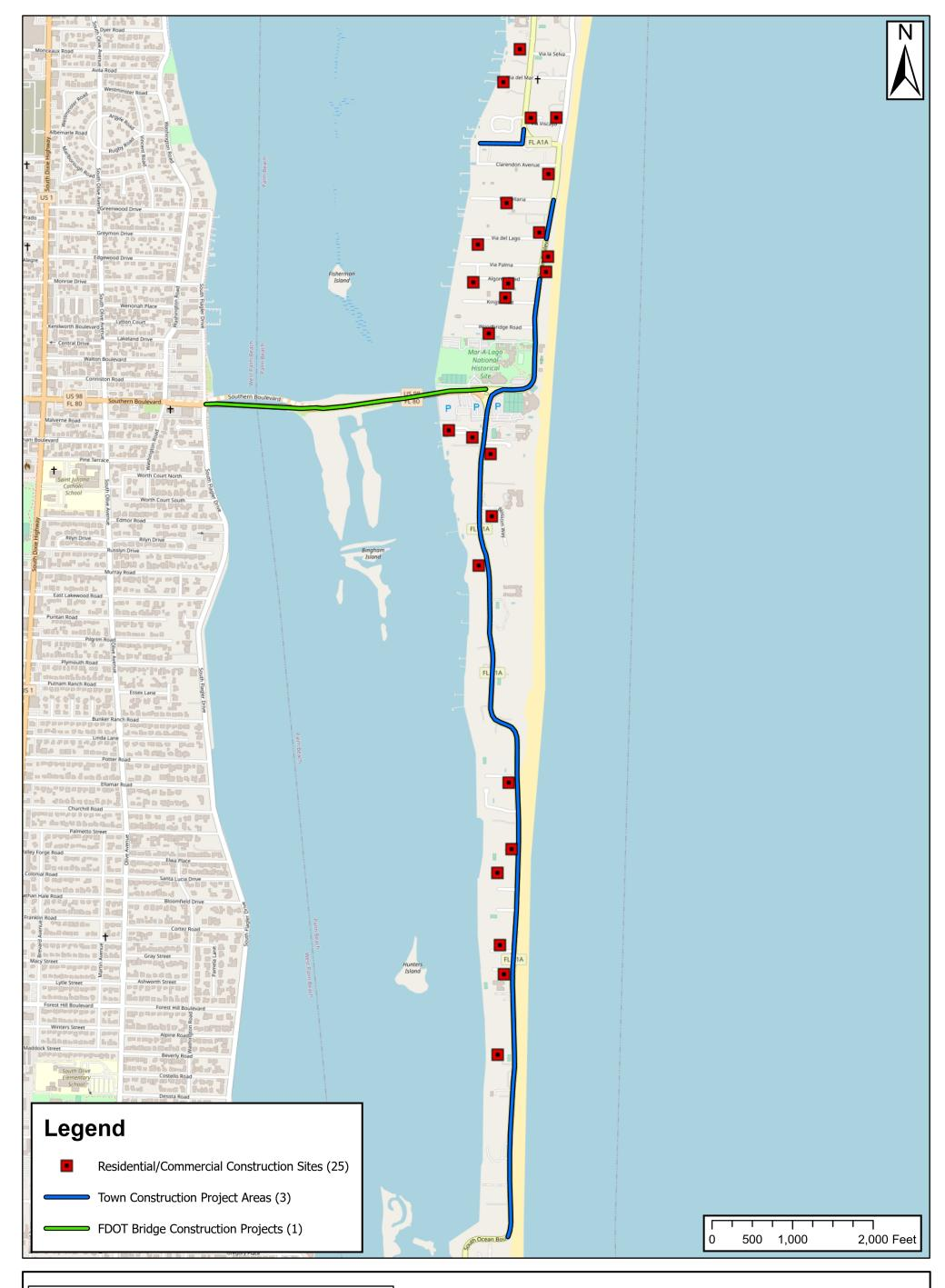
This map shows approximate locations of residential/commercial construction sites, as well as Town and FDOT project areas within Town boundaries.



Ongoing Construction Projects on 05/23/2023

GIS Department

Sheet No. 2 of 4



Town-wide

Map Description:

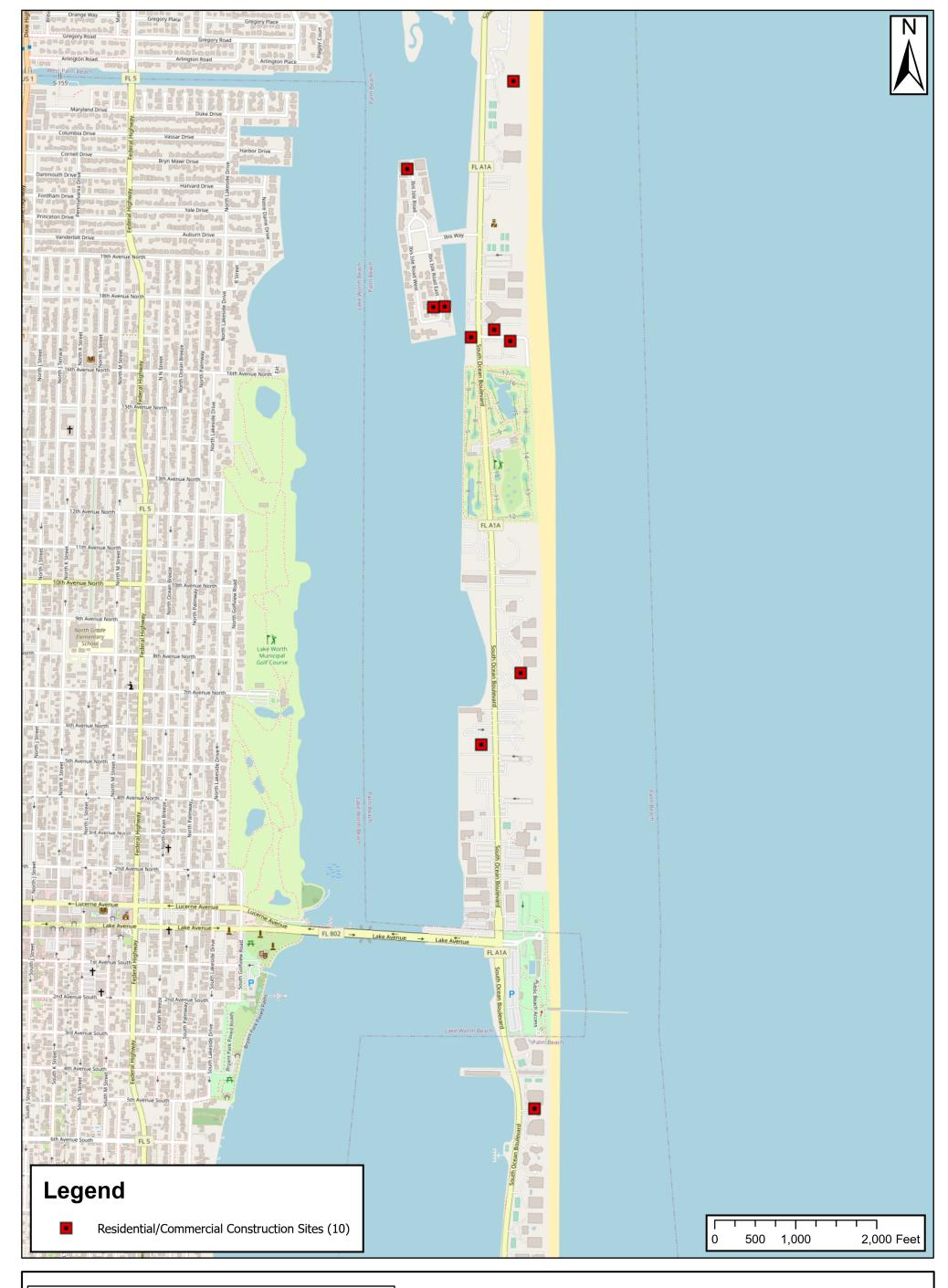
This map shows approximate locations of residential/commercial construction sites, as well as Town and FDOT project areas within Town boundaries.



Ongoing Construction Projects on 05/23/2023

GIS Department

Sheet No. 3 of 4



Town-wide

Map Description:

This map shows approximate locations of residential/commercial construction sites, as well as Town and FDOT project areas within Town boundaries.



Ongoing Construction Projects on 05/23/2023

GIS Department

Sheet No. 4 of 4