

ONONDAGA AVE to LA PUERTA WAY

Map Description:
This map shows the general location of restaurants, dining halls, clubs, and bars.



ACTIVE RESTAURANTS, DINING HALLS, CLUBS, **AND BARS**

Planning Zoning, Building

Sheet No. 1 of 7



Map Location:
TRADEWIND DR to WEST INDIES DR


Map Description:
This map shows the general location of restaurants, dining halls, clubs, and bars.



ACTIVE RESTAURANTS, DINING HALLS, CLUBS, **AND BARS**

Planning Zoning, Building

Sheet No. 2 of 7



Map Location: 2560 S OCEAN BLVD to LAKE AVE

Map Description:

This map shows the general location of restaurants, dining halls, clubs, and bars.



ACTIVE RESTAURANTS, DINING HALLS, CLUBS, **AND BARS**

Planning Zoning, Building

Sheet No. 3 of 7



SEAVIEW AVE to GULFSTREAM RD

Map Description:


This map shows the general location of restaurants, dining halls, clubs, and bars.



ACTIVE RESTAURANTS, DINING HALLS, CLUBS, AND BARS

Planning Zoning, Building

Sheet No. 4 of 7



VIA BELLARIA to EMERALD BEACH

Map Description:


This map shows the general location of restaurants, dining halls, clubs, and bars.



ACTIVE RESTAURANTS, DINING HALLS, CLUBS, AND BARS

Planning Zoning, Building

Sheet No. 5 of 7



ISBIS ISLE RD to 2600 S OCEAN BLVD

Map Description:


This map shows the general location of restaurants, dining halls, clubs, and bars.



ACTIVE RESTAURANTS, DINING HALLS, CLUBS, AND BARS

Planning Zoning, Building

Sheet No. 6 of 7



2560 S OCEAN BLVD to LAKE AVE

Map Description:

This map shows the general location of restaurants, dining halls, clubs, and bars.



ACTIVE RESTAURANTS, DINING HALLS, CLUBS, AND BARS

Planning Zoning, Building

Sheet No. 7 of 7