

Aerial View

Landscape Legend

Property Address:	12 Via Viscaya	
Lot Area:	14,700 s.f.	
	Required/Allowed	Proposed
Landscape Open∫pace:	7,350 / F (50%)	14,700 (100%)
LQ/ to be altered		
Perimeter LQ/		
Front Yard LQ/	1,199 / F (45%)	3,263 (100%)
Native Trees	30%	100%
Native / hrubs & Vines	30%	100%
Native Groundcover	30%	100%

scope of	of Work
----------	---------

Proposed 4' ht. Chain-link fence w/ 4' ht. Coversheet decorative gate to match style, color, and L1.0 material of existing gates at 11 Via Vizcaya L1.1 L1.2 Additional (100% Native) landscaping. L1.3 L2.0

L2.1 L3.0 L3.1 L4.0 L4.1

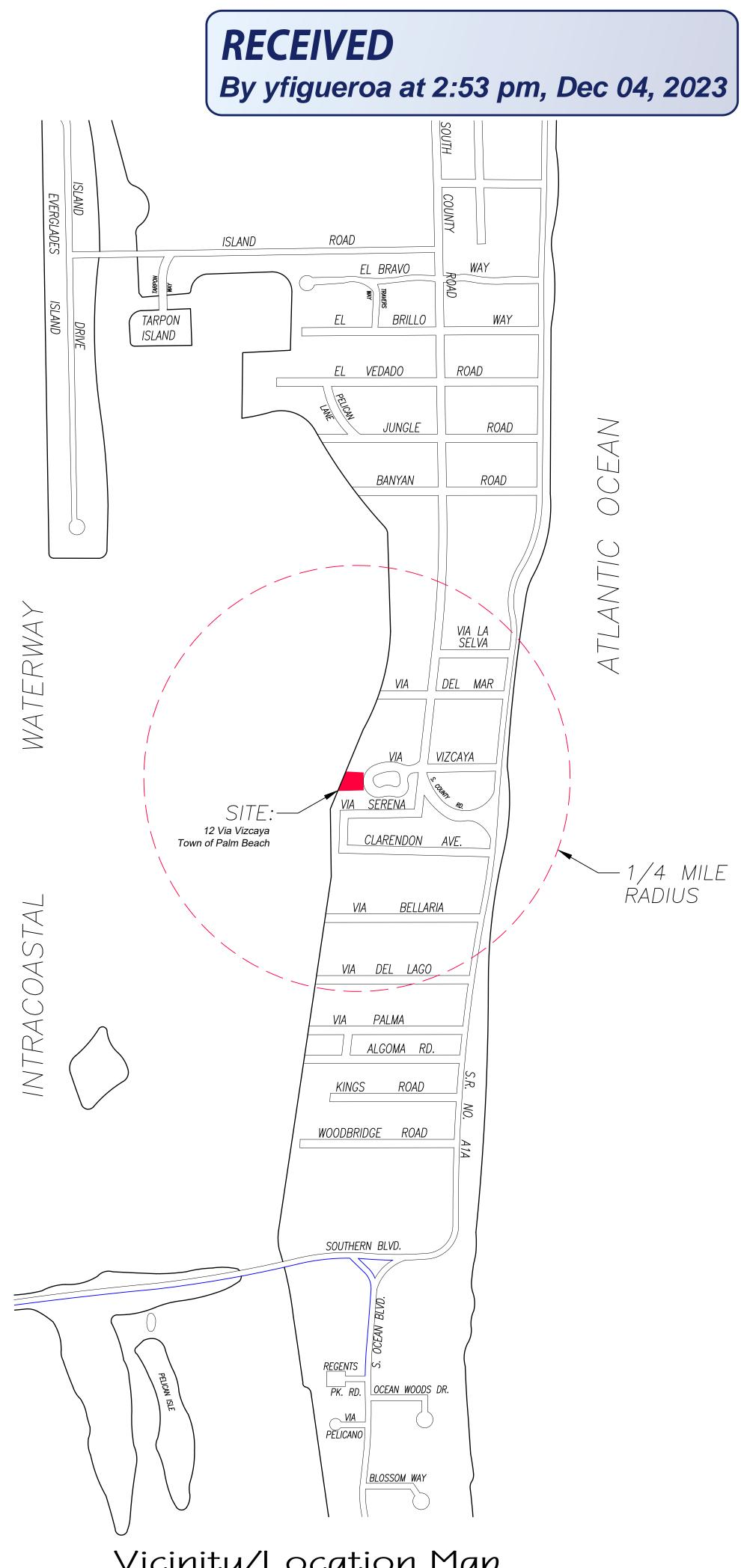
∫urvey

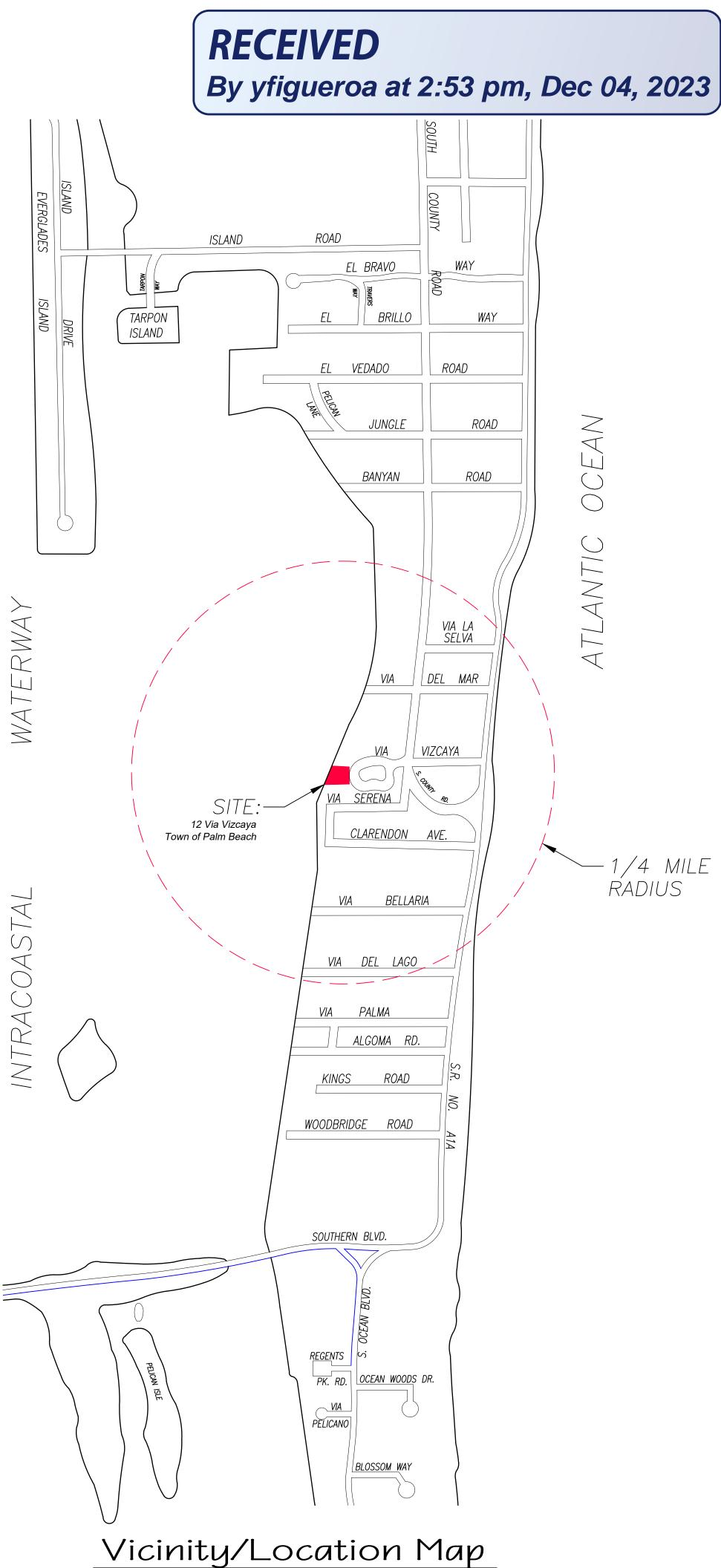


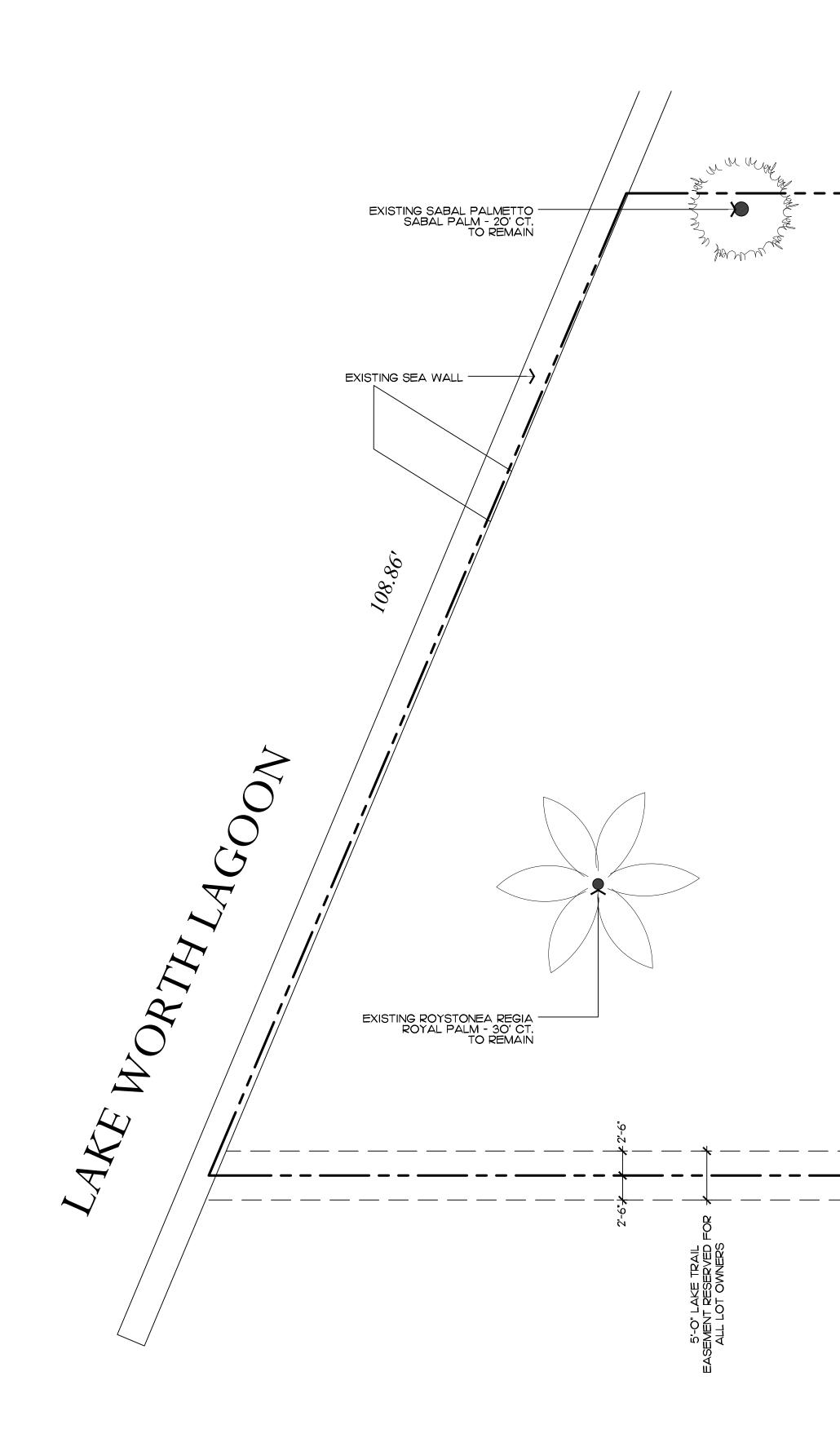
Private Residence 12 Via Vizcaya Town of Palm Beach

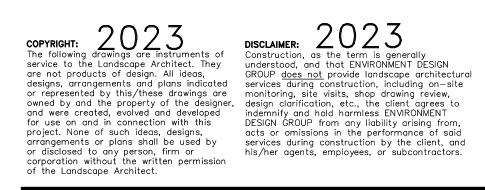
∫heet Index

- Existing Conditions Plan
- Existing Conditions Photos
- Truck Logistics Plan
- Construction Staging & Screening Plan ∫ite Plan
- Landscape Open Space Calculations
- Landscape Plan
- Landscape∫chedule
- Landscape Rendering
- Rendered Landscape Elevations









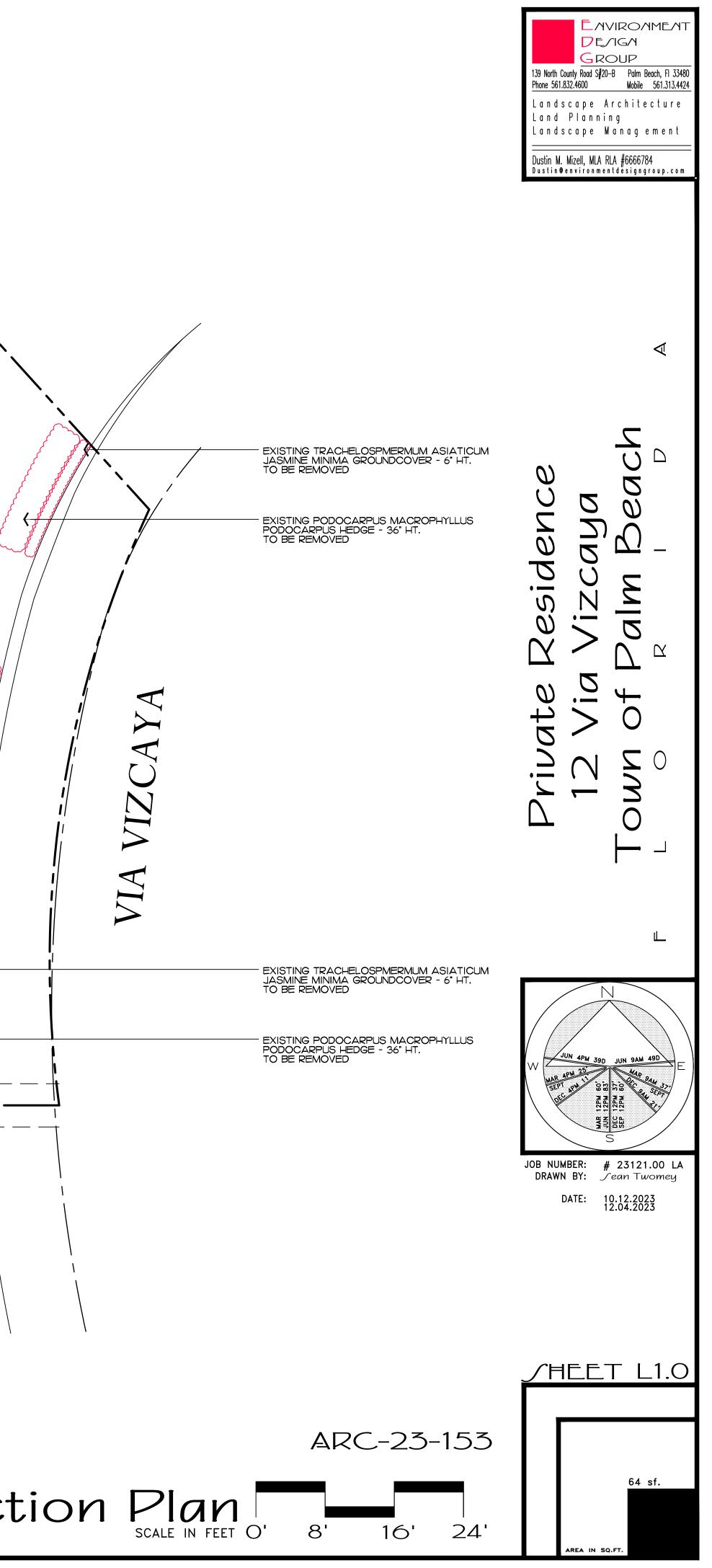


107.5'


167.76'

LAWN

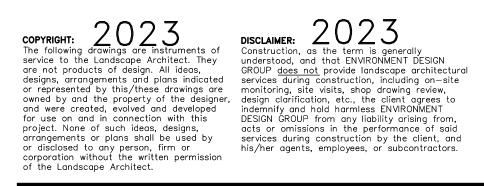
Existing Vegetation Inventory & Action Plan ________



< + \$



Aerial View







ARC-23-153





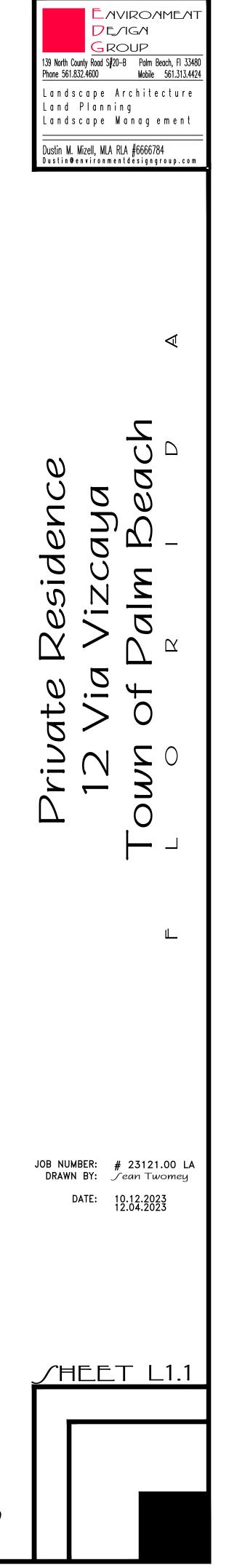


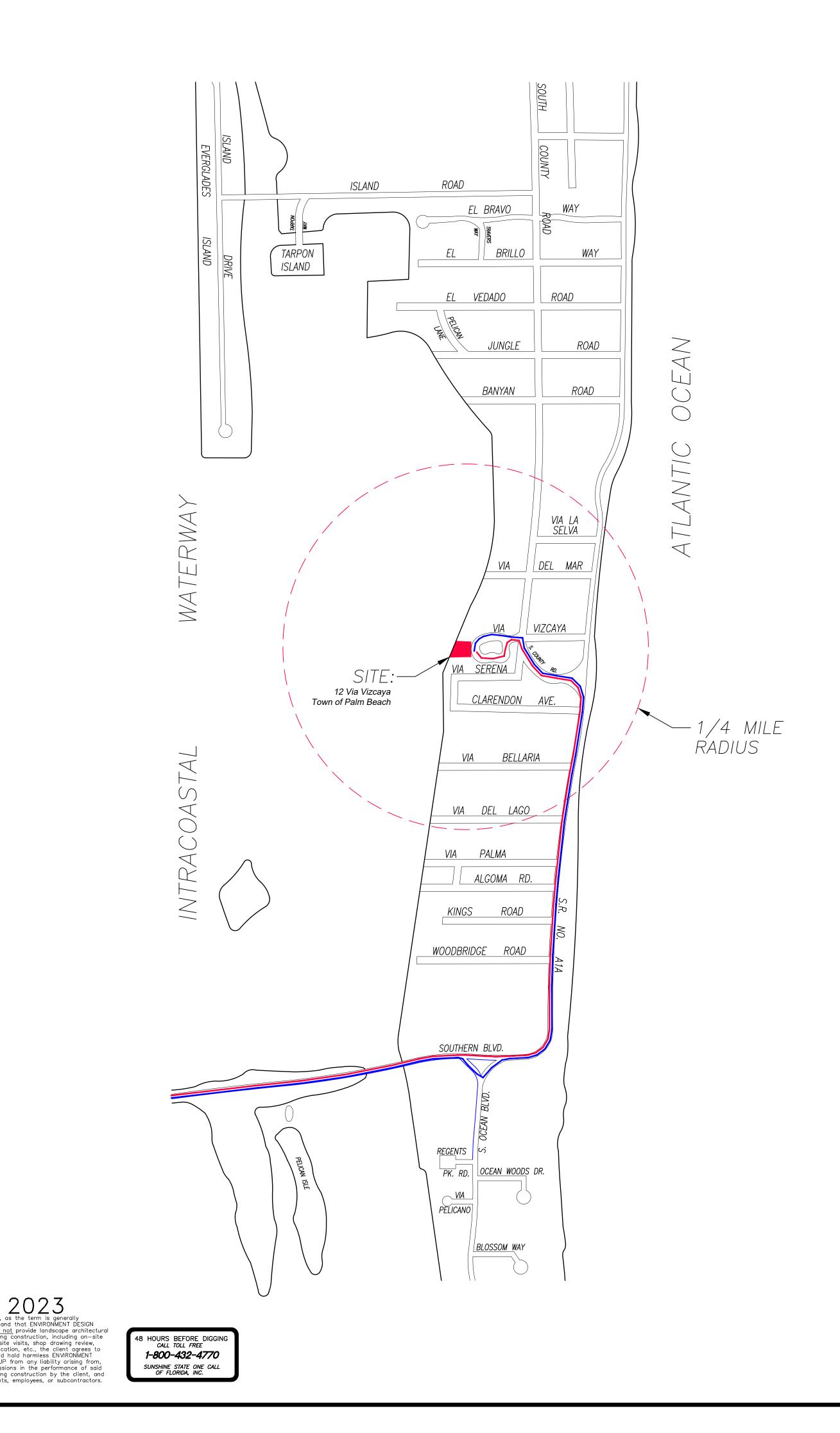


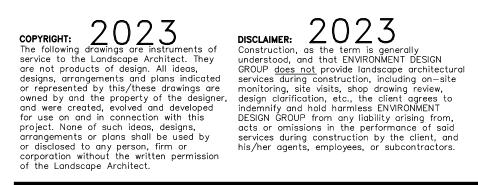




Existing Conditions – Images







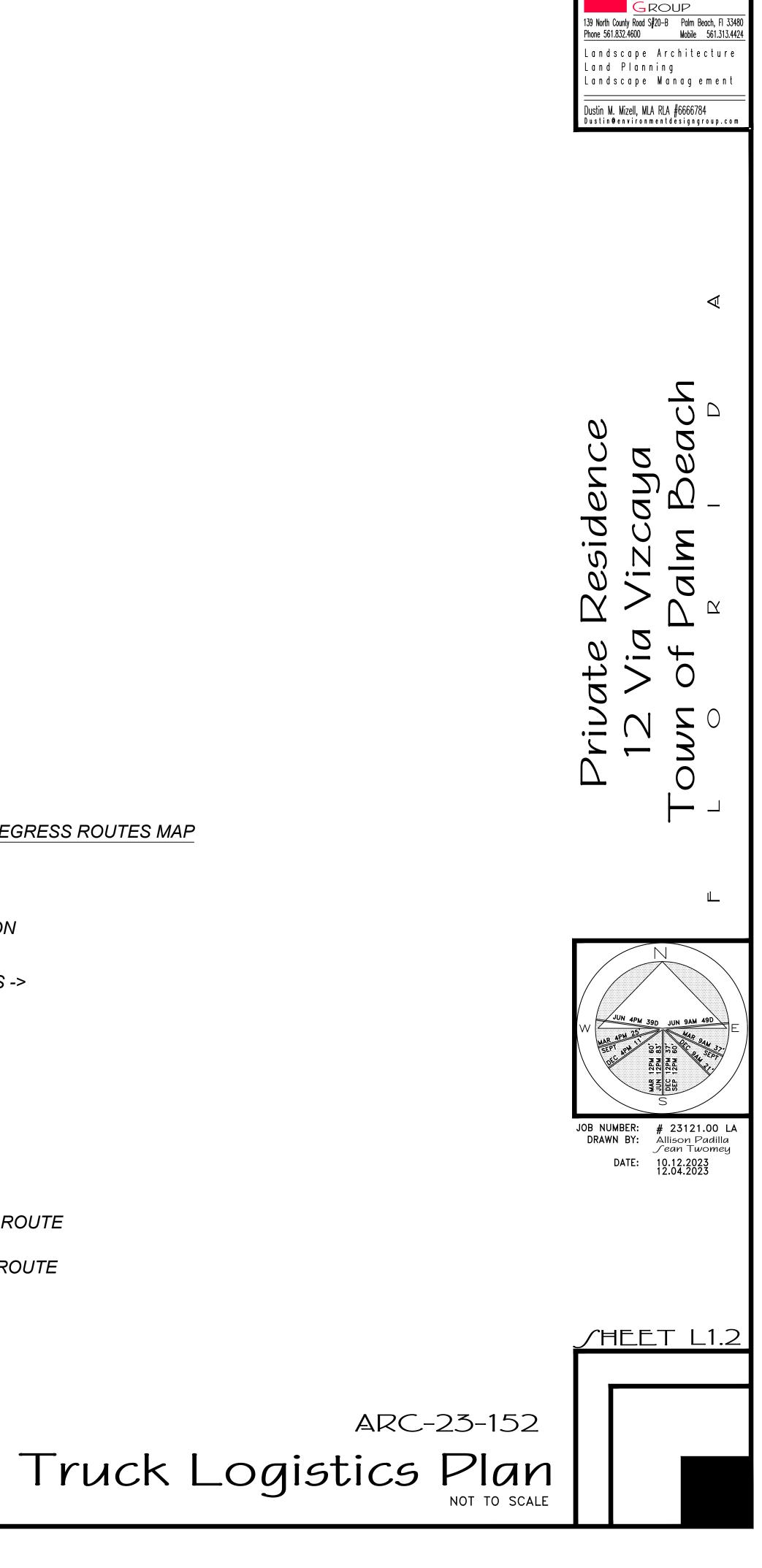
PROPOSED TRUCK INGRESS / EGRESS ROUTES MAP

SCHEDULE:

MONTH 1: LANDSCAPE INSTALLATION LARGEST TRUCK -> LANDSCAPE TRUCKS -> SOD IRRIGATION

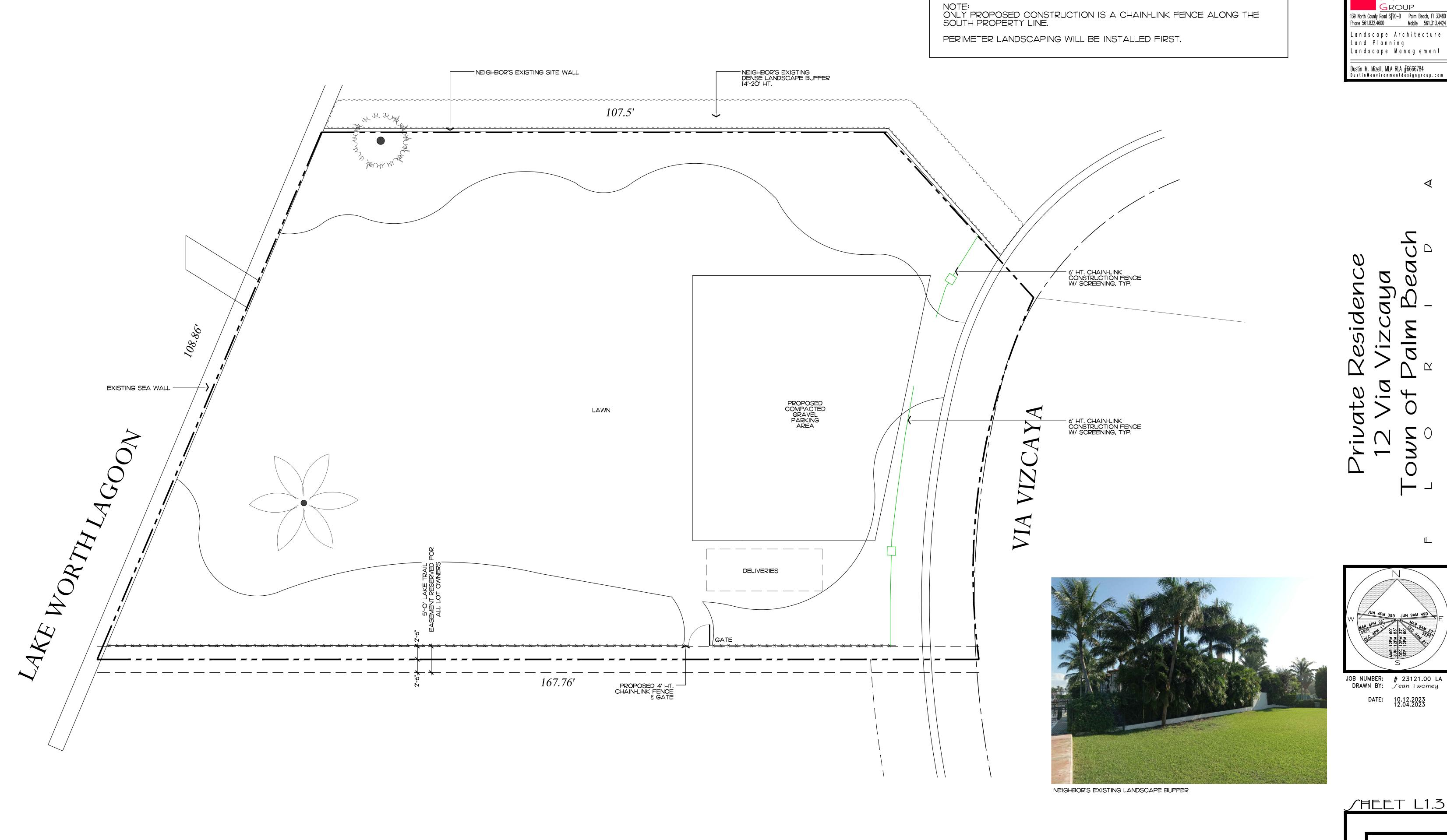
PROPOSED INGRESS TRUCK ROUTE

PROPOSED EGRESS TRUCK ROUTE



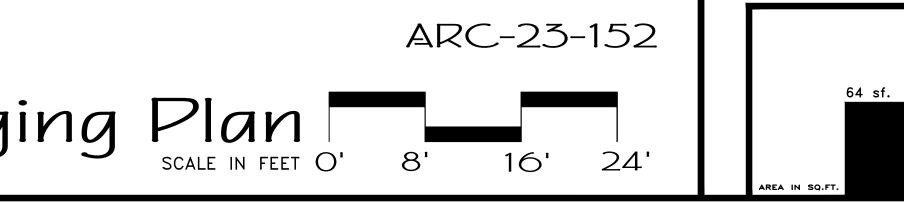
ENVIRONMENT

DE/IG/I





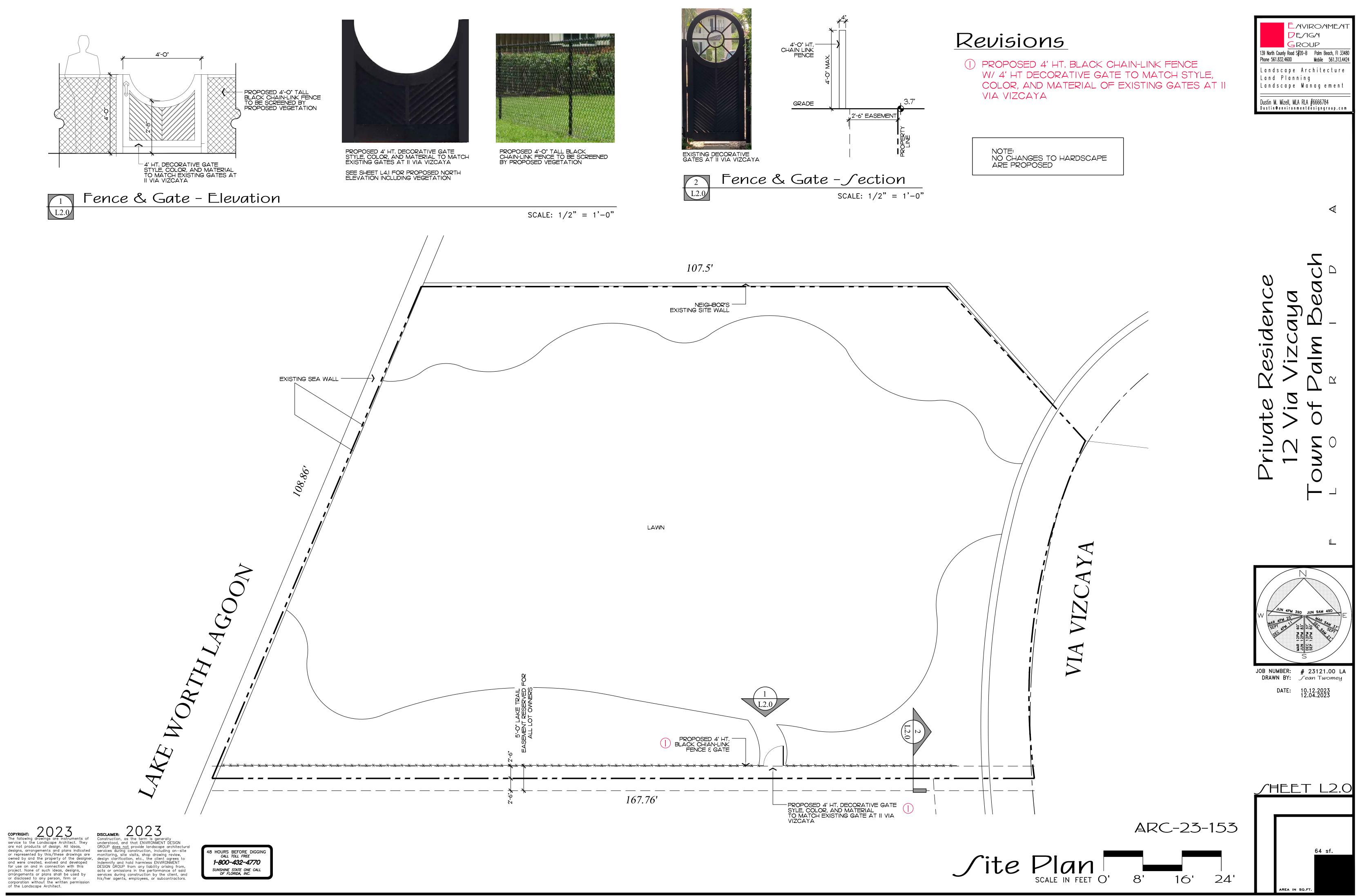
Construction Screening & Staging Plan Scale IN FEET O'



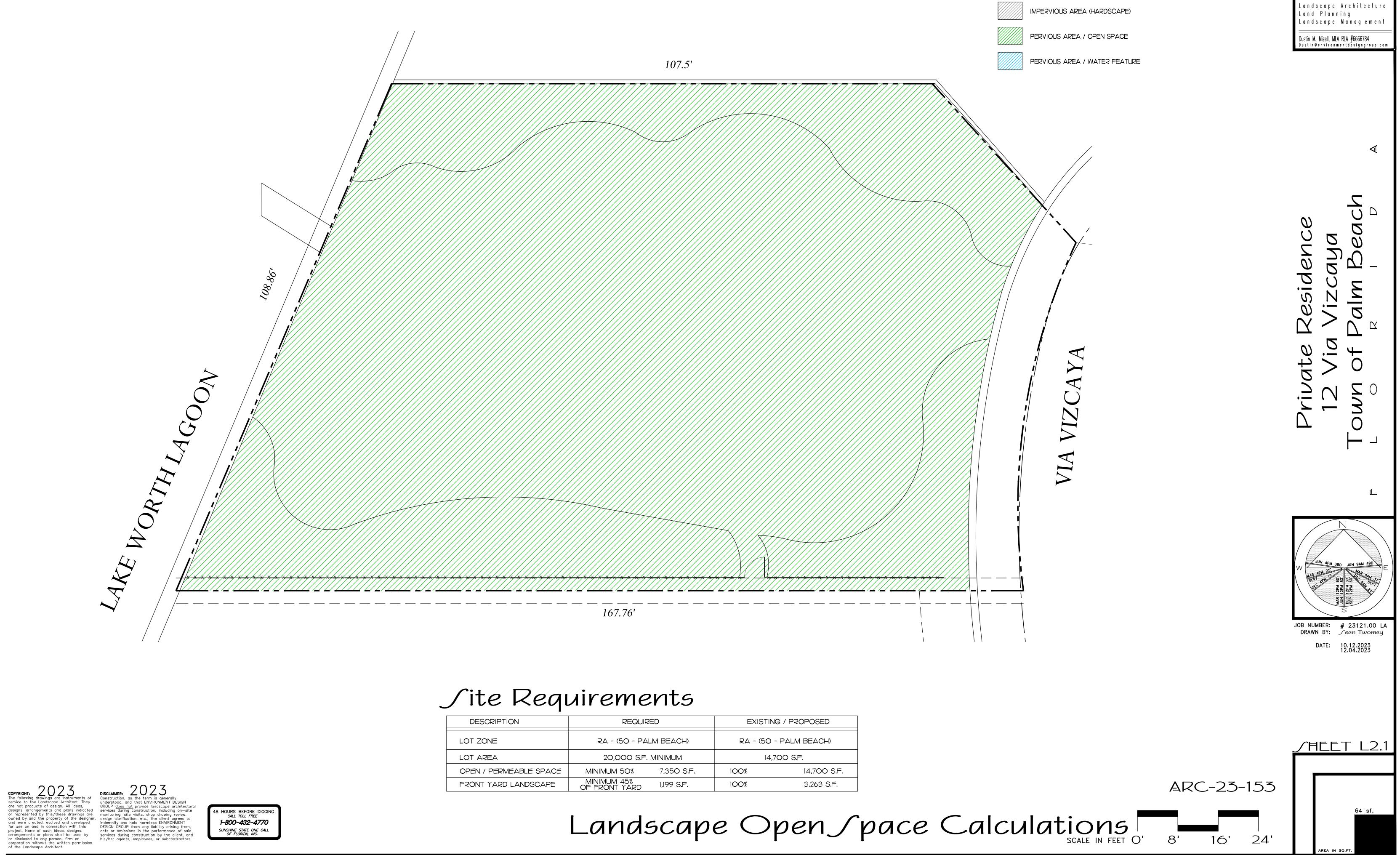
EAVIROAMEA

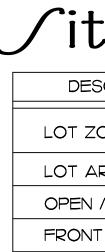
 \triangleleft


DE/IG/I
















SCRIPTION	REQUIR	ED	EXISTIN	IG / PROPOSED
IONE	RA - (50 - PAL	M BEACH)	RA - (50	- PALM BEACH)
AREA	20,000 S.F.	MINIMUM	14,	700 S.F.
/ PERMEABLE SPACE	MINIMUM 50%	7,350 S.F.	100%	14,700 S.F.
T YARD LANDSCAPE	MINIMUM 45% OF FRONT YARD	1,199 S.F.	100%	3,263 S.F.

Legend



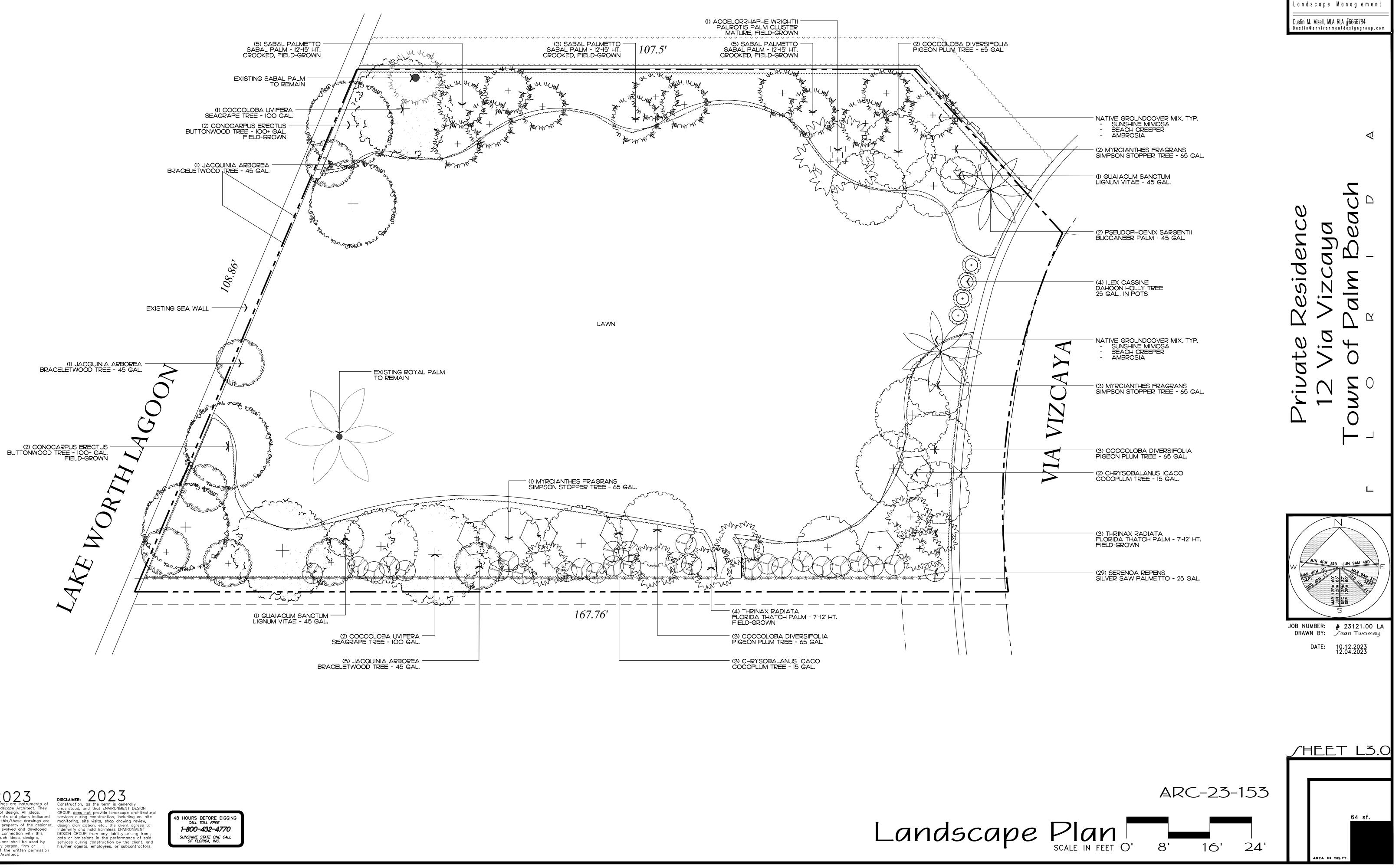
IMPERVIOUS AREA (HOUSE/STRUCTURE) IMPERVIOUS AREA (HARDSCAPE)

ENVIRONMENT

DE/IG/

 139 North County Road S#20-B
 Palm Beach, FI 33480

 Phone 561.832.4600
 Mobile 561.313.4424







Palm	5					Shrul	05		
SYMBOL	PLANT NAM	1E	QTY.	DESCRIPTION	NATIVE	SYMBOL	PLANT NA	AME	QT
and the second	ACOE LORRHA PAUROTIS PA		1	MATURE FIELD GROWN	YES	\bigcirc	SERENOA RE SILVER SA	EPENS W PALMETTO	
×	PSEUDOPHOEN BUCCANEER		2	45 GAL	YES	$\langle \cdot \rangle$	CHRYSOBAL	ANUS ICACO 'HORIZONTALIS'	,
3 ⁴⁴ -44 3 ⁴ + 3 ⁴ 3 ³ 3 ⁴ 0474 ⁴	SABAL PALMET SABAL PALM		13	12'-15' HT/CROOKED, FIELD GROWN	YES				
50000002 50 + 51 50000000	THRINAX RADIA FLORIDA THA		7	7'-12' HT, FIELD GROWN	YES			TOTAL SHRUBS: NATIVE SPECIES:	34 (I
		TOTAL PALMS: ATIVE SPECIES:	23 23 (100%)						

Trees				
SYMBOL	PLANT NAME	QTY.	DESCRIPTION	NATIVE
And the second s	COCCOLOBA DIVERSIFOLIA PIGEON PLUM	8	65 GAL	YES
$\left(\begin{array}{c} + \end{array}\right)$	COCCOLOBA UVIFERA SEAGRAPE	3	IOO GAL	YES
+	CONOCARPUS ERECTUS BUTTONWOOD	4	100+ GAL, FIELD GROWN	YES
\bigcirc	ILEX CASSINE DAHOON HOLLY TREE	4	25 GAL., IN POTS	YES
\odot	GUAIACUM SANCTUM LIGNUM VITAE	2	45 GAL	YES
$\left(\begin{array}{c} + \end{array}\right)$	JACQUINIA ARBOREA BRACELETWOOD	7	45 GAL	YES
<	MYRCIANTHES FRAGRANS SIMPSON STOPPER	6	6'-12' OA HT DOUBLE	YES
	TOTAL TREES: NATIVE SPECIES:	34 34 (100%)		







\bigcirc	PLANT NAME	QTY.	DESCRIPTION	NATIVE	 Dustin M. Mizell, MLA RLA #66666784 Dustin@environmentdesigngroup.c
\square	SERENOA REPENS SILVER SAW PALMETTO	29	25 GAL	YES	
$\langle \cdot \rangle$	CHRYSOBALANUS ICACO 'HORIZON HORIZONTAL COCOPLUM	ITALIS' 5	15 GAL	YES	
	TOTAL SHRUBS: NATIVE SPECIES:	34 34 (IOC)%)		A
	NACOUNC				idence ccaya n Beach
	PLANT NAME	QTY.	DESCRIPTION	NATIVE	
	AMBROSIA HISPIDA	500+	I GAL., 8" O.C.	YES	te J Via Of P
	AMBROSIA ERNODEA LITTORALIS BEACH CREEPER	500+	I GAL., 8" O.C.	YES	
	MIMOSA STRIGILLOSA SUNSHINE MIMOSA	500+	I GAL., 8" O.C.	YES	
	TOTAL SHRUBS: NATIVE SPECIES:	1500+ 1500 (100)%)		
MBOL/KEY	1 & Mulch plant name	QTY.	DESCRIPTION		
WN	DIAMOND ZOYSIA LAWN	AS NEEDED	SOD PALLETS		JOB NUMBER: # 23121.00 DRAWN BY: Allison Padilla
	SHREDDED EUCALYPTUS MULCH	AS NEEDED	MULCH ALL BEDS 3" MIN. DEPTH		DATE: 10.12.2023 12.04.2023
ANTING BED					
ANTING BED					

SYMBOL PLA	ANT NAME BROSIA HISPIDA AMBROSIA IODEA LITTORALIS BEACH CREEPER IOSA STRIGILLOSA SUNSHINE MIMOSA	ITALIS' 5 34 34 (1009) QTY. 500+ 500+ 500+	25 GAL 15 GAL 3) DESCRIPTION I GAL., 8" O.C. I GAL., 8" O.C. I GAL., 8" O.C.	YES YES	rivate Residence 12 Via Vizcaya wn of Palm Beach
CHRY SYMBOL PLA	TOTAL SHRUBS: NATIVE SPECIES: NATIVE SPECIES NATIVE SPECIES NATIVE SPECIES NT NAME	34 34 (1009 QTY. 500+ 500+	DESCRIPTION	NATIVE YES YES	vate Residence 2 Via Vizcaya n of Palm Beach
SYMBOL PLA	NATIVE SPECIES: COUCES ANT NAME BROSIA HISPIDA AMBROSIA IODEA LITTORALIS BEACH CREEPER IOSA STRIGILLOSA SUNSHINE MIMOSA	34 (100%) QTY. 500+ 500+	DESCRIPTION I GAL., 8" O.C. I GAL., 8" O.C.	YES	vate Residence 2 Via Vizcaya n of Palm Beach
	ANT NAME BROSIA HISPIDA AMBROSIA IODEA LITTORALIS BEACH CREEPER IOSA STRIGILLOSA SUNSHINE MIMOSA	500+	I GAL., 8" O.C. I GAL., 8" O.C.	YES	vate Residence 2 Via Vizcaya n of Palm Bea
SYMBOL PLA	ANT NAME BROSIA HISPIDA AMBROSIA IODEA LITTORALIS BEACH CREEPER IOSA STRIGILLOSA SUNSHINE MIMOSA	500+	I GAL., 8" O.C. I GAL., 8" O.C.	YES	vate Res 2 Via Viz 0 of Paly
	BROSIA HISPIDA AMBROSIA IODEA LITTORALIS BEACH CREEPER IOSA STRIGILLOSA SUNSHINE MIMOSA	500+	I GAL., 8" O.C. I GAL., 8" O.C.	YES	vate N N of V N Of V
	AMBROSIA IODEA LITTORALIS BEACH CREEPER IOSA STRIGILLOSA SUNSHINE MIMOSA	500+	I GAL., 8" O.C.	YES	$\circ Z \sim Cat$
	IODEA LITTORALIS BEACH CREEPER IOSA STRIGILLOSA SUNSHINE MIMOSA				
	IOSA STRIGILLOSA SUNSHINE MIMOSA	500+	I GAL., 8" O.C.	YES	z - z
					Δ΄ J
	TOTAL SHRUBS: NATIVE SPECIES:	1500+ 1500 (100%	3)		
					ıL
l awn 8	& Mulch				
		QTY.	DESCRIPTION		
AWN DIAN	MOND ZOYSIA LAWN	AS NEEDED	SOD PALLETS		JOB NUMBER: # 23121.00 L DRAWN BY: Allison Padilla
LANTING BED SHRE	EDDED EUCALYPTUS MULCH	AS NEEDED	MULCH ALL BEDS 3" MIN. DEPTH		DATE: 10.12.2023 12.04.2023
i		· ·			
					JHEET L3.
				ARC-23-153	
			Planting		64 sf.









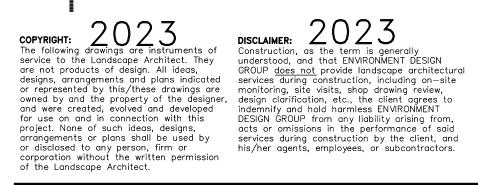


Front / East Elevation






North Elevation









DE/IG/I