





COPYRIGHT:

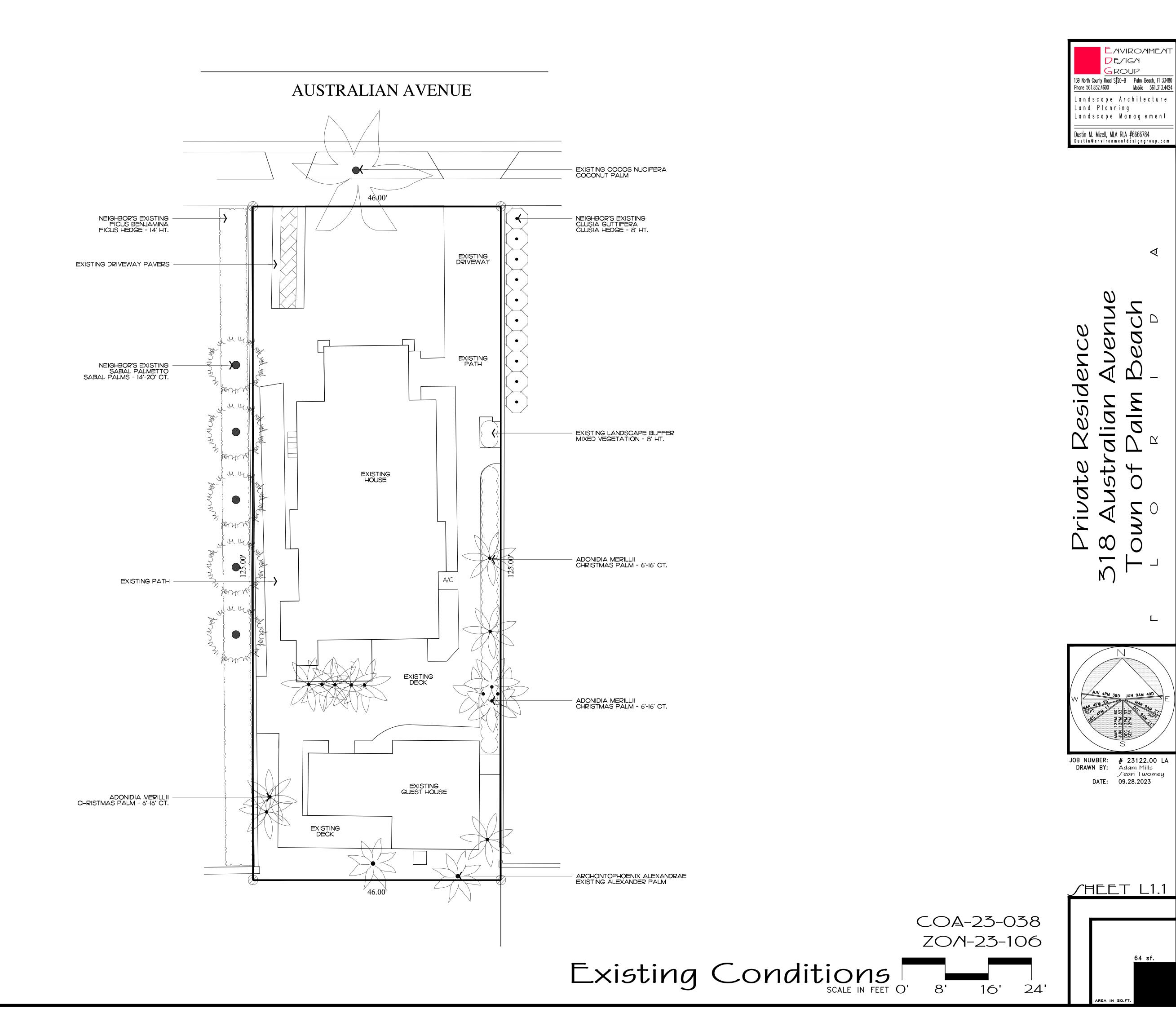
The following drawings are instruments of service to the Landscape Architect. They are not products of design. All ideas, designs, arrangements and plans indicated or represented by this/these drawings are owned by and the property of the designer, and were created, evolved and developed for use on and in connection with this project. None of such ideas, designs, arrangements or plans shall be used by or disclosed to any person, firm or corporation without the written permission of the Landscape Architect.

DISCLAIMER:

Construction, as the term is generally understood, and that ENVIRONMENT DESIGN GROUP does not provide landscape architectural services during construction, including on—site monitoring, site visits, shop drawing review, design clarification, etc., the client agrees to indemnify and hold harmless ENVIRONMENT DESIGN GROUP from any liability arising from, acts or omissions in the performance of said services during construction by the client, and his/her agents, employees, or subcontractors.

Aerial View

48 HOURS BEFORE DIGGING CALL TOLL FREE 1-800-432-4770



COPYRIGHT:

The following drawings are instruments of service to the Landscape Architect. They are not products of design. All ideas, designs, arrangements and plans indicated or represented by this/these drawings are owned by and the property of the designer, and were created, evolved and developed for use on and in connection with this project. None of such ideas, designs, arrangements or plans shall be used by or disclosed to any person, firm or corporation without the written permission of the Landscape Architect.

DISCLAIMER:

Construction, as the term is generally understood, and that ENVIRONMENT DESIGN GROUP does not provide landscape architectural services during construction, including on—site monitoring, site visits, shop drawing review, design clarification, etc., the client agrees to indemnify and hold harmless ENVIRONMENT DESIGN GROUP from any liability arising from, acts or omissions in the performance of said services during construction by the client, and his/her agents, employees, or subcontractors.

48 HOURS BEFORE DIGGING CALL TOLL FREE 1-800-432-4770

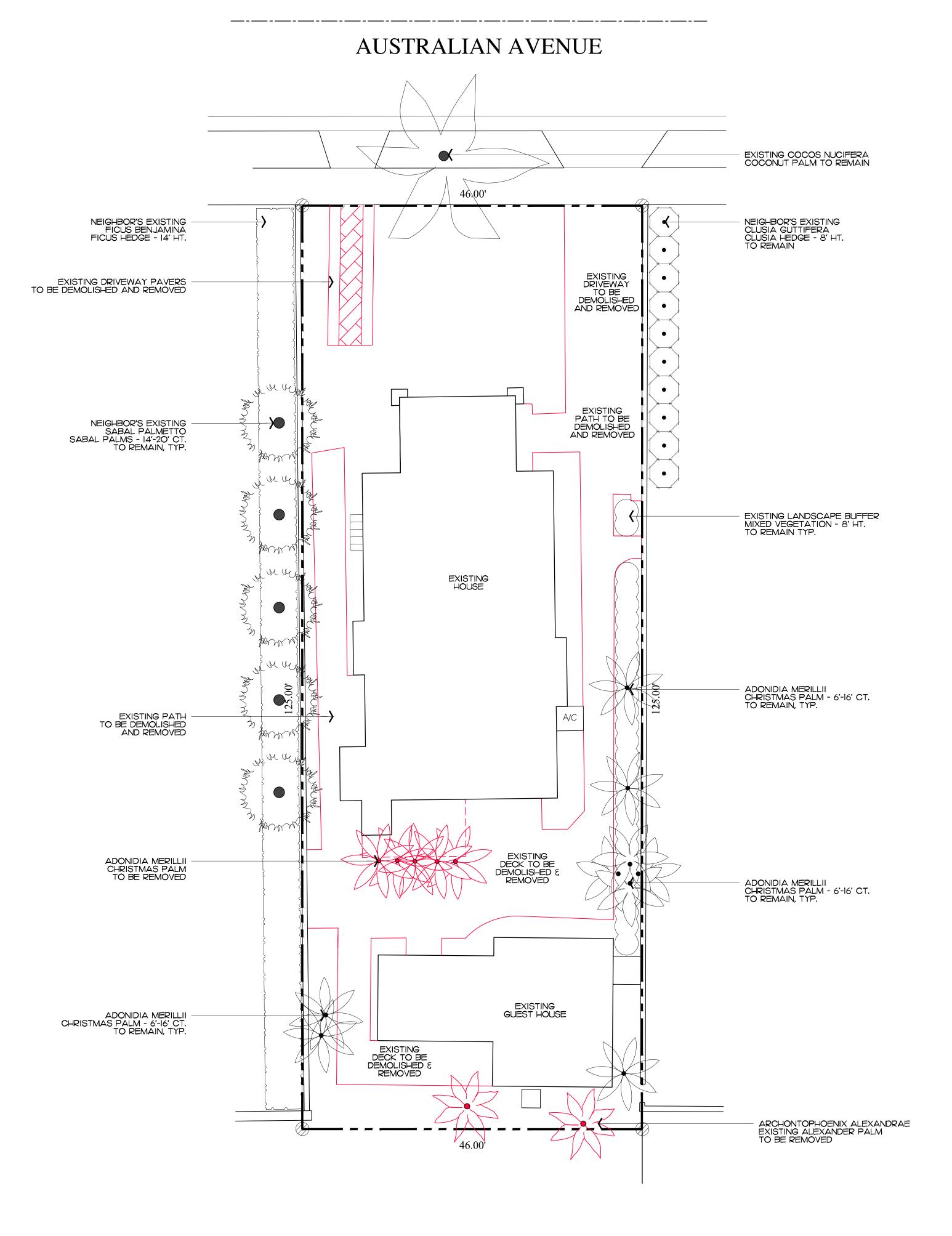
SUNSHINE STATE ONE CALL OF FLORIDA, INC.

EMVIROMMEM

DE/IG/I GROUP

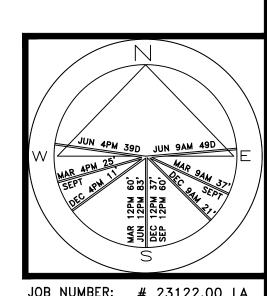
lian

7



DE/IG/I GROUP 139 North County Road S#20-B Palm Beach, FI 33480 Phone 561.832.4600 Mobile 561.313.4424 Landscape Architecture Land Planning Landscape Management Dustin M. Mizell, MLA RLA #6666784 Dustin@environmentdesigngroup.com

> Residence <u>.</u>Z 7



JOB NUMBER: # 23122.00 LA DRAWN BY: Adam Mills Sean Twomey DATE: 09.28.2023

∕HEET L2.0

COPYRIGHT:

The following drawings are instruments of service to the Landscape Architect. They are not products of design. All ideas, designs, arrangements and plans indicated or represented by this/these drawings are owned by and the property of the designer, and were created, evolved and developed for use on and in connection with this project. None of such ideas, designs, arrangements or plans shall be used by or disclosed to any person, firm or corporation without the written permission of the Landscape Architect.

DISCLAIMER:

Construction, as the term is generally understood, and that ENVIRONMENT DESIGN GROUP does not provide landscape architectural services during construction, including on—site monitoring, site visits, shop drawing review, design clarification, etc., the client agrees to indemnify and hold harmless ENVIRONMENT DESIGN GROUP from any liability arising from, acts or omissions in the performance of said services during construction by the client, and his/her agents, employees, or subcontractors.

48 HOURS BEFORE DIGGING CALL TOLL FREE 1-800-432-4770 SUNSHINE STATE ONE CALL OF FLORIDA, INC.

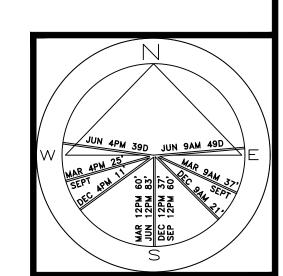
Demolition Plan Scale IN FEET O'

16'

COA-23-038

ZON-23-106

24'



JOB NUMBER: # 23122.00 LA DRAWN BY: Jean Twomey



COA-23-038 ZOM-23-106

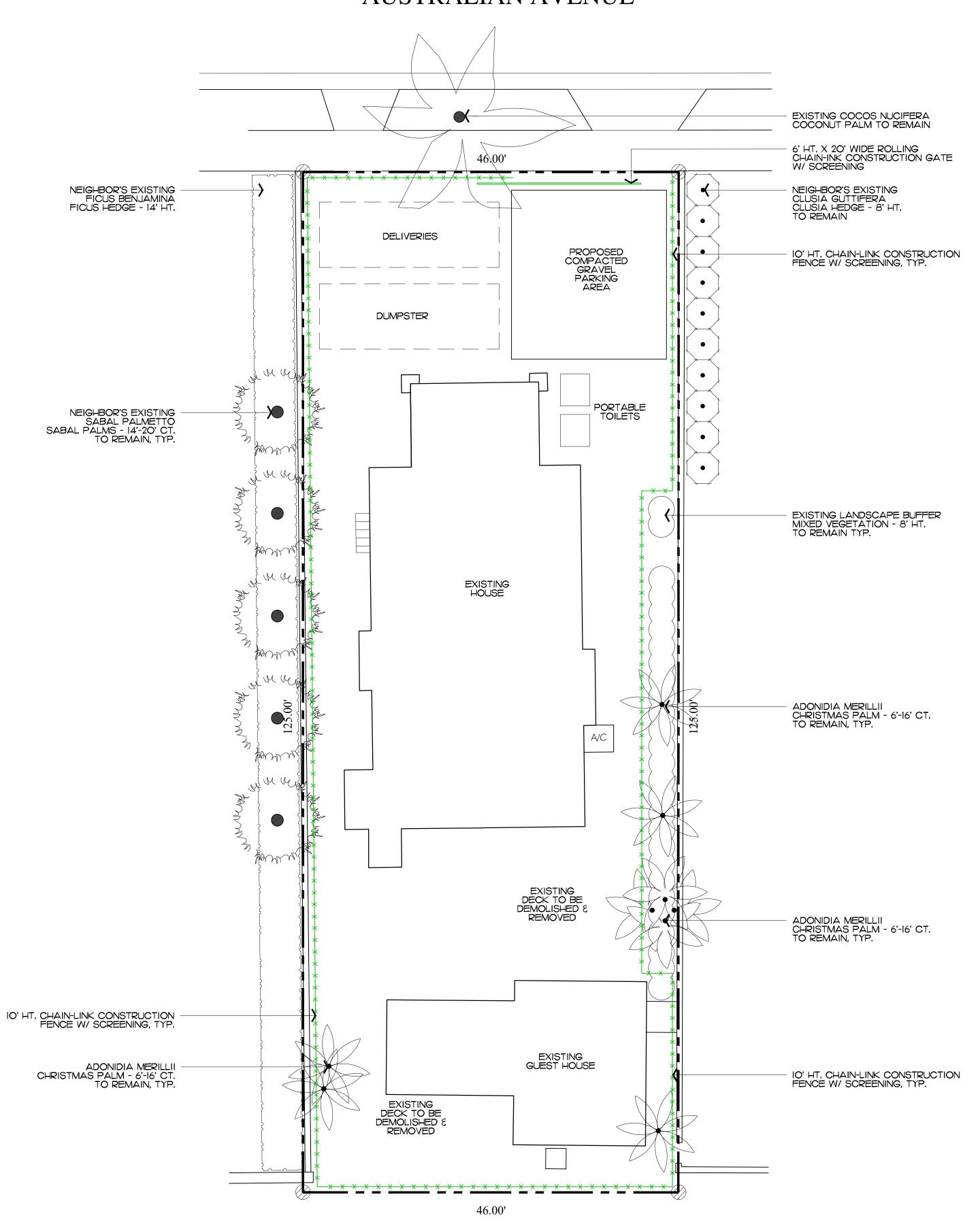
AUSTRALIAN AVENUE








Existing West Buffer









Existing East Buffer

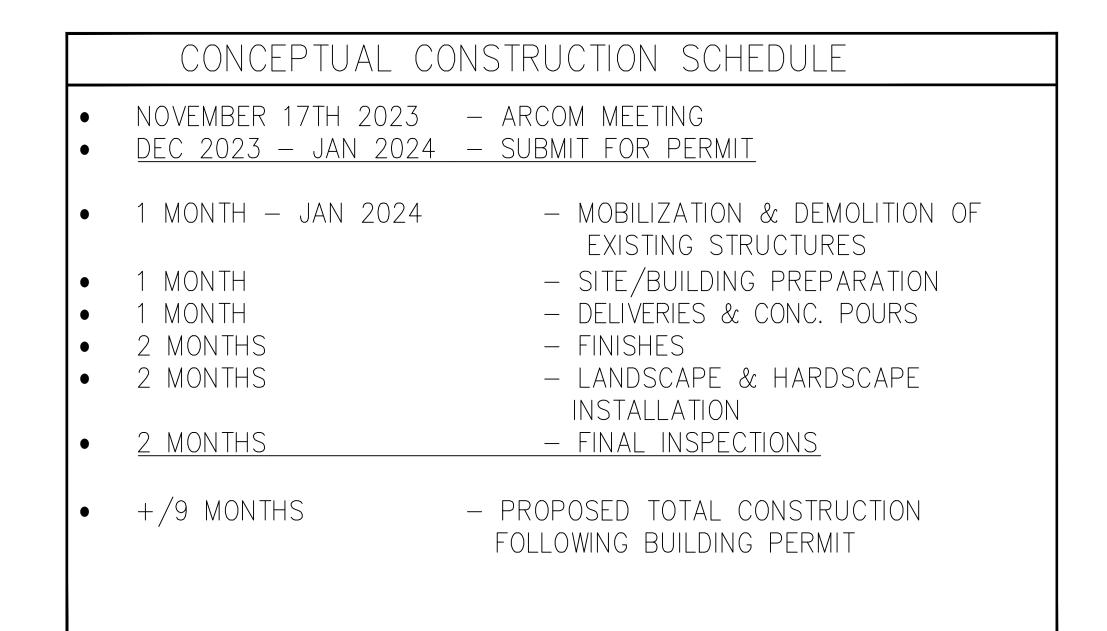
or disclosed to any person, firm or corporation without the written permission of the Landscape Architect.

COPYRIGHT:

The following drawings are instruments of service to the Landscape Architect. They are not products of design. All ideas, designs, arrangements and plans indicated or represented by this/these drawings are owned by and the property of the designer, and were created, evolved and developed for use on and in connection with this project. None of such ideas, designs, arrangements or plans shall be used by or disclosed to any person, firm or services during construction by the client, and his/her agents, employees, or subcontractors.

48 HOURS BEFORE DIGGING
CALL TOLL FREE 1-800-432-4770

Construction Staging & Screening Plan Scale IN FEET OF



PROPOSED TRUCK INGRESS / EGRESS ROUTES MAP

LARGEST TRUCK -> 10-15 DUMP TRUCKS FOR DEBRIS REMOVAL
TRAILER FOR EXCAVATOR / DEMOLITION
LANDSCAPE TRUCKS -> SOD IRRIGATION

NOTE: SEE SEPARATE "CONSTRUCTION STAGING PLAN" SHEET FOR INFORMATION ON LOCATIONS FOR PARKING, MATERIAL STORAGE, DELIVERIES, DUMPSTER, PORTABLE TOILETS, TIRE CLEANING AREA, SILT FENCE, ETC.

PROPOSED INGRESS TRUCK ROUTE

PROPOSED EGRESS TRUCK ROUTE

JOB NUMBER: # 23122.00 LA DRAWN BY: Jean Twomey DATE: 09.28.2023

/HEET L4.0

COA-23-038 ZOM-23-106 Truck Logistics Plan Scale IN FEET O' 16'

for use on and in connection with this project. None of such ideas, designs, arrangements or plans shall be used by or disclosed to any person, firm or corporation without the written permission of the Landscape Architect.

COPYRIGHT:

The following drawings are instruments of service to the Landscape Architect. They are not products of design. All ideas, designs, arrangements and plans indicated or represented by this/these drawings are owned by and the property of the designer, and were created, evolved and developed for use on and in connection with this

DISCLAIMER:

Construction, as the term is generally understood, and that ENVIRONMENT DESIGN
GROUP does not provide landscape architectural services during construction, including on—site monitoring, site visits, shop drawing review, design clarification, etc., the client agrees to indemnify and hold harmless ENVIRONMENT DESIGN GROUP from any liability grising from. DESIGN GROUP from any liability arising from, acts or omissions in the performance of said services during construction by the client, and his/her agents, employees, or subcontractors.

48 HOURS BEFORE DIGGING
CALL TOLL FREE *1-800-432-4770* SUNSHINE STATE ONE CALL OF FLORIDA, INC.

Residence 乙 7 7 ivate

E AVIROAMEA

DE/IG/I G ROUP

139 North County Road S#20-B Palm Beach, Fl 33480 Phone 561.832.4600 Mobile 561.313.4424

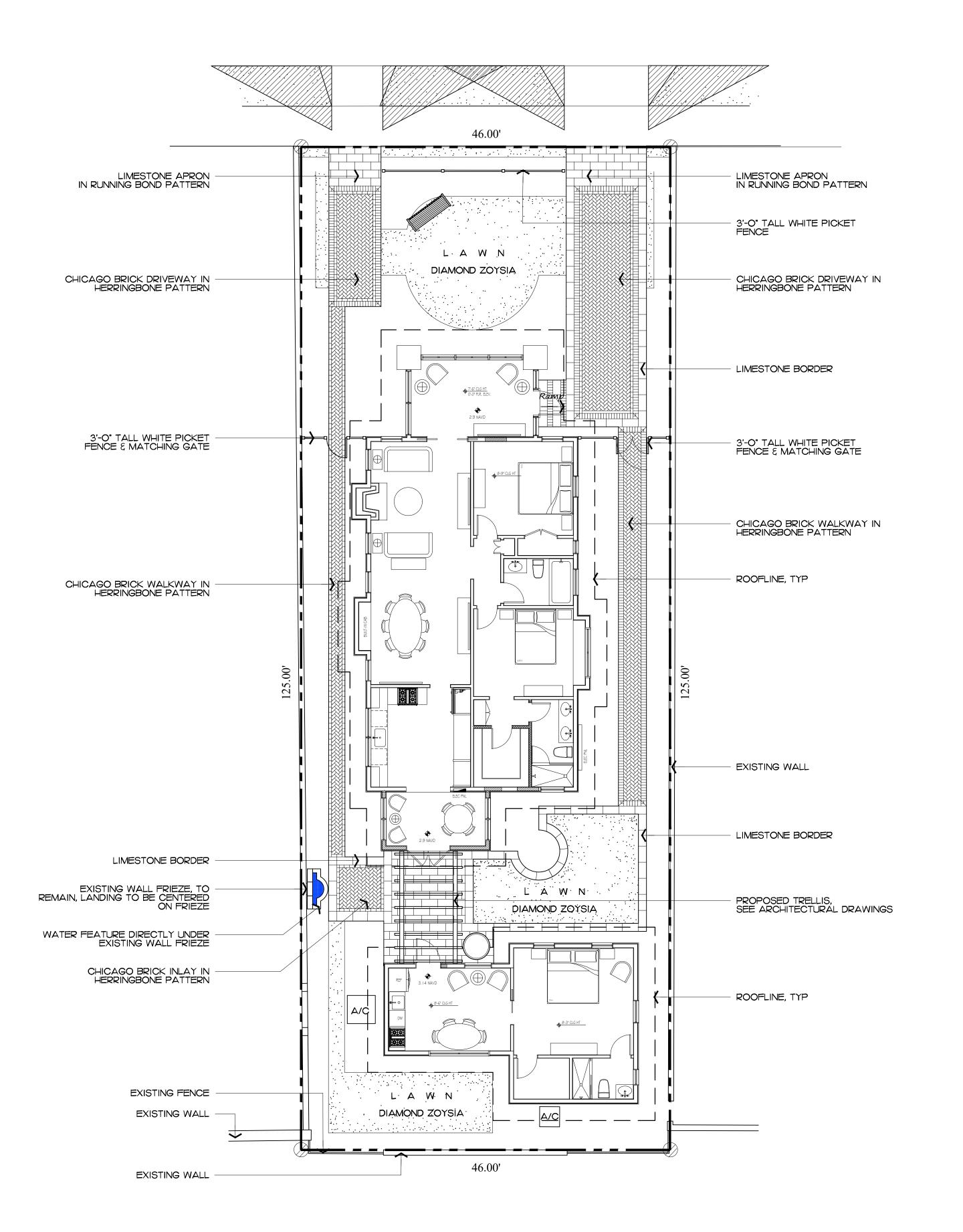
Landscape Architecture

Landscape Management

Dustin M. Mizell, MLA RLA #6666784 Dustin@environmentdesigngroup.com

Land Planning

AUSTRALIAN AVENUE





Residence <u>.</u>Z 7 7

ivate

JOB NUMBER: # 23122.00 LA DRAWN BY: Adam Mills

/HEET L5.0

COA-23-038 ZON-23-106

AREA IN SQ.FT.

16'

24'

Scale IN FEET O'

COPYRIGHT:

The following drawings are instruments of service to the Landscape Architect. They are not products of design. All ideas, designs, arrangements and plans indicated or represented by this/these drawings are owned by and the property of the designer, and were created, evolved and developed for use on and in connection with this project. None of such ideas, designs, arrangements or plans shall be used by or disclosed to any person, firm or corporation without the written permission of the Landscape Architect.

DISCLAIMER:

Construction, as the term is generally understood, and that ENVIRONMENT DESIGN GROUP does not provide landscape architectural services during construction, including on—site monitoring, site visits, shop drawing review, design clarification, etc., the client agrees to indemnify and hold harmless ENVIRONMENT DESIGN GROUP from any liability arising from, acts or omissions in the performance of said services during construction by the client, and his/her agents, employees, or subcontractors.

SUNSHINE STATE ONE CALL OF FLORIDA, INC.

48 HOURS BEFORE DIGGING CALL TOLL FREE 1-800-432-4770



/HEET L5.1

JOB NUMBER: # 23122.00 LA
DRAWN BY: Adam Mills
Sean Twomey

IMPERVIOUS AREA (HOUSE/STRUCTURE)

IMPERVIOUS AREA (HARDSCAPE)

PERVIOUS AREA / OPEN SPACE

IMPERVIOUS AREA / WATER FEATURE

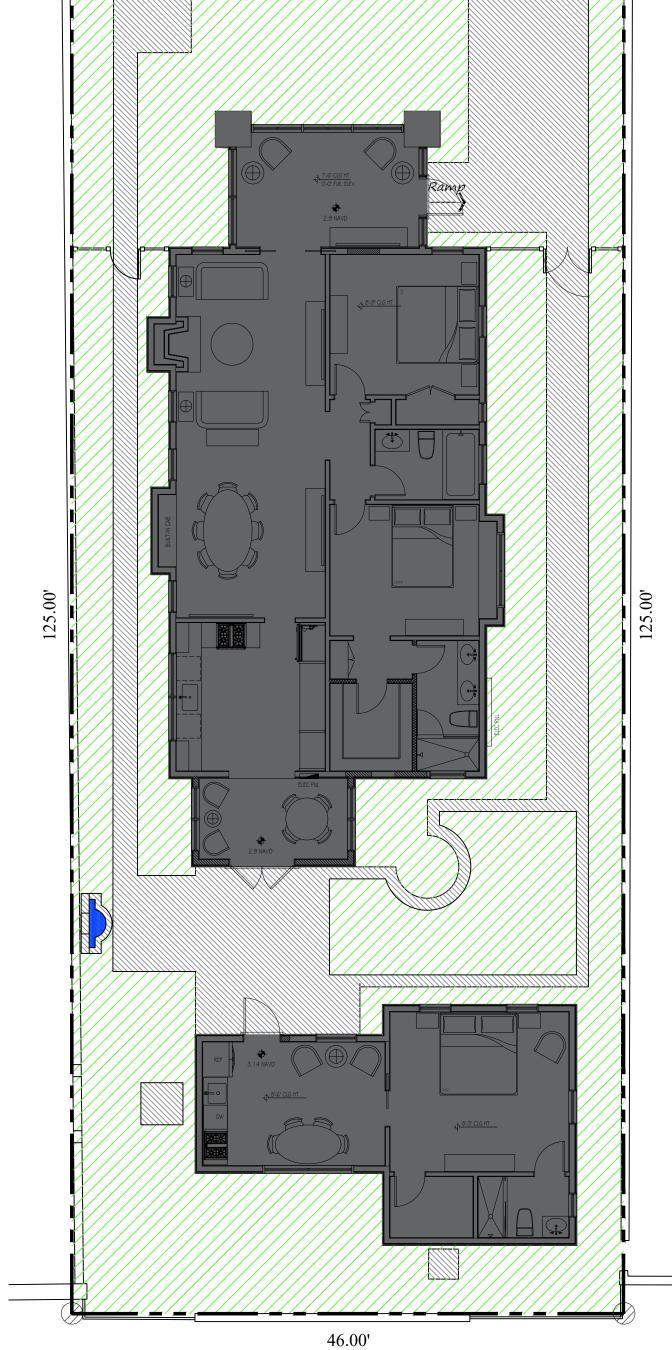
Legend



Site Data Requirements

J TO DOLLA REGIANTEMENTS								
DESCRIPTION	REQUIRED		EXISTING		PROPOSED			
LOT ZONE	R-C - LOW DENSITY	RESIDENTIAL	R-C - LOW DENSITY RESIDENTIAL		R-C - LOW DENSITY RESIDENTIAL			
LOT AREA			5,745.48 S.F.		5,745.48 S.F.			
OPEN / PERMEABLE SPACE	MINIMUM 45%	2,587.5 S.F.	34.76%	1,998.93 S.F.	45.80%	2,631.55 S.F.		
FRONT YARD LANDSCAPE	MINIMUM 40% OF FRONT YARD	460 S.F.	67.3%	774 S.F.	66%	759 S.F.		
PERIMETER LANDSCAPE WITHIN 10' OF PROPERTY LINE	MINIMUM 50% OF REQ'D OPEN SPACE	1,293.75 S.F.	52.1%	1,350 S.F.	64.4%	1,667 S.F.		

Existing Site Plan



Proposed Site Plan

COPYRIGHT:

The following drawings are instruments of service to the Landscape Architect. They are not products of design. All ideas, designs, arrangements and plans indicated or represented by this/these drawings are owned by and the property of the designer, and were created, evolved and developed for use on and in connection with this project. None of such ideas, designs, arrangements or plans shall be used by or disclosed to any person, firm or corporation without the written permission of the Landscape Architect.

DISCLAIMER:

Construction, as the term is generally understood, and that ENVIRONMENT DESIGN GROUP does not provide landscape architectural services during construction, including on—site monitoring, site visits, shop drawing review, design clarification, etc., the client agrees to indemnify and hold harmless ENVIRONMENT DESIGN GROUP from any liability arising from, acts or omissions in the performance of said services during construction by the client, and his/her agents, employees, or subcontractors.

48 HOURS BEFORE DIGGING CALL TOLL FREE 1-800-432-4770

COA-23-038 ZOM-23-106 Landscape Open Space Calculations Scale IN FEET O'

AUSTRALIAN AVENUE EXISTING COCOS NUCIFERA COCONUT PALM EXISTING, TO REMAIN * (20) CHRYSOBALANUS ICACO 'HORIZONTAL' * HORIZONTAL COCOPLUM 3 GAL, 18" OC * (40) MUHLENBERGIA CAPILLARIS * MUHLY GRASS 3 GAL, 18" OC * (28) ILEX VOMITORIA 'SCHILLING'S DWARF' * SCHILLING'S DWARF HOLLY 3 GAL, 12" OC * (1) QUERCUS VIRGINIANA * LIVE OAK TREE 16' X 16', SPECIMEN, CHARACTER TRUNK * (1) ILEX VOMITORIA 'SCHILLING'S DWARF' * SCHILLING'S DWARF HOLLY 3' X 3' SPHERE * (120) SALVIA MISELLA * TROPICAL SAGE 4" LINERS, 6" OC (8) BEGONIA ODORATA 'ALBA' WHITE ANGELWING BEGONIA 3 GAL, 24" OC * (3) SABAL PALMETTO * CABBAGE PALM * (2) ILEX VOMITORIA 'SCHILLING'S DWARF' *
SCHILLING'S DWARF HOLLY
2' X 2' SPHERE WITH BOOTS, SEE PLAN FOR HEIGHTS * (1) ILEX VOMITORIA 'SCHILLING'S DWARF' * SCHILLING'S DWARF HOLLY 3' X 3' SPHERE * (5) PSYCHOTRIA NERVOSA * WILD COFFEE 3 GAL, 30" OC * (14) PSYCHOTRIA NERVOSA * WILD COFFEE 3 GAL, 30" OC * (I2) MYRCIANTHES FRAGRANS * SIMPSON STOPPER 8' OA * (I) GUAIACUM SANCTUM * LIGNUM VITAE * (2) ILEX VOMITORIA 'SCHILLING'S DWARF' * SCHILLING'S DWARF HOLLY (1) 3' X 3' SPHERE, (1) 2' X 2' SPHERE * (28) CHRYSOBALANUS ICACO 'HORIZONTAL' * HORIZONTAL COCOPLUM 3 GAL, 18" OC * (20) NEPHROLEPIS BISERRATA * (3) PIMENTA RACEMOSA BAY RUM MACHO FERN 3 GAL, 24" OC IO' OA * (120) PEPEROMIA OBTUSIFOLIA * BABY RUBBER PLANT I GAL, 12" OC EXISTING LANDSCAPE BUFFER TO REMAIN * (6) ZAMIA INTEGRIFOLIA * COONTIE 3 GAL, 18" OC * (7) ILEX VOMITORIA 'SCHILLING'S DWARF' * SCHILLING'S DWARF HOLLY 2' X 2' SPHERE (8) PIMENTA RACEMOSA (3) CLERODENDRUM THOMSONIAE BLEEDING HEART VINE 15 GAL, TRELLIS * (1) ILEX VOMITORIA 'SCHILLING'S DWARF' * SCHILLING'S DWARF HOLLY 3' X 3' SPHERE EXISTING ADONIDIA MERILLII CHRISTMAS PALM TO REMAIN * (I2O) SALVIA MISELLA * TROPICAL SAGE 4" LINERS, 6" OC * (22) CHRYSOBALANUS ICACO 'HORIZONTAL' *
HORIZONTAL COCOPLUM
3 GAL, 18" OC
- * (4) ZAMIA INTEGRIFOLIA * COONTIE 3 GAL, 18" OC * (21) MYRCIANTHES FRAGRANS * SIMPSON STOPPER EXISTING ADONIDIA MERILLII CHRISTMAS PALM TO REMAIN - (7) HIBISCUS 'WHITE' WHITE HIBISCUS 3 GAL, 18" OC * (2) SKYBLUE CLUSTER VINE * KEY WEST MORNING BIGGEST AVAILABLE - (I) DYPSIS LEPTOCHEILOS TEDDY BEAR PALM I2' CT, TRIPLE * (2) ILEX VOMITORIA 'SCHILLING'S DWARF' * SCHILLING'S DWARF HOLLY 2' X 2' SPHERE * (22) PEPEROMIA OBTUSIFOLIA * BABY RUBBER PLANT I GAL, I2" OC (20) ANNUALS SEASONAL COLOR I GAL, 12" OC DIAMOND ZOYSIA * (15) CHRYSOBALANUS ICACO 'HORIZONTAL' * HORIZONTAL COCOPLUM 3 GAL, 18" OC * (1) SERENOA REPENS * SAW PALMETTO * (25) PEPEROMIA OBTUSIFOLIA * BABY RUBBER PLANT POTTERY WITH SMALL TREE TBD/SEASONAL COLOR I GAL, 12" OC (3) PIMENTA RACEMOSA * (6) MYRCIANTHES FRAGRANS * SIMPSON STOPPER IO' OA - * (12) MYRCIANTHES FRAGRANS * SIMPSON STOPPER 8' OA * (IO) CHRYSOBALANUS ICACO 'HORIZONTAL' * HORIZONTAL COCOPLUM 3 GAL, 18" OC EXISTING ADONIDIA MERILLII CHRISTMAS PALM TO REMAIN * (20) PSYCHOTRIA NERVOSA * WILD COFFEE 3 GAL, 30" OC - * (9) COCCOLOBA DIVERSIFOLIA * PIGEON PLUM IO'-12' OA, MATCHING

DE/IG/I ROUP 139 North County Road S#20-B Palm Beach, Fl 33481 Phone 561.832.4600 Mobile 561.313.4424 Landscape Architecture Land Planning Landscape Management Dustin M. Mizell, MLA RLA #6666784 Dustin@environmentdesigngroup.com

> Si 0 • 7

7

JOB NUMBER: # 23122.00 LA DRAWN BY: Adam Mills DATE: 09.28.2023 10.12.2023

SHEET L6.0

AREA IN SQ.FT.

64 sf.

COPYRIGHT:

The following drawings are instruments of service to the Landscape Architect. They are not products of design. All ideas, designs, arrangements and plans indicated or represented by this/these drawings are owned by and the property of the designer, and were created, evolved and developed for use on and in connection with this for use on and in connection with this project. None of such ideas, designs, arrangements or plans shall be used by or disclosed to any person, firm or services during construction by the client, and his/her agents, employees, or subcontractors. or disclosed to any person, firm or corporation without the written permission of the Landscape Architect.

48 HOURS BEFORE DIGGING
CALL TOLL FREE *1-800-432-4770* SUNSHINE STATE ONE CALL OF FLORIDA, INC.

COA-23-038 ZON-23-106 Landscape Plan Scale IN FEET O' 16' 24'

Trees

SYMBOL	PLANT NAME		QTY.	DESCRIPTION	NATIVE
\$ + \dots	COCCOLOBA DIVERSIFOLIA PIGEON PLUM		9	10'-12' MATCHING	YES
(+)	QUERCUS VIRGINIANA LIVE OAK		I	16' X 16' SPECIMEN, CHARACTER TRUNK	YES
\$ + \$	GUAIACUM SANCTUM LIGNUM VITAE		I	10' OA.	YES
		TOTAL TREES: NATIVE SPECIES:	 (100%)		

Palms

SYMBOL	PLANT NAME		QTY.	DESCRIPTION	NATIVE
A HOLE WAS A STATE OF THE STATE	SABAL PALMETTO CABBAGE PALM		 	12' CT. 14' CT. 16' CT.	YES
#	DYPSIS LEPTOCHEILOS TEDDY BEAR PALM		1	12' CT., TRIPLE	NO
		AL TREES: E SPECIES:	4 3 (75%)		

Lawn & Mulch

SYMBOL/KEY	PLANT NAME	QTY.	DESCRIPTION
LAWN	DIAMOND ZOYSIA LAWN	AS NEEDED	SOD PALLETS
PLANTING BED	SHREDDED EUCALYPTUS MULCH	AS NEEDED	MULCH ALL BEDS 3" MIN. DEPTH

Shrubs & Vines

SYMBOL/KEY	PLANT NAME	QTY.	DESCRIPTION	NATIVE
	BEGONIA ODORATA 'ALBA' WHITE ANGELWING BEGONIA	8	3 GAL 24" OC	NO
	CHRYSOBALANUS ICACO HORIZONTAL GREEN COCOPLUM	95	3 GAL 18" OC	YES
	CLERODENDRON THOMSONIAE BLEEDING HEART VINE	3	I5 GAL., TRELLIS	NO
	HIBISCUS 'WHITE' WHITE HIBISCUS SHRUB	7	3 GAL., 18" OC	NO
	ILEX VOMITORIA SCHILLINGS DWARF HOLLY	12 4 28	2' X 2' SPHERE 3' X 3' SPHERE 3 GAL., 12" O.C.	YES
	MUHLENBERGIA CAPILLARIS MUHLY GRASS	40	3 GAL., 18" O.C.	YES
{ + }	MYRCIANTHES FRAGRANS SIMPSON STOPPER	51	8' OA.	YES
	NEPHROLEPSIS BISERATTA MACHO FERN	20	3 GAL., 24" O.C.	YES
+	PIMENTA RACEMOSA BAY RUM	14	10' OA.	NO
	PSYCHOTRIA NERVOSA WILD COFFEE	39	3 GAL 30" OC	YES
	SERENOA REPENS SAW PALMETTO	1	25 GAL.	YES
	SKYBLUE CLUSTER VINE KEY WEST MORNING	2	3 GAL 12" OC	YES
	ZAMIA INTEGRIFOLIA COONTIE	10	7 GAL 30" OC	YES

TOTAL: NATIVE SPECIES: 302 (90.41%)

Groundcovers

SYMBOL/KEY	PLANT NAME		QTY.	DESCRIPTION	NATIVE
	ANNUALS SEASON	ANNUALS SEASONAL COLOR		1 GAL., 12" O.C.	NO
	PEPEROMIA OBTUSIFOLIA BABY RUBBER PLANT		167	I GAL., 12" O.C.	YES
	SALVIA MISELLA TROPICAL SAGE		240	4" LINERS, 6" O.C.	YES
	•	TOTAL: NATIVE SPECIES:	427 407/(95.32%)		

DE/IGN Landscape Architecture Land Planning Landscape Management Dustin M. Mizell, MLA RLA #6666784 Dustin@environmentdesigngroup.com

JOB NUMBER: # 23122.00 LA
DRAWN BY: Jean Twomey
Adam Mills

SHEET L6.1

COA-23-038 ZON-23-106

Planting schedule

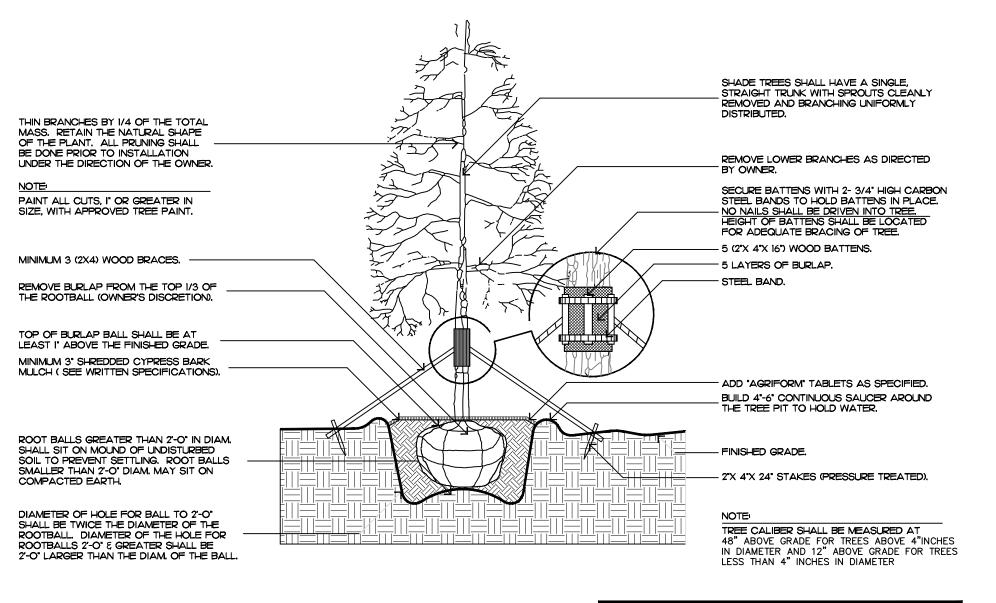
COPYRIGHT:

The following drawings are instruments of service to the Landscape Architect. They are not products of design. All ideas, designs, arrangements and plans indicated or represented by this/these drawings are owned by and the property of the designer, and were created, evolved and developed for use on and in connection with this project. None of such ideas, designs, arrangements or plans shall be used by or disclosed to any person, firm or corporation without the written permission of the Landscape Architect.

DISCLAIMER:

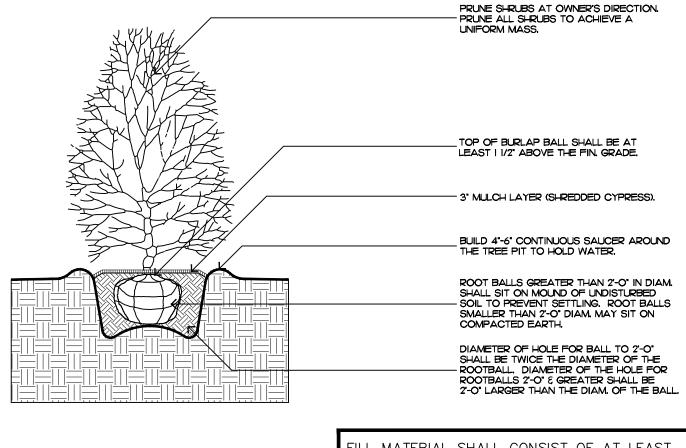
Construction, as the term is generally understood, and that ENVIRONMENT DESIGN GROUP does not provide landscape architectural services during construction, including on—site monitoring, site visits, shop drawing review, design clarification, etc., the client agrees to indemnify and hold harmless ENVIRONMENT DESIGN GROUP from any liability arising from, acts or omissions in the performance of said services during construction by the client, and his/her agents, employees, or subcontractors.

48 HOURS BEFORE DIGGING CALL TOLL FREE 1-800-432-4770 SUNSHINE STATE ONE CALL OF FLORIDA, INC.



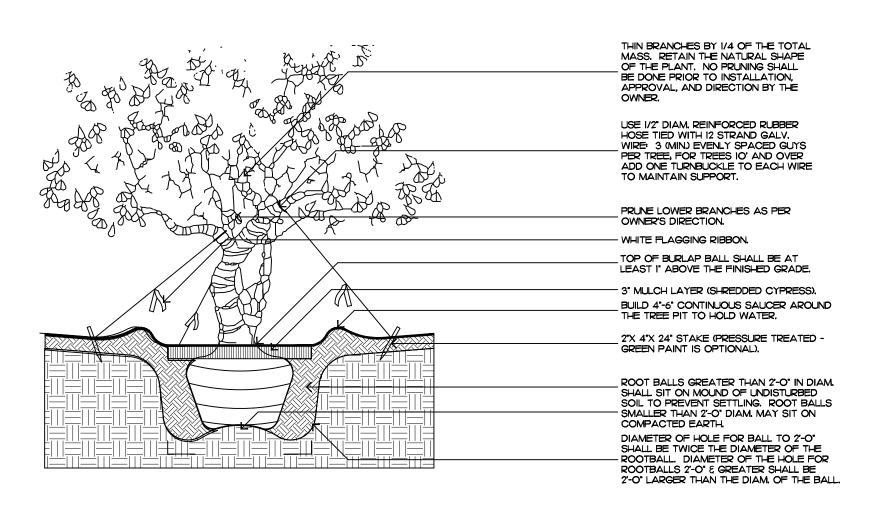
tree planting

L MATERIAL SHALL CONSIST OF AT LEAST /3 NATIVE SOIL FROM THE HOLE DUG FOR THE PLANT. SEE SPECIFICATIONS FOR BACKFILL MIXTURE.



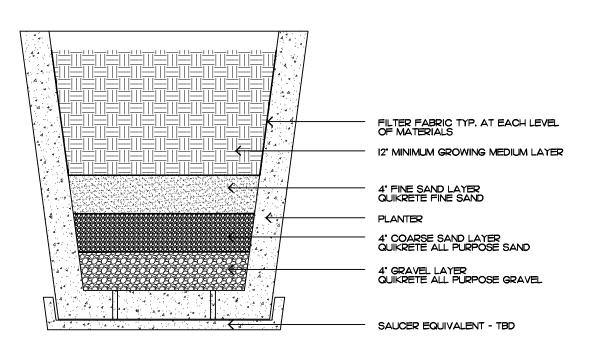
shrub planting

MATERIAL SHALL CONSIST OF AT LEAST /3 NATIVE SOIL FROM THE HOLE DUG FOR THE PLANT. SEE SPECIFICATIONS FOR BACKFILL MIXTURE.



FILL MATERIAL SHALL CONSIST OF AT LEAST 1/3 NATIVE SOIL FROM THE HOLE DUG FOR THE PLANT. SEE SPECIFICATIONS FOR BACKFILL MIXTURE.

irregular and multi-stem tree

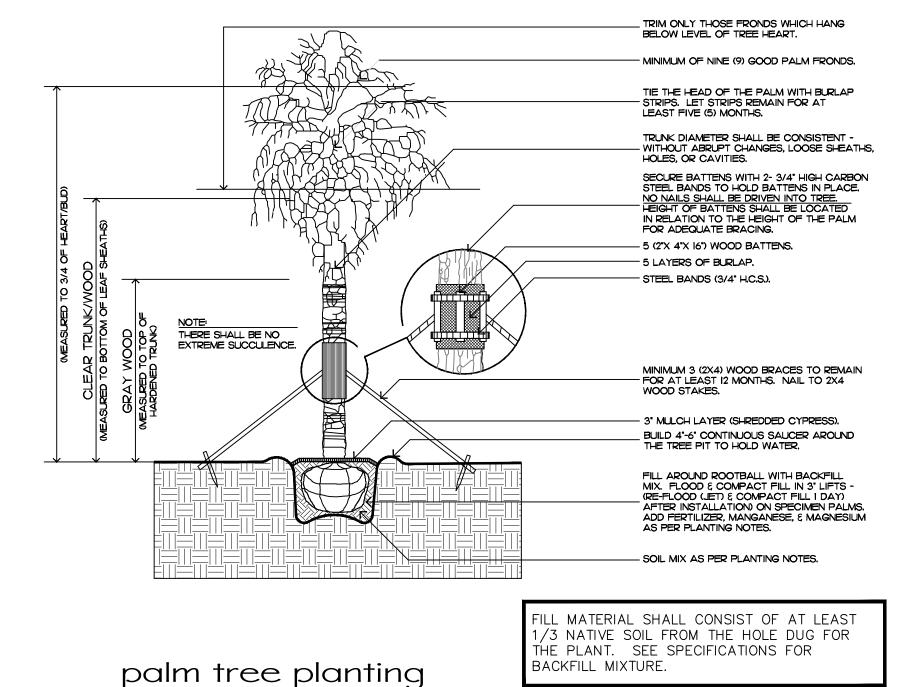


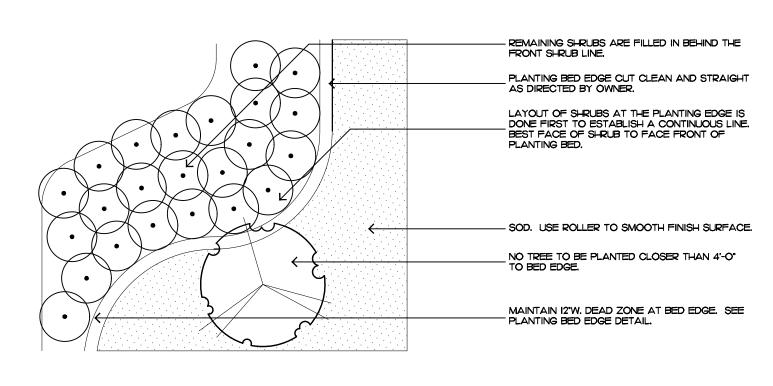
Typical Planter Sediment Filtration Detail

for use on and in connection with this project. None of such ideas, designs, arrangements or plans shall be used by corporation without the written permission

are not products of design. All ideas, designs, arrangements and plans indicated or represented by this/these drawings are owned by and the property of the designer, and were created, evolved and developed and were created, evolved and developed and deve DESIGN GROUP from any liability arising from, acts or omissions in the performance of said services during construction by the client, and his/her agents, employees, or subcontractors.

48 HOURS BEFORE DIGGING CALL TOLL FREE 1-800-432-4770 SUNSHINE STATE ONE CALL OF FLORIDA, INC.





shrub & ground cover layout

Planting Motes

COMMERCIAL FERTILIZER:

FERTILIZER SHALL BE COMPLETELY ORGANIC, IT SHALL BE UNIFORM IN COMPOSITION, DRY AND FREE FLOWING. THIS FERTILIZER SHALL BE DELIVERED TO THE SITE IN THE ORIGINAL UNOPENED BAGS, EACH BEARING THE MANUFACTURER'S STATEMENT OF ANALYSIS, AND SHALL MEET THE FOLLOWING REQUIREMENTS:

SIX PERCENT (6%) PHOSPHOROUS

SIX PERCENT (6%) POTASSIUM

FERTILIZER SHALL BE APPLIED TO ALL SHRUBS (1/3 LB. PER 3 GAL. POT, 1/4 LB. PER 1 GAL. POT) AND GROUNDCOVER. THE SAME FERTILIZER MIXTURE SHALL BE USED ON SOD AT A RATE OF 15 LBS, PER 1000 SQUARE FEET. A FOURTEEN PERCENT (14%) NITROGEN, FOURTEEN PERCENT (14%) PHOSPHOROUS AND FOURTEEN PERCENT (14%) POTASSIUM IS REQUIRED ON ALL TREES AND SHRUBS OVER 5'-O" IN HEIGHT (1/2 LB, PER 5'-O" OF SPREAD), AGRIFORM TABLETS WITH TWENTY PERCENT (20%) NITROGEN, TEN PERCENT (10%) PHOSPHOROUS, FIVE PERCENT (5%) POTASSIUM IN 21 GRAM SIZES SHALL BE APPLIED ALONG WITH THE FERTILIZER PROCESS (I WITH I GAL. PLANTS, 2 WITH 3 GAL. PLANTS AND 2 TABLETS PER I" OF TREE TRUNK CALIPER), BACK FILL HALFWAY UP THE ROOT BALL, PLACE ABOUT ONE INCH (I") FROM ROOT TIPS. MAGNESIUM SULFATE SHALL BE APPLIED TO ALL PALMS AT INSTALLATION AT A RATE OF 1/2 LB. PER INCH OF TRUNK CALIPER. MANGANESE SHALL BE APPLIED AT THE SAME RATE.

MULCH:

MULCH MATERIAL SHALL BE SHREDDED CYPRESS MULCH OR APPROVED EQUAL, MOISTENED AT THE TIME OF APPLICATION TO PREVENT WIND DISPLACEMENT. MULCH SHALL BE APPLIED TO A MINIMUM 3" DEPTH

SOD:

THE SOD SHALL BE FREE FROM WEEDS, FUNGUS, INSECTS AND DISEASES OF ANY KIND, CLEAN, STRONGLY ROOTED, UNIFORMLY SIZED STRIPS, MACHINE STRIPPED NOT MORE THAN TWENTY-FOUR (24) HOURS PRIOR TO LAYING.

JUBSTITUTIONS:

NO SUBSTITUTION OF PLANT MATERIAL TYPES OR SIZES WILL BE ALLOWED WITHOUT WRITTEN AUTHORIZATION FROM THE OWNER. CONTAINER GROWN MATERIAL WILL NOT BE ACCEPTED AS SUBSTITUTE FOR BEB MATERIAL UNLESS PREVIOUSLY APPROVED. INTENDED SUBSTITUTIONS SHALL BE SPELLED OUT IN BID.

MEA/UREMENT/:

HEIGHT SHALL BE MEASURED FROM GROUND TO THE AVERAGE BRANCH HEIGHT OF CANOPY. SPREAD SHALL BE MEASURED TO THE END OF THE BRANCHING EQUALLY

AROUND THE CROWN FROM THE CENTER OF THE TRUNK. MEASUREMENTS ARE NOT TO INCLUDE ANY TERMINAL GROWTH. SINGLE TRUNK TREES SHALL BE FREE OF "V" CROTCHES THAT COULD BE POINTS OF WEAK LIMB STRUCTURE OR DISEASE INFESTATION.

HEIGHT SHALL BE MEASURED FROM THE GROUND TO THE AVERAGE POINT WHERE MATURE PLANT GROWTH STOPS. SPREAD SHALL BE MEASURED TO THE END OF

BRANCHING EQUALLY AROUND THE SHRUB MASS. MEASUREMENT AREA NOT TO INCLUDE ANY TERMINAL GROWTH.

CLEAR TRUNK (C.T.) - SHALL BE MEASURED FROM THE GROUND AT TIME OF INSTALLATION

TO THE POINT WHERE THE MATURE AGED TRUNK JOINS THE IMMATURE OR GREEN PORTION

OVERALL HEIGHT (O,A.) - SHALL BE MEASURED FROM THE GROUND AT THE TIME OF INSTALLATION TO THE AVERAGE FROND HEIGHT.

PALMS WITH MARRED OR BURNED TRUNKS WILL NOT BE ACCEPTED.

PLANTING JOIL AND BACKFILL:

PLANTING SOIL FOR USE IN PREPARING BACKFILL FOR PLANT PITS SHALL BE A FERTILE, FRIABLE AND NATURAL TOPSOIL, WITHOUT MIXTURE OF SUBSOIL MATERIALS, AND SHALL BE FREE FROM HEAVY CLAY STONES, LIME, LUMPS, SHELLS, PLANTS, ROOTS OR OTHER FOREIGN MATERIALS, WEEDS, OR NOXIOUS GRASSES (SUCH AS BERMUDA OR NUT GRASS). IT SHALL NOT CONTAIN TOXIC SUBSTANCES WHICH MAY BE HARMFUL TO THE PLANT GROWTH.

BACKFILL FOR SOD AREAS SHALL BE SUBJECT TO LESSER STANDARDS AT THE DISCRETION AND DECISION OF THE OWNER.

EXISTING TOPSOIL SHALL BE USED IN ALL PLANT MATERIAL PITS EXCEPT SABAL PALMS WHERE THE SOIL SHALL CONSIST OF CLEAN SAND.

PLANTING SOIL FOR USE IN BEDS FOR ANNUALS AND/OR PERENNIALS SHALL CONTAIN ONE-THIRD (1/3) POTTING SOIL OR A BLENDED TOPSOIL, TILL INTO TOP 10" - 12" OF SOIL WITH A TIME-RELEASE FERTILIZER.

PLANT MATERIALS:

PALMS, TREES, SHRUBS, GROUNDCOVERS AND VINES

PLANT SPECIES AND SIZE SHALL CONFORM TO THOSE INDICATED ON THE DRAWINGS. NOMENCLATURE SHALL CONFORM TO "STANDARDIZED PLANT NAMES", 1942 EDITION. ALL NURSERY STOCK SHALL BE IN ACCORDANCE WITH "GRADES AND STANDARDS FOR NURSERY PLANTS PARTS I & II", LATEST EDITION PUBLISHED BY THE FLORIDA DEPARTMENT OF AGRICULTURE AND CONSUMER SERVICES. UNLESS SPECIFIED OTHERWISE, ALL PLANTS SHALL BE FLORIDA GRADE NUMBER I OR BETTER AS DETERMINED BY THE FLORIDA DIVISION OF PLANT INDUSTRY. SPECIMEN MEANS AN EXCEPTIONALLY HEAVY, SYMMETRICAL TIGHTLY KNIT PLANT, SO TRAINED OR FAVORED IN ITS DEVELOPMENT THAT FIRST APPEARANCE IS UNQUESTIONABLE AND OUTSTANDINGLY SUPERIOR IN FORM, NUMBER OF BRANCHES, COMPACTNESS AND SYMMETRY. ALL PLANTS SHALL BE FRESHLY DUG, SOUND, HEALTHY, VIGOROUS, WELL BRANCHED AND FREE OF DISEASE AND INSECT EGGS AND LARVAE AND SHALL HAVE ADEQUATE ROOT SYSTEMS. TREES FOR PLANTING ROWS SHALL BE UNIFORM IN SIZE AND SHAPE. ALL MATERIALS SHALL BE SUBJECT TO APPROVAL BY THE OWNER. WHERE REQUIREMENTS ARE OMITTED FROM THE PLANT LIST, THE PLANTS FURNISHED SHALL BE NORMAL FOR THE VARIETY AND FLORIDA NUMBER I. PLANTS SHALL BE PRUNED PRIOR TO DELIVERY ONLY UPON THE APPROVAL OF THE OWNER.

CONTAINER GROWN / TOCK:

ALL CONTAINER GROWN MATERIAL SHALL BE HEALTHY, VIGOROUS, WELL-ROOTED PLANTS AND ESTABLISHED IN THE CONTAINER IN WHICH THEY ARE SOLD. THE PLANTS SHALL HAVE TOPS OF GOOD QUALITY AND BE IN A HEALTHY GROWING CONDITION.

AN ESTABLISHED CONTAINER GROWN PLANT SHALL BE TRANSPLANTED INTO A CONTAINER AND GROWN IN THAT CONTAINER SUFFICIENTLY LONG ENOUGH FOR THE NEW FIBROUS ROOTS TO HAVE DEVELOPED SO THAT THE ROOT MASS WILL RETAIN ITS SHAPE AND HOLD TOGETHER WHEN REMOVED FROM THE

WARRAMTY:

WARRANTY PLANTS, SHRUBS AND GROUNDCOVERS FOR A PERIOD OF NINETY (90) DAYS: TREES ξ PALMS FOR ONE YEAR (1) AGAINST UNHEALTHY CONDITION, EXCEPT AS MAY RESULT FROM NEGLECT BY OWNER, DAMAGE BY OTHERS, AND UNUSUAL PHENOMENA BEYOND INSTALLER'S CONTROL. REPLACE AT TIME REQUESTED BY THE OWNER OR LANDSCAPE ARCHITECT.

MAINTENANCE:

MAINTAIN LANDSCAPE WORK UNTIL THE LETTER OF SUBSTANTIAL COMPLETION BY THE GENERAL CONTRACTOR. INCLUDE WATERING, WEEDING, CULTIVATING, RESTORATION OF GRADE, MOWING AND TRIMMING GRASS, PRUNING TREES AND SHRUBS, PROTECTION FROM INSECTS AND DISEASES, FERTILIZATION AND SIMILAR OPERATIONS AS NEEDED TO ENSURE NORMAL GOOD HEALTH FOR LIVE PLANT MATERIAL.

COA-23-038 ZOM-23-106

Planting Details & Specifications

AVIROMMEN' DE/IG/I ROUP 139 North County Road S#20-B Palm Beach, Fl 3348 Phone 561.832.4600 Mobile 561.313.4424 Landscape Architecture Land Planning Landscape Management Dustin M. Mizell, MLA RLA #6666784

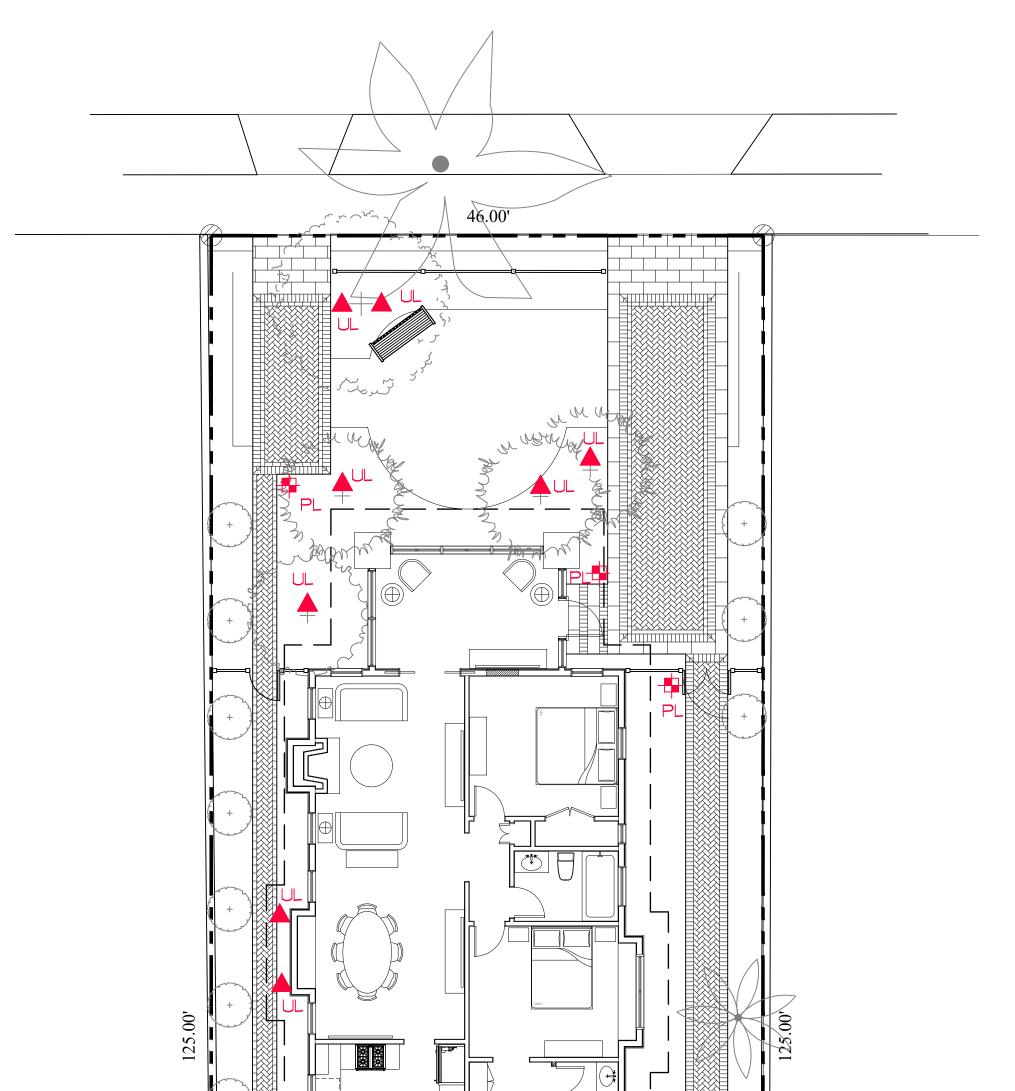
Dustin@environmentdesigngroup.com

 $\qquad \qquad \blacksquare$

JOB NUMBER: # 23122.00 LA DRAWN BY: Sean Twomey Adam Mills 10.12.2023

/HEET L6.2

AUSTRALIAN AVENUE



Lighting Schedule

SYMBOL	DESCRIPTION	QTY
▲ UL	<u>UPLIGHT</u> - AURORALIGHT - HSLI6-R TELLURIDE BRASS - 3 WATTS - LED 3000K	9
O WL	<u>WELL LIGHT</u> - AURORALIGHT - LWL5 LIGHTHAUS BRASS FINISH - 9 WATTS - LED 3000K	1
₱ PL	<u>PATH LIGHT</u> - AURORALIGHT - LPL8 - CORONA BRASS FINISH - 4.5 WATTS - LED 3000K	8

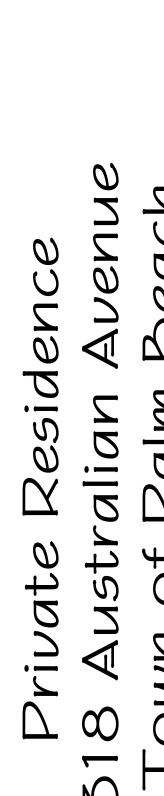


UP LIGHT



WELL LIGHT

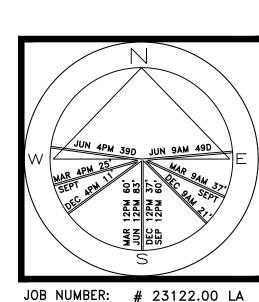




DE/IG/I

Landscape Architecture Land Planning Landscape Management

Dustin M. Mizell, MLA RLA #6666784 Dustin@environmentdesigngroup.com



JOB NUMBER: # 23122.00 LA DRAWN BY: Jean Twomey DATE: 10.12.2023

✓HEET L7.0

COA-23-038 ZON-23-106 Landscape Lighting Plan Scale IN FEET O'

COPYRIGHT:

The following drawings are instruments of service to the Landscape Architect. They are not products of design. All ideas, designs, arrangements and plans indicated or represented by this/these drawings are owned by and the property of the designer, and were created, evolved and developed for use on and in connection with this project. None of such ideas, designs, arrangements or plans shall be used by or disclosed to any person, firm or corporation without the written permission of the Landscape Architect.

DISCLAIMER:

Construction, as the term is generally understood, and that ENVIRONMENT DESIGN GROUP does not provide landscape architectural services during construction, including on—site monitoring, site visits, shop drawing review, design clarification, etc., the client agrees to indemnify and hold harmless ENVIRONMENT DESIGN GROUP from any liability arising from, acts or omissions in the performance of said services during construction by the client, and his/her agents, employees, or subcontractors.

48 HOURS BEFORE DIGGING CALL TOLL FREE
1-800-432-4770





JOB NUMBER: # 23122.00 LA DRAWN BY: Jean Twomey DATE: 10.12.2023

∫ĦEET L8.0

COA-23-038 ZOM-23-106

Rendered Landscape Plan

COPYRIGHT:

The following drawings are instruments of service to the Landscape Architect. They are not products of design. All ideas, designs, arrangements and plans indicated or represented by this/these drawings are owned by and the property of the designer, and were created, evolved and developed for use on and in connection with this project. None of such ideas, designs, arrangements or plans shall be used by or disclosed to any person, firm or corporation without the written permission of the Landscape Architect.

DISCLAIMER:

Construction, as the term is generally understood, and that ENVIRONMENT DESIGN GROUP does not provide landscape architectural services during construction, including on—site monitoring, site visits, shop drawing review, design clarification, etc., the client agrees to indemnify and hold harmless ENVIRONMENT DESIGN GROUP from any liability arising from, acts or omissions in the performance of said services during construction by the client, and his/her agents, employees, or subcontractors.

48 HOURS BEFORE DIGGING CALL TOLL FREE 1-800-432-4770



Morth / Front Elevation



 \int outh / Rear Elevation

perpried to the Landscape Architect. They e not products of design. All ideas, signs, arrangements and plans indicated represented by this/these drawings are used by and the property of the designer, did were created, evolved and developed ruse on and in connection with this oject. None of such ideas, designs, rangements or plans shall be used by disclosed to any person, firm or

construction, as the term is generally nderstood, and that ENVIRONMENT DESIGN is ROUP does not provide landscape architecture revices during construction, including on—site nonitoring, site visits, shop drawing review, lesign clarification, etc., the client agrees to ademnify and hold harmless ENVIRONMENT is SIGN GROUP from any liability arising from, icts or omissions in the performance of said ervices during construction by the client, and is/her agents, employees, or subcontractors.

48 HOURS BEFORE DIGGING
CALL TOLL FREE

1-800-432-4770

SUNSHINE STATE ONE CALL
OF FLORIDA, INC.

COA-25-038 ZON-23-106 Rendered Elevations - North & South

TOTAL TOTAL

vate Keslaerice Australian Avenue 1 of Palm Beach

JOB NUMBER: # 23122.00 LA DRAWN BY: Jean Twomey

∕ĦEET L8.1

✓HEET L8.2



West Elevation



East Elevation

COPYRIGHT:

The following drawings are instruments of service to the Landscape Architect. They are not products of design. All ideas, designs, arrangements and plans indicated or represented by this/these drawings are owned by and the property of the designer, and were created, evolved and developed for use on and in connection with this project. None of such ideas, designs, arrangements or plans shall be used by or disclosed to any person, firm or corporation without the written permission of the Landscape Architect.

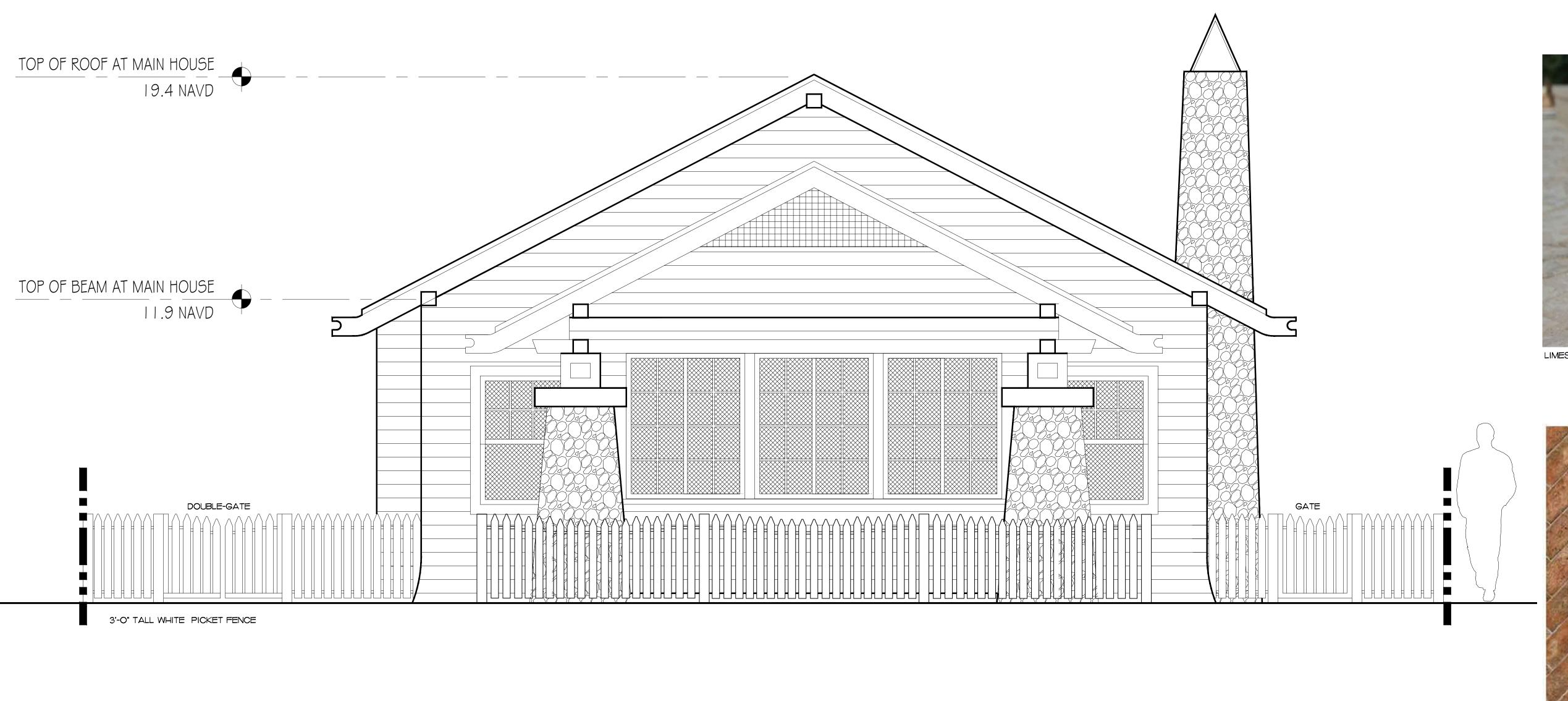
DISCLAIMER:

Construction, as the term is generally understood, and that ENVIRONMENT DESIGN GROUP does not provide landscape architectural services during construction, including on—site monitoring, site visits, shop drawing review, design clarification, etc., the client agrees to indemnify and hold harmless ENVIRONMENT DESIGN GROUP from any liability arising from, acts or omissions in the performance of said services during construction by the client, and his/her agents, employees, or subcontractors.

48 HOURS BEFORE DIGGING
CALL TOLL FREE
1-800-432-4770


COA-23-038 ZOM-23-106

Rendered Elevations - East & West

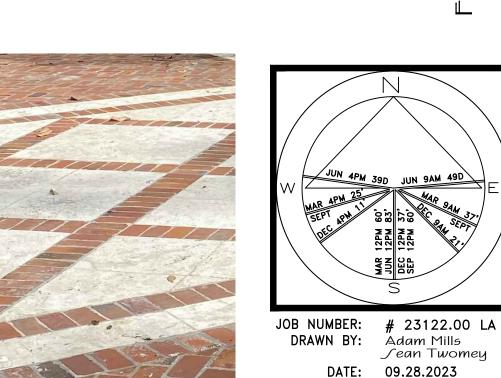




LIMESTONE PAVERS



CHICAGO BRICK DRIVEWAY IN HERRINGBONE PATTERN



Residence


DE/IGN

139 North County Road S#20-B Palm Beach, FI 33480 Phone 561.832.4600 Mobile 561.313.4424

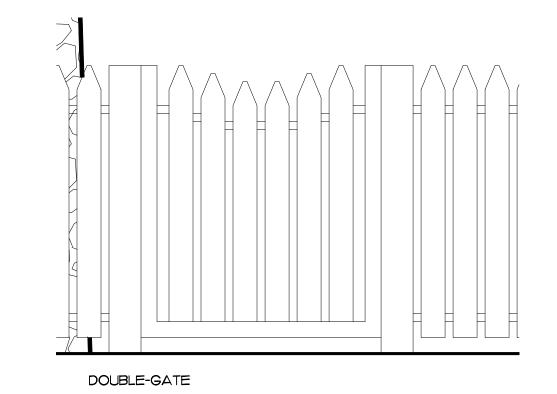
Landscape Architecture Land Planning

Landscape Management

Dustin M. Mizell, MLA RLA #6666784 Dustin@environmentdesigngroup.com



DOUBLE-GATE



CHICAGO BRICK WITH LIMESTONE PAVER BORDER

COPYRIGHT:

The following drawings are instruments of service to the Landscape Architect. They are not products of design. All ideas, designs, arrangements and plans indicated or represented by this/these drawings are owned by and the property of the designer, and were created, evolved and developed for use on and in connection with this project. None of such ideas, designs, arrangements or plans shall be used by or disclosed to any person, firm or corporation without the written permission of the Landscape Architect.

DISCLAIMER:

Construction, as the term is generally understood, and that ENVIRONMENT DESIGN GROUP does not provide landscape architectural services during construction, including on—site monitoring, site visits, shop drawing review, design clarification, etc., the client agrees to indemnify and hold harmless ENVIRONMENT DESIGN GROUP from any liability arising from, acts or omissions in the performance of said services during construction by the client, and his/her agents, employees, or subcontractors.

48 HOURS BEFORE DIGGING CALL TOLL FREE
1-800-432-4770

