De GUARDIOLA RESIDENCE

RECEIVED By yfigueroa at 2:28 pm, Apr 11, 2023

3 0 1 P L A N T A T I O N R O A D P A L M B E A C H , F L O R I D A

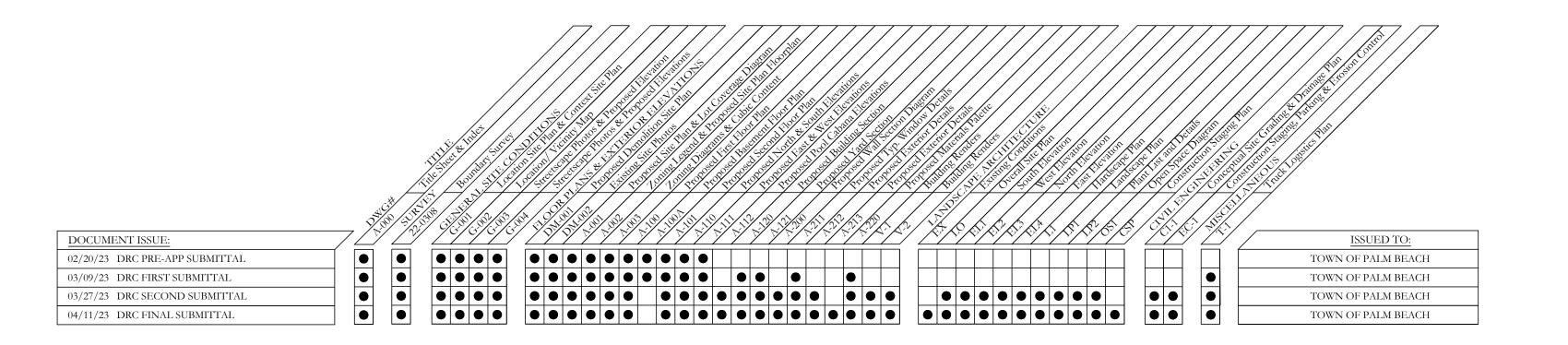
MAJOR PROJECT WITH NOTICE (COMBO PROJECT WITH VARIANCE(S) REQUEST)

DRC FINAL SUBMITTAL

APRIL 11, 2023

ARCOM MEETING DATE: MAY 24, 2023 TOWN COUNCIL MEETING DATE: JUNE 14, 2023





CIVIL ENGINEER GRUBER CONSULTING ENGINEERS, INC. 2475 MERCER AVENUE, SUITE 305 WEST PALM BEACH, FL 33401 561-312-2041

ARCHITECT FAIRFAX & SAMMONS ARCHITECTS 214 BRAZILIAN AVENUE, SUITE 100 PALM BEACH, FL 33480 561-805-8591

LANDSCAPE ARCHITECT NIEVERA WILLIAMS DESIGN 625 N. FLAGLER DRIVE - SUITE 502 WEST PALM BEACH, FL 33401 561-659-2820

SCOPE OF WORK:

- NEW 2-STORY RESIDENCE W/
- SWIMMING POOL & POOL CABANA NEW LANDSCAPE & HARDSCAPE

CODES AND STANDARDS:

THIS PROJECT WAS DESIGNED IN ACCORDANCE WITH THE 2020 FLORIDA BUILDING CODE.

LEGAL DESCRIPTION:

LOT 13 AND SOUTH 15 FEET OF LOT 12, EAST SHORE ADDITION, ACCORDING TO THE PLAT THEREOF, ON FILE IN THE OFFICE OF THE CLERK OF THE CIRCUIT COURT IN AND FOR PALM BEACH COUNTY, FLORIDA, RECORDED IN PLAT BOOK BOOK 21, PAGE 14.

MUNICIPALITY: PALM BEACH LOCATION ADDRESS: 301 PLANTATION ROAD PARCEL CONTROL NUMBER: 50-43-43-10-10-000-0121 DRC FINAL SUBMITTAL 04/11/2023 DRC FIRST SUBMITTAL 03/09/2023 DRC PRE-APPLICATION 02/20/2023

> ZONING CASE NUMBER: ZON-23-062

> > FILE NUMBER:

ARC-23-061

301 PLANTATION ROAD

PALM BEACH, FLORIDA 33480

COVER SHEET

FEBRUARY 01, 2023

AS NOTED

SCALE

MC, MM, MS



FAIRFAX & SAMMONS FAIRFAX, SAMMONS & PARTNERS, LLC. 214 BRAZILIAN AVENUE, PALM BEACH 33480 TELEPHONE (561) 805-8591

Drawings, specifications and other documents prepared by the architect are the instruments of the architect's service and shall remain the property of the architect, whether or not the project for which they are intended is constructed or not. The architect's drawings, specifications and other documents will not be used on any other projects for additions to this project and/or for completion of this project by others, except by agreement in writing and with appropriate compensation to the architect. © 2022 fairfax & sammons architects pc

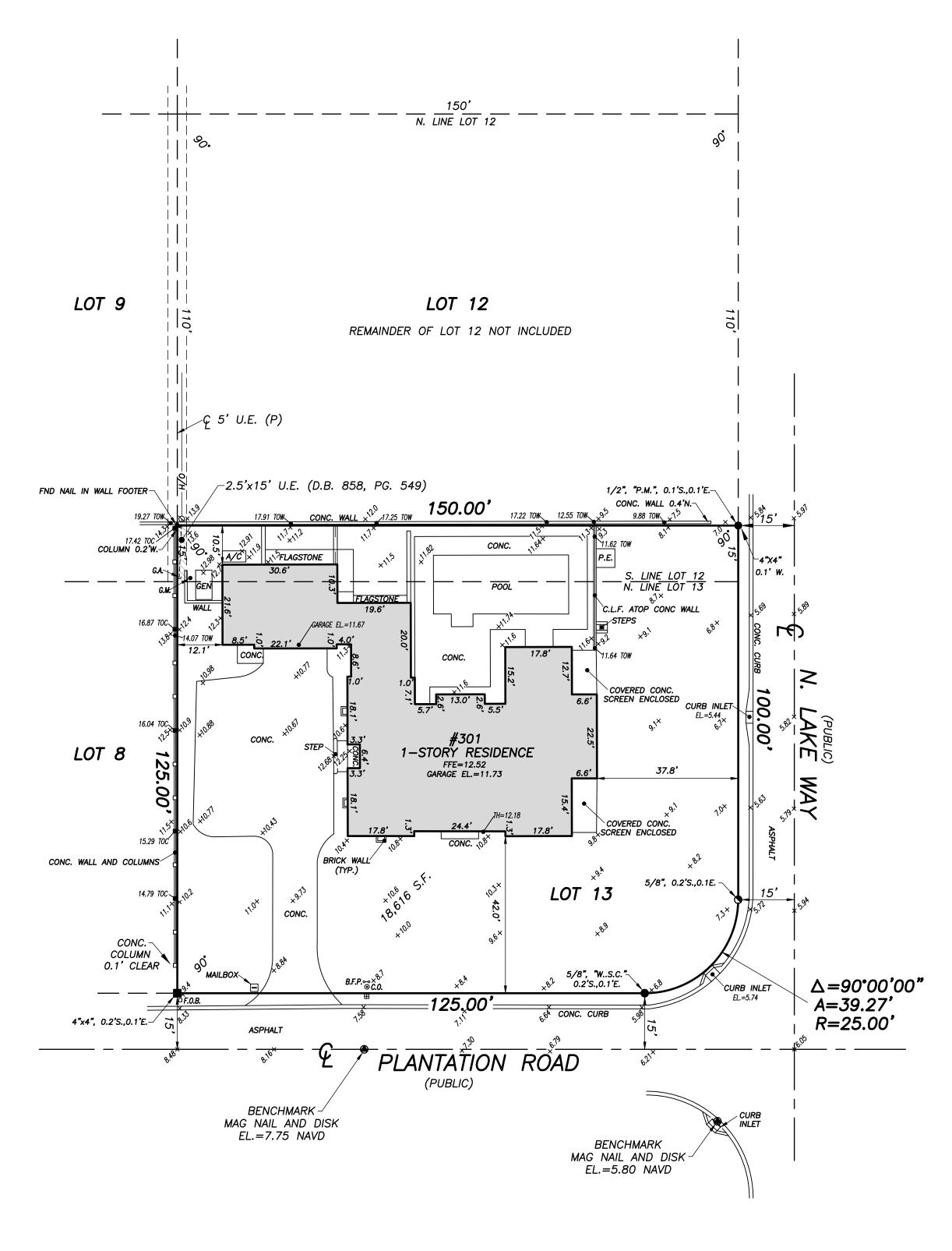
LICENSE NO. AA26000846

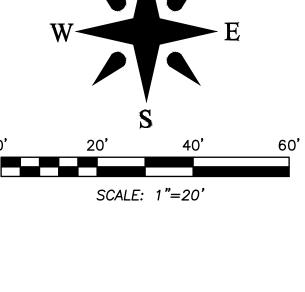
LEGEND

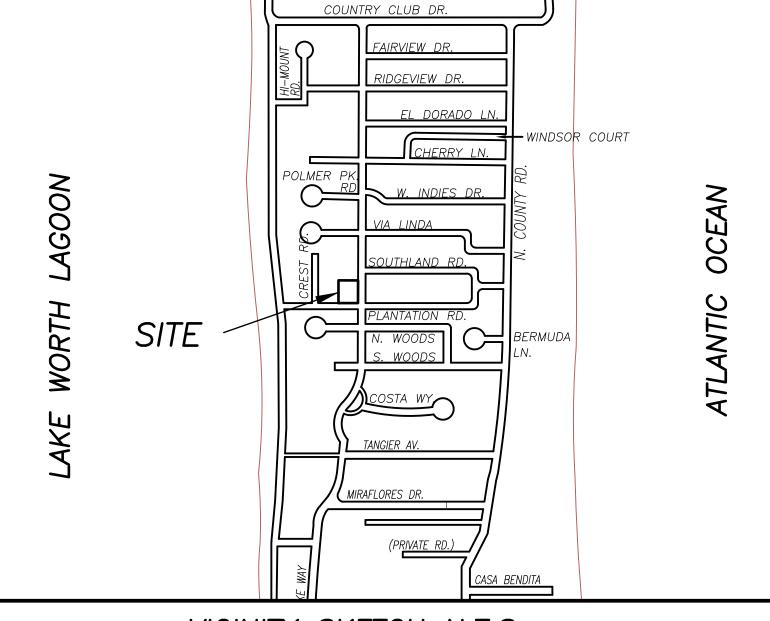
= ARC LENGTH = AIR CONDITIONING = ACCESS EASEMENT = ALSO KNOWN AS = BACKFLOW PREVENTER BLDG. = BUILDING = BENCHMARK = BACK OF CURB B.O.W. = BACK OF WALK = CALCULATED = CABLE ANTENNA TELEVISION = CHORD BEARING = CONCRETE BLOCK STRUCTURE = COASTAL CONSTRUCTION CONTROL LINE = CHORD C.L.F. = CHAIN LINK FENCE CLR. = CLEAR = CLEAN-OUT C.O. = CONCRETE CONC. = DESCRIPTION DATUM = DEED BOOK = DRAINAGE EASEMENT = DRILL HOLE = DRIVEWAY = ELEVATION = ENCROACHMENT = EDGE OF PAVEMENT E.O.P E.O.W. = EDGE OF WATER = FINISH FLOOR ELEVATION = FOUND = FIBER OPTIC BOX = GUY ANCHOR = GENERATOR = GAS METER = INVERT = LIMITED ACCESS EASEMENT = LICENSE BOARD = LAKE WORTH DRAINAGE DISTRICT L.W.D.D. = FIELD MEASUREMENT = MANHOLE M.H.W.L. = MEAN HIGH WATER LINEM.L.W.L. = MEAN LOW WATER LINEN.A.V.D. = NORTH AMERICAN VERTICAL DATUM N.G.V.D. = NATIONAL GEODETIC VERTICAL DATUM N.P.B.C.I.D.= NORTHERN PALM BEACH COUNTY IMPROVEMENT DISTRICT = NOT TO SCALE = OVERALL O.A. = OUTSIDE DIAMETER = OVERHEAD UTILITY LINE = OFFICIAL RECORD BOOK = OFFSET = PLAT BOOK 12, PAGE 14 = PLAT BOOK P.B.C. = PALM BEACH COUNTY = POINT OF CURVATURE = POINT OF COMPOUND CURVATURE = POOL EQUIPMENT = PAGE = POINT OF INTERSECTION = PART OF = POINT OF BEGINNING = POINT OF COMMENCEMENT = POINT OF REVERSE CURVATURE P.R.M. = PERMANENT REFERENCE MONUMENT PROP. = PROPOSED = POINT OF TANGENCY PVM'T = PAVEMENT (R) = RADIAL = RADIUS RGE. = RANGE R.P.B. = ROAD PLAT BOOK = RIGHT OF WAY = SURVEY DATUM = SETBACK SEC. = SECTION = SUBDIVISION = SQUARE FEET S.F.W.M.D. = SOUTH FLORIDA WATER MANAGEMENT DISTRICT S.I.R.W.C.D= SOUTH INDIAN RIVER WATER CONTROL DISTRICT = STATE ROAD STA. = STATION STY. = STORY = THRESHOLD ELEVATION = TOP OF COLUMN ELEVATION = TOP OF WALL ELEVATION TOW TWP. = TOWNSHIP TYP. = TYPICAL = UNDER CONSTRUCTION = UTILITY EASEMENT = UNRECORDED U.R. = WITNESS CORNER = WATER MANAGEMENT EASEMENT W.M.M.E. = WATER MANAGEMENT MAINTENANCE EASEMENT W.M.T. = WATER MANAGEMENT TRACT = BASELINE = CENTERLINE = CENTRAL ANGLE/DELTA = CONCRETE MONUMENT FOUND (AS NOTED) = CONCRETE MONUMENT SET (LB #4569) = ROD & CAP FOUND (AS NOTED) = 5/8" ROD & CAP SET (LB #4569) = IRON PIPE FOUND (AS NOTED) = IRON ROD FOUND (AS NOTED) = NAIL FOUND = NAIL & DISK FOUND (AS NOTED) = MAG NAIL & DISK SET (LB #4569) = PROPERTY LINE = UTILITY POLE = FIRE HYDRANT = WATER METER = WATER VALVE = LIGHT POLE

= PINE TREE

= SABAL PALM







VICINITY SKETCH N.T.S.

BOUNDARY SURVEY FOR: 301 PLANTATION LLC, A FLORIDA LIMITED LIABILITY COMPANY

This survey is made specifically and only for the following party for the purpose of design on the surveyed property

301 Plantation LLC, a Florida limited liability company Old Republic National Title Insurance Company Sniffen & Spellman, P.A. Kochman & Ziska PLC

The undersigned surveyor assumes no responsibility or liability for any other purpose or to any other party other than stated above.

PROPERTY ADDRESS 301 Plantation Road Palm Beach, FL 33480

LEGAL DESCRIPTION:

Lot 13 and the South 15 feet of Lot 12, **EAST SHORE ADDITION**, according to the Plat thereof, on file in the Office of the Clerk of the Circuit Court in and for Palm Beach County, Florida, recorded in Plat Book 21, Page 14.

TITLE COMMITMENT REVIEW							
CLIENT: 301 Plantation LLC, a Florida limited liability company		COMMITMENT NO. : 1359990	DATE: 01/20/23				
REVIEWED BY: Craig Wallace		JOB NO. : 05-1244.3					
B2 ITEM NO.	DOCUMENT	DESCRIPTION	AFFECTS AND PLOTTED	AFFECTS AND NOT PLOTT- ABLE	DOES NOT AFFECT	NOT A SURVEY MATTER	
1-5	N/A	Standard Exceptions.			-	•	
6	PB 21, PG 14	All matters contained on the Plat of East Shore Addition.	•		-		
7	D.B. 858, PG 549	Utility Easement contained in Warranty Deed.	•		-		
8	D.B. 22, PG 138	Easement to West Palm Beach Telephone Company. Residence referred to in 1911 & potes supplying telephone service not remaining on surveyed property & presumed to no longer exist.		•			
8a	D.B. 124, PG 430	As conveyed to Southern Bell Telephone and Telegraph Company.				•	
9	D.B. 43, PG 331	Easement for existing water pipes in favor of West Palm Beach Water Company. Really a bill of sale.				•	
10	N/A	Standard Exceptions.				•	

FLOOD ZONE:

This property is located in Flood X, according to F.I.R.M. (Flood Insurance Rate Map) No. 12099C0581F, dated 10/5/2017.

National Title Insurance Company, dated January 20, 2023. This office has made no search of the Public Records.

NOTES:

- 1. All information regarding record easements, adjoiners, and other documents that might affect the quality of title to tract shown hereon was gained from commitment number 1359990, issued by Old Republic
- 2. Elevations shown hereon, if any, are in feet and decimal parts thereof and are based on NAVD-88. The expected accuracy of the elevations shown hereon is 0.03' for the hard surface elevations (shown thus x 0.00) and 0.1' (shown thus x 0.0) for the soft surface elevations. Elevations shown hereon are U.S. survey feet unless otherwise noted.
- 0.00) and 0.1' (shown thus x 0.0) for the soft surface elevations. Elevations shown hereon are 0.8. survey feet unless otherwise noted.
 3. Description furnished by client or client's agent.
- 4. Unless presented in digital form with electronic seal and electronic signature this survey must bear the signature and the original raised seal of a Florida licensed surveyor or mapper this drawing, sketch, plat or map is for informational purposes only and is not valid.
- 5. This survey cannot be transferred or assigned without the specific written permission of Wallace Surveying Corporation. Certificate of Authorization Number LB4569.
- 6. Except as shown, underground and overhead improvements are not located. Underground foundations not located.
- 7. The survey sketch shown hereon does not necessarily contain all of the information obtained or developed by the undersigned surveyor in his field work, office work or research.
- No responsibility is assumed by this surveyor for the construction of improvements, from building ties shown on this survey.
 Revisions shown hereon do not represent a "survey update" unless otherwise noted.
- 10. All dates shown within the revisions block hereon are for interoffice filing use only and in no way affect the date of the field survey stated herein.

 11. In some instances, graphic representations have been exaggerated to more clearly illustrate the relationships between physical improvements and/or lot lines. In all cases, dimensions shown shall control the
- location of the improvements over scaled positions.
- 12. It is a violation of Rule 5J-17 of the Florida Administrative Code to alter this survey without the express prior written consent of the Surveyor. Additions and/or deletions made to the face of this survey will make
- 13. The ownership of fences, perimeter walls and/or hedges shown hereon are not known and thus are not listed as encroachments. Fences, hedges and/or perimeter walls are shown in their relative position to the boundary.
- 14. The expected horizontal accuracy of the information shown hereon is +/- 0.10'.

CERTIFICATION:

I HEREBY ATTEST that the survey shown hereon conforms to the Standards of Practice set forth by the Florida Board of Professional Surveyors and Mappers adopted in Rule 5J-17, Florida Administrative Code pursuant to Section 472.027, Florida Statutes, effective September 1, 1981.

DATE OF LAST FIELD SURVEY: 1/16/2023

Craig L. Wallace Professional Surveyor and Mapper Florida Certificate No. 3357 03/04/23 SPOT ELEVATIONS J.P./M.B. 05-1244.4 PB345/42

01/16/23 SURVEY AND TIE-IN UPDATE B.M./M.B. 05-1244.3 PB341/69

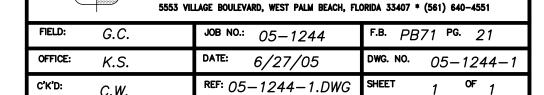
09/01/22 ROAD CROWN ELEVATIONS J.D./M.B. 05-1244.1 PB336/31

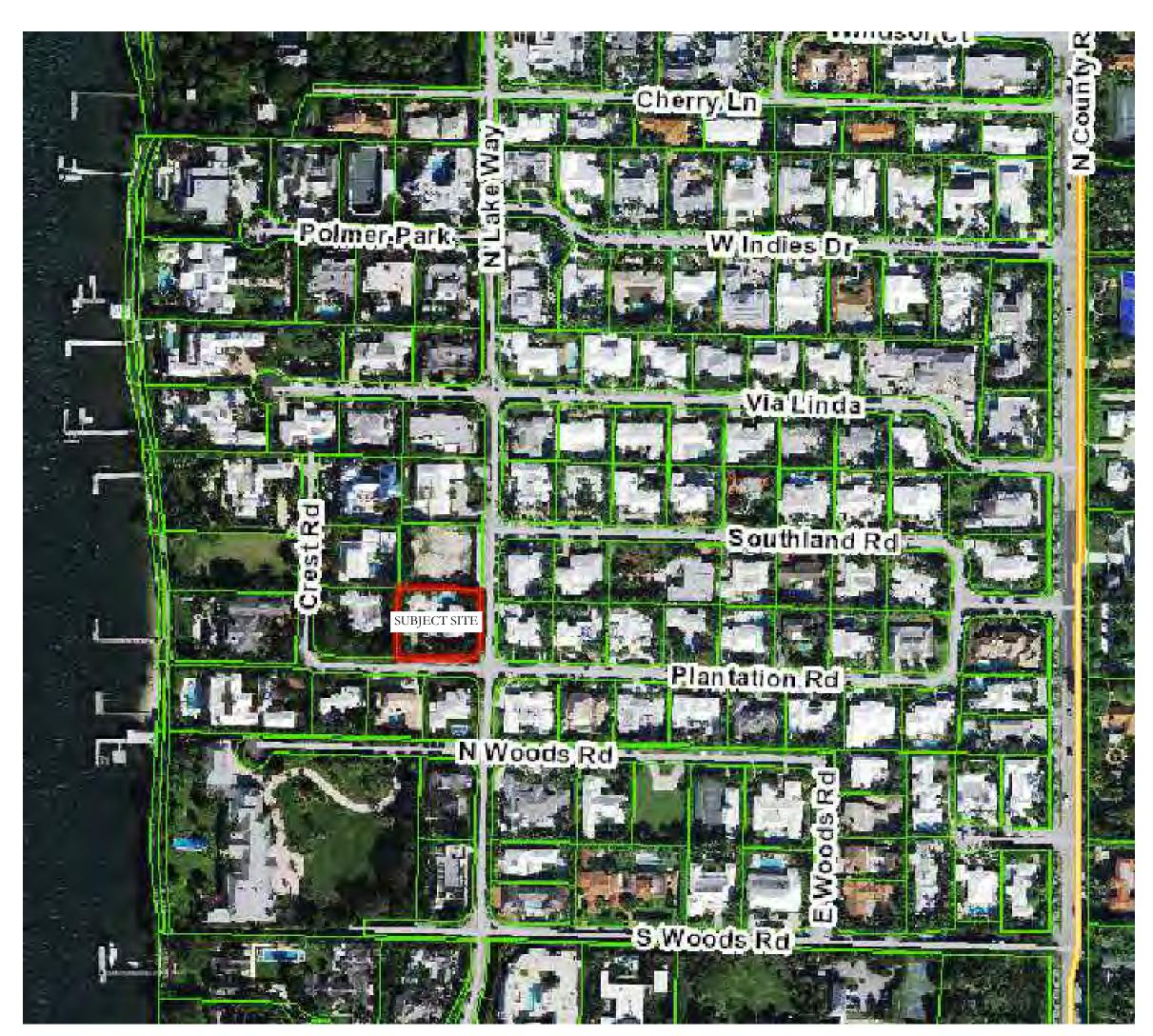
BOUNDARY SURVEY FOR:

301 PLANTATION LLC, A FLORIDA LIMITED LIABILITY COMPANY

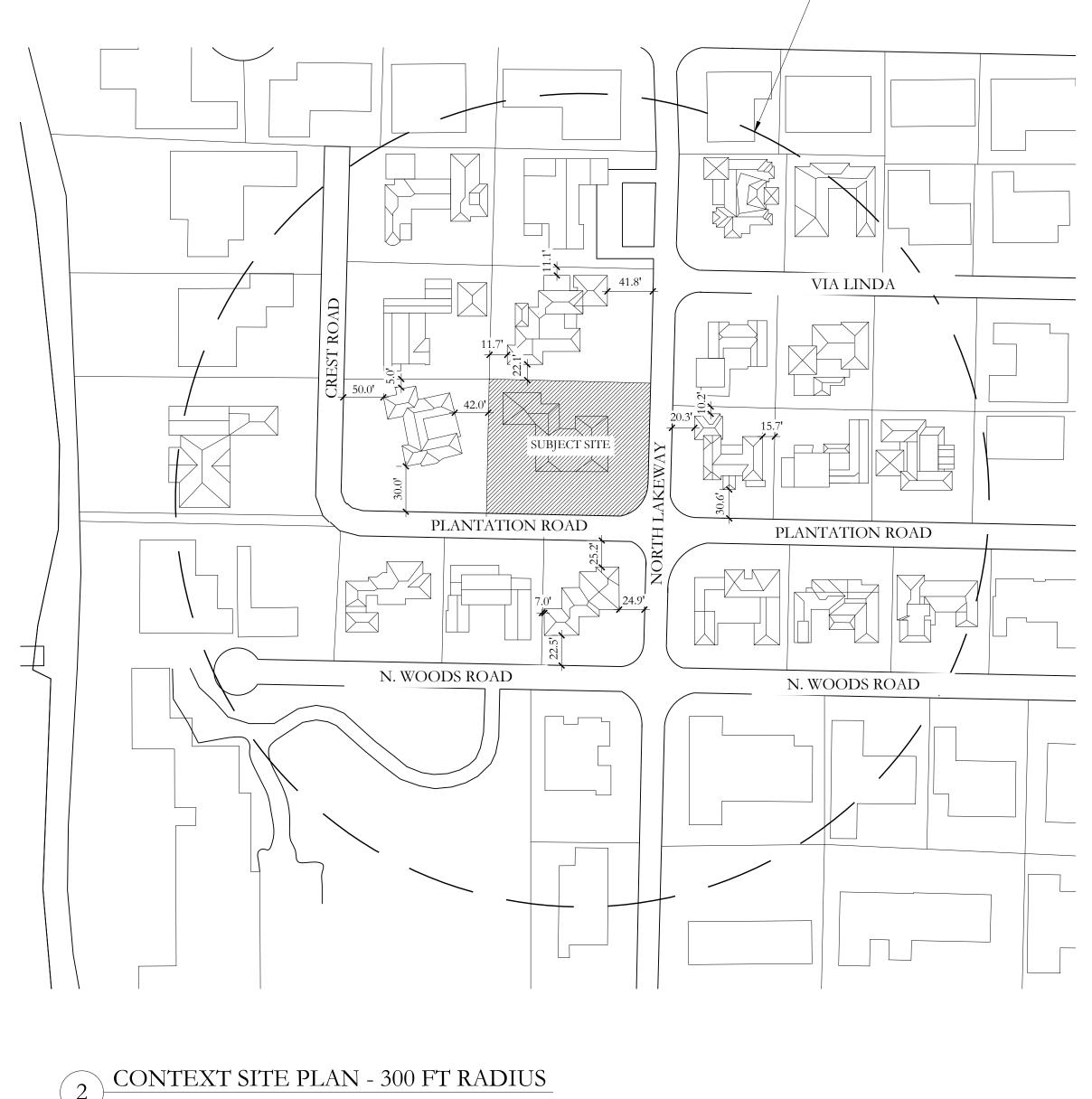


LIFILE SURVEYING CORP. LICENSED BUSINESS # 4569









2 CONTEXT SITE PLAN - 300 FT RADIUS
N.T.S

DRC FINAL SUBMITTAL 04/11/2023 DRC FIRST SUBMITTAL 03/09/2023 DRC PRE-APPLICATION 02/20/2023

ZON-23-062

ZONING CASE NUMBER:

FILE NUMBER:

ARC-23-061

301 PLANTATION ROAD

PALM BEACH, FLORIDA 33480

SHEET TITLE

LOCATION SITE MAP CONTEXT SITE PLAN

FEBRUARY 01, 2023 AS NOTED

MM, MC

G-001

SHEET NO



FAIRFAX & SAMMONS ----- NEW YORK~PALM BEACH

fairfax, sammons & partners, llc. 214 BRAZILIAN AVENUE, PALM BEACH 33480 TELEPHONE (561) 805-8591 FAIRFAXANDSAMMONS.COM


Drawings, specifications and other documents prepared by the architect are the instruments of the architect's service and shall remain the property of the architect, whether or not the project for which they are intended is constructed or not. The architect's drawings, specifications and other documents will not be used on any other projects for additions to this project and/or for completion of this project by others, except by agreement in writing and with appropriate compensation to the architect.

© 2022 fairfax & sammons architects pc

LICENSE NO. AA26000846

1 LOCATION SITE MAP

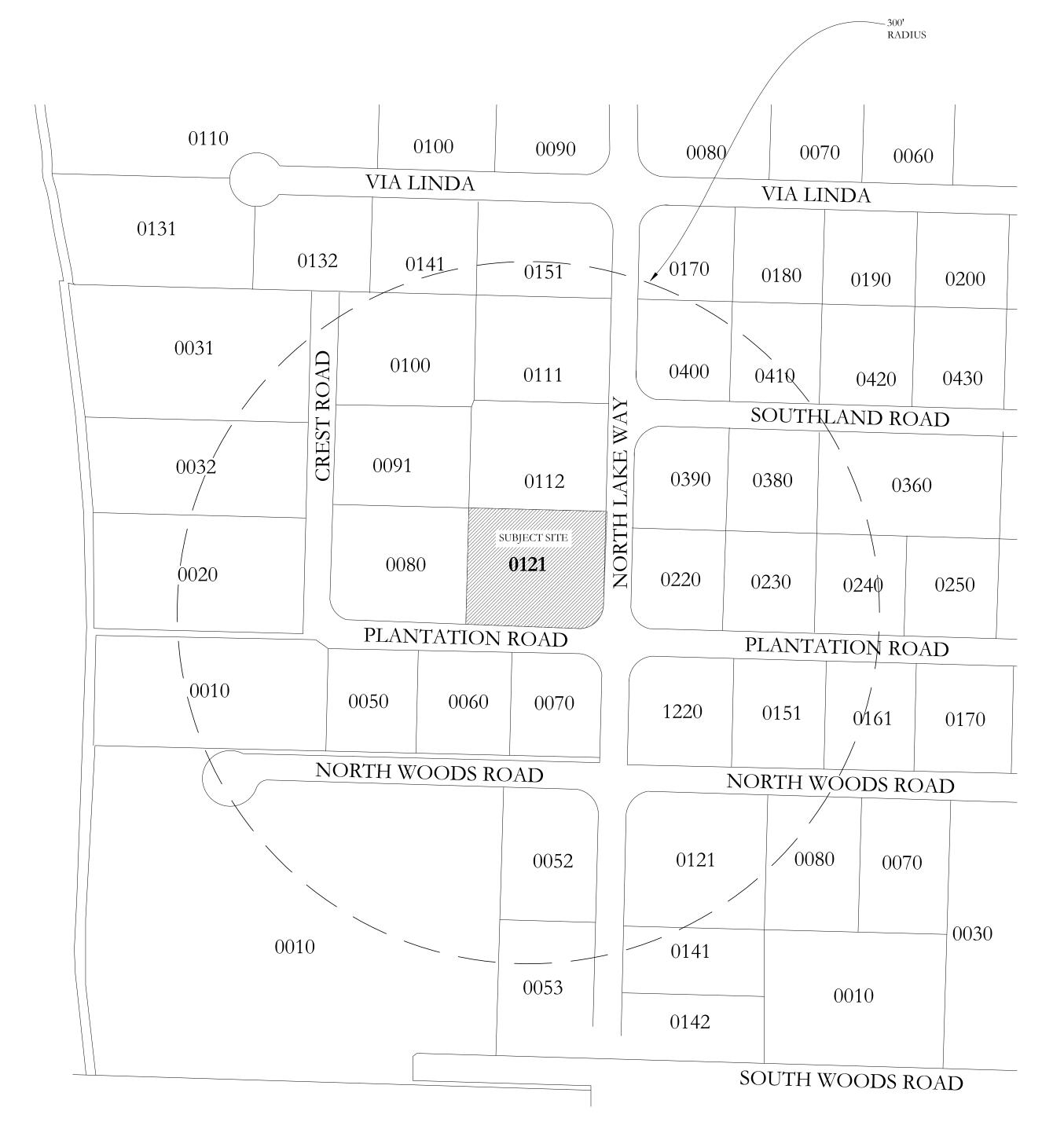
N.T.S



— 1/4 MILE RADIUS

1 AERIAL VICINTY MAP - 1/4 MILE RADIUS

N.T.S



2 LOCATION/ VICINTY MAP - 300 FT. RADIUS N.T.S



DRC FINAL SUBMITTAL 04/11/2023

DRC FIRST SUBMITTAL 03/09/2023

DRC PRE-APPLICATION 02/20/2023

ZONING CASE NUMBER:

ZON-23-062

FILE NUMBER:
ARC-23-061

301 PLANTATION ROAD

PALM BEACH, FLORIDA 33480

SHEET TITLE

LOCATION & VICINITY MAP

FEBRUARY 01, 2023

SCALE
AS NOTED

BY
HM



FAIRFAX & SAMMONS

NEW YORK ~ PALM BEACH

FAIRFAX, SAMMONS & PARTNERS, LLC.

214 BRAZILIAN AVENUE, PALM BEACH 33480

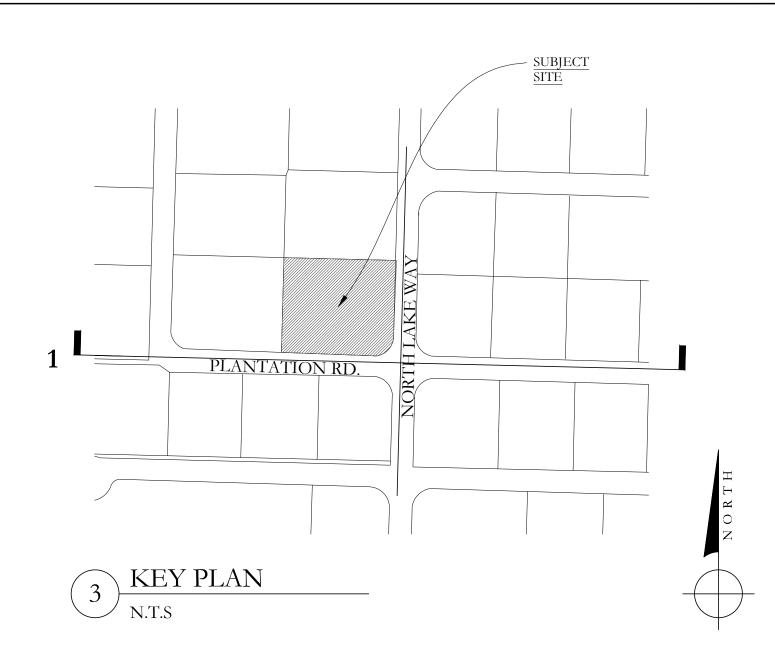
TELEPHONE (561) 805-8591

Drawings, specifications and other documents prepared by the architect are the instruments of the architect's service and shall remain the property of the architect, whether or not the project for which they are intended is constructed or not. The architect's drawings, specifications and other documents will not be used on any other projects for additions to this project and/or for completion of this project by others, except by agreement in writing and with appropriate compensation to the architect.

LICENSE NO. AA26000846



301 PLANTATION RD. SUBJECT SITE





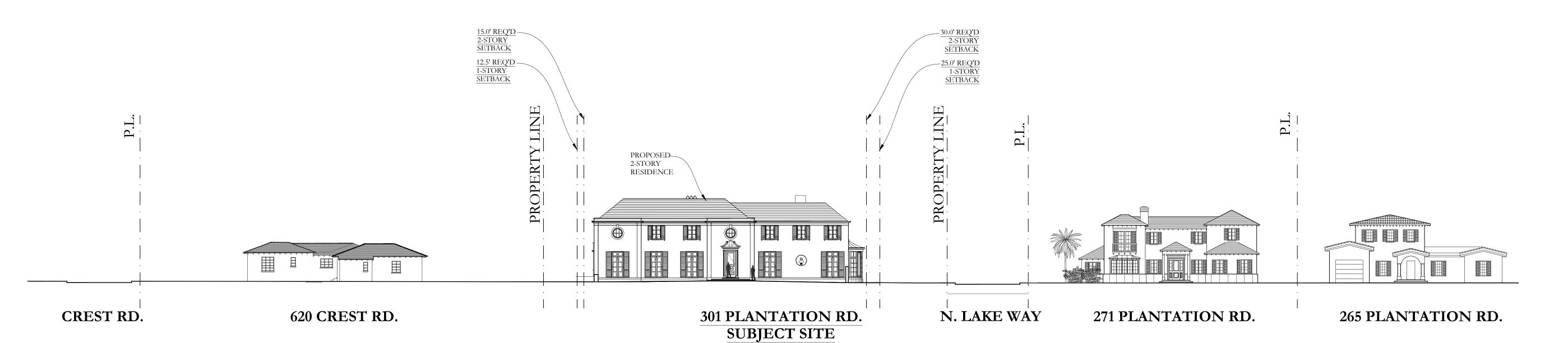
CREST RD.

620 CREST RD.

301 PLANTATION RD.
SUBJECT SITE

N. LAKE WAY

1 EXISTING STREETSCAPE PHOTOS - PLANTATION RD



PROPOSED STREETSCAPE ELEVATION - PLANTATION RD.

1"=20'-0"

DRC FINAL SUBMITTAL 04/11/2023

DRC FIRST SUBMITTAL 03/09/2023

DRC PRE-APPLICATION 02/20/2023

ZONING CASE NUMBER:

ZON-23-062

FILE NUMBER:
ARC-23-061

301 PLANTATION ROAD PALM BEACH, FLORIDA 33480

SHEET TITLE

EXISTING STREETSCAPE PHOTOS PROPOSED STREETSCAPE ELEV.

FEBRUARY 01, 2023

SCALE
AS NOTED

SHEET NO

G-003

AS NOTED

BY

MC, MM

FAIRFAX & SAMMONS
—— NEW YORK~PALM BEACH

NEW YORK ~ PALM BEACH

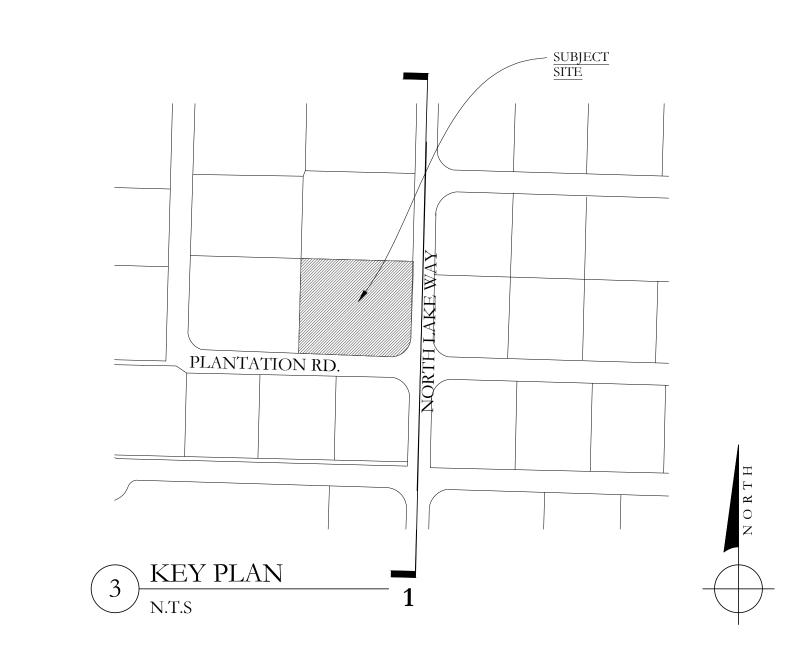
FAIRFAX, SAMMONS & PARTNERS, LLC.

214 BRAZILIAN AVENUE, PALM BEACH 33480

TELEPHONE (561) 805-8591

FAIRFAXANDSAMMONS.COM

LICENSE NO. AA26000846





PLANTATION RD.

301 PLANTATION RD.

SUBJECT SITE

(VACANT LOT)

620 N. LAKE WAY

(VACANT LOT)

EXISTING STREETSCAPE PHOTOS - N. LAKE WAY



PROPOSED STREETSCAPE ELEVATION - N. LAKE WAY

1"=20'-0"

DRC PRE-APPLICATION

20/20/2023

ZONING CASE NUMBER:

ZON-23-062

FILE NUMBER:

ARC-23-061

301 PLANTATION

ROAD

DRC FINAL SUBMITTAL

DRC FIRST SUBMITTAL

04/11/2023

03/09/2023

PALM BEACH, FLORIDA 33480

EXISTING STREETSCAPE PHOTOS
PROPOSED STREETSCAPE ELEV.

DATE
FEBRUARY 01, 2023

SHEET TITLE

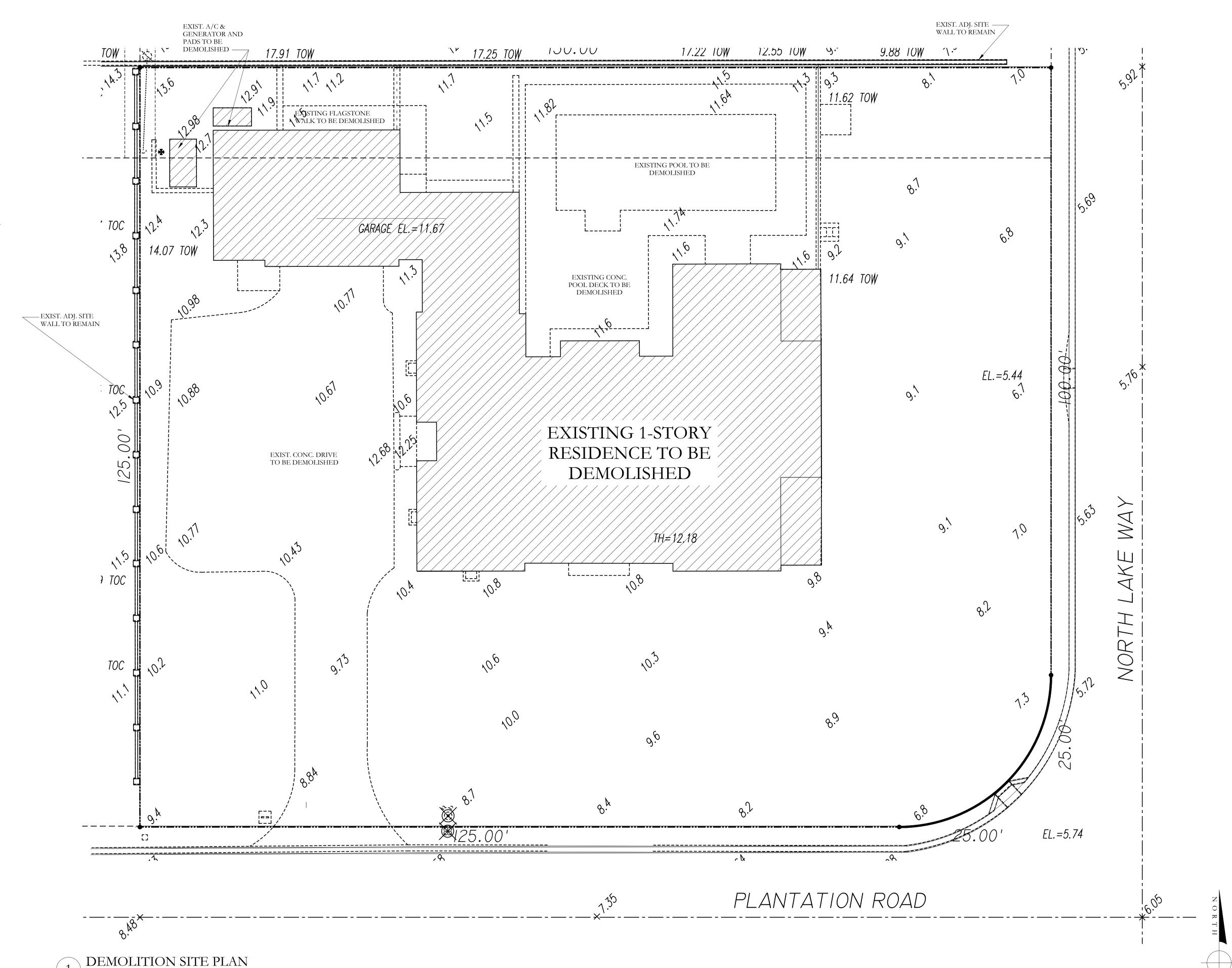
SCALE
AS NOTED

BY
MC, MM

LICENSE NO. AA26000846

DEMOLITION GENERAL NOTES:

- 1. PRIOR TO COMMENCEMENT OF THE WORK, THE CONTRACTOR SHALL BECOME FAMILIAR WITH THE SCOPE OF THE PROJECT AND VERIFY ALL EXISTING CONDITIONS AND DIMENSIONS AT THE JOB SITE.
- 2. PRIOR TO COMMENCEMENT OF THE WORK, THE CONTRACTOR AND/OR OWNER SHALL PERFORM SURVEY(S) AND, IF NECESSARY, REMEDIATION OF EXISTING MATERIALS PER APPLICABLE CODES AND REGULATIONS.
- 3. PRIOR TO COMMENCEMENT OF THE WORK, THE CONTRACTOR SHALL DISCONNECT & CAP ALL ELECTRICAL, WATER, GAS, OR ANY OTHER UTILITY SERVICES AS REQUIRED.
- 4. PRIOR TO COMMENCEMENT OF THE WORK, THE CONTRACTOR SHALL WALK THROUGH WITH THE OWNER OR THE OWNER'S REPRESENTATIVE AND TAG ALL ITEMS TO BE SAVED. THESE ITEMS SHALL BE REMOVED AND STORED PER OWNER'S INDICATION.
- 5. THE CONTRACTOR SHALL REPORT ALL IRREGULARITIES AND DISCREPANCIES TO THE ARCHITECT **BEFORE** PROCEEDING WITH THE WORK.
- 6. THE CONTRACTOR SHALL SECURE THE NECESSARY DEMOLITION, REMEDIATION, AND/OR OTHER PERMITS AS REQUIRED BY CITY, COUNTY, AND STATE GOVERNMENT AGENCIES TO PERFORM DEMOLITION AND/OR REMEDIATION WORK.
- 7. ALL WORK SHALL BE PERFORMED IN STRICT ACCORDANCE WITH APPLICABLE CODES AND ORDINANCES.
- 8. THE CONTRACTOR SHALL PROVIDE PROTECTION AND CONDUCT DEMOLITION OPERATIONS IN SUCH A MANNER AS TO PREVENT INJURY OR DAMAGE TO PERSONS OR PROPERTY. HE SHALL MITIGATE THE AMOUNT OF DUST, DEBRIS, AND NOISE RESULTING FROM DEMOLITION OPERATIONS AND SUBSEQUENT WORK, AND SHALL LEAVE THE JOBSITE DAILY IN A CLEAN AND ACCEPTABLE MANNER.



ZONING CASE NUMBER:
ZON-23-062

FILE NUMBER:
ARC-23-061

301 PLANTATION
ROAD
PALM BEACH, FLORIDA 33480

DRC FINAL SUBMITTAL

DRC FIRST SUBMITTAL

04/11/2023

03/09/2023

EXISTING SITE PLAN
DEMOLITION PLAN

FEBRUARY 01, 2023

SCALE

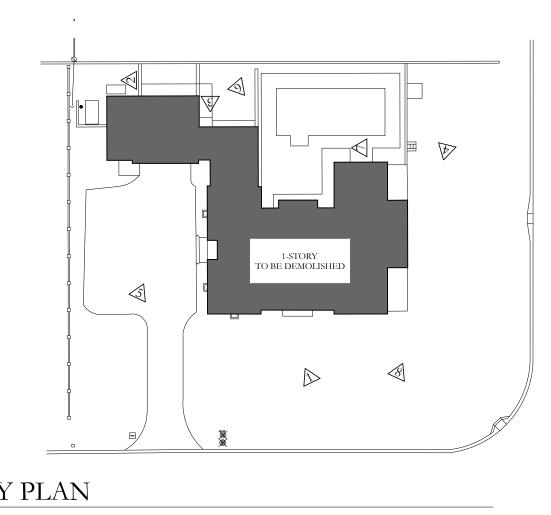
1/8" = 1'-0"

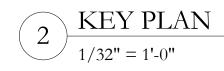
BY

MC





FAIRFAX, SAMMONS & PARTNERS, LLC.
214 BRAZILIAN AVENUE, PALM BEACH 33480
TELEPHONE (561) 805-8591
FAIRFAXANDSAMMONS.COM
LICENSE NO. AA26000846














DRC FINAL SUBMITTAL 04/11/2023

DRC FIRST SUBMITTAL 03/09/2023

DRC PRE-APPLICATION 02/20/2023

ZONING CASE NUMBER: ZON-23-062

FILE NUMBER:

ARC-23-061

301 PLANTATION ROAD

PALM BEACH, FLORIDA 33480

SHEET TITLE

EXISTING SITE PHOTOS

FEBRUARY 01, 2023

SCALE AS NOTED

NOTED DM-002



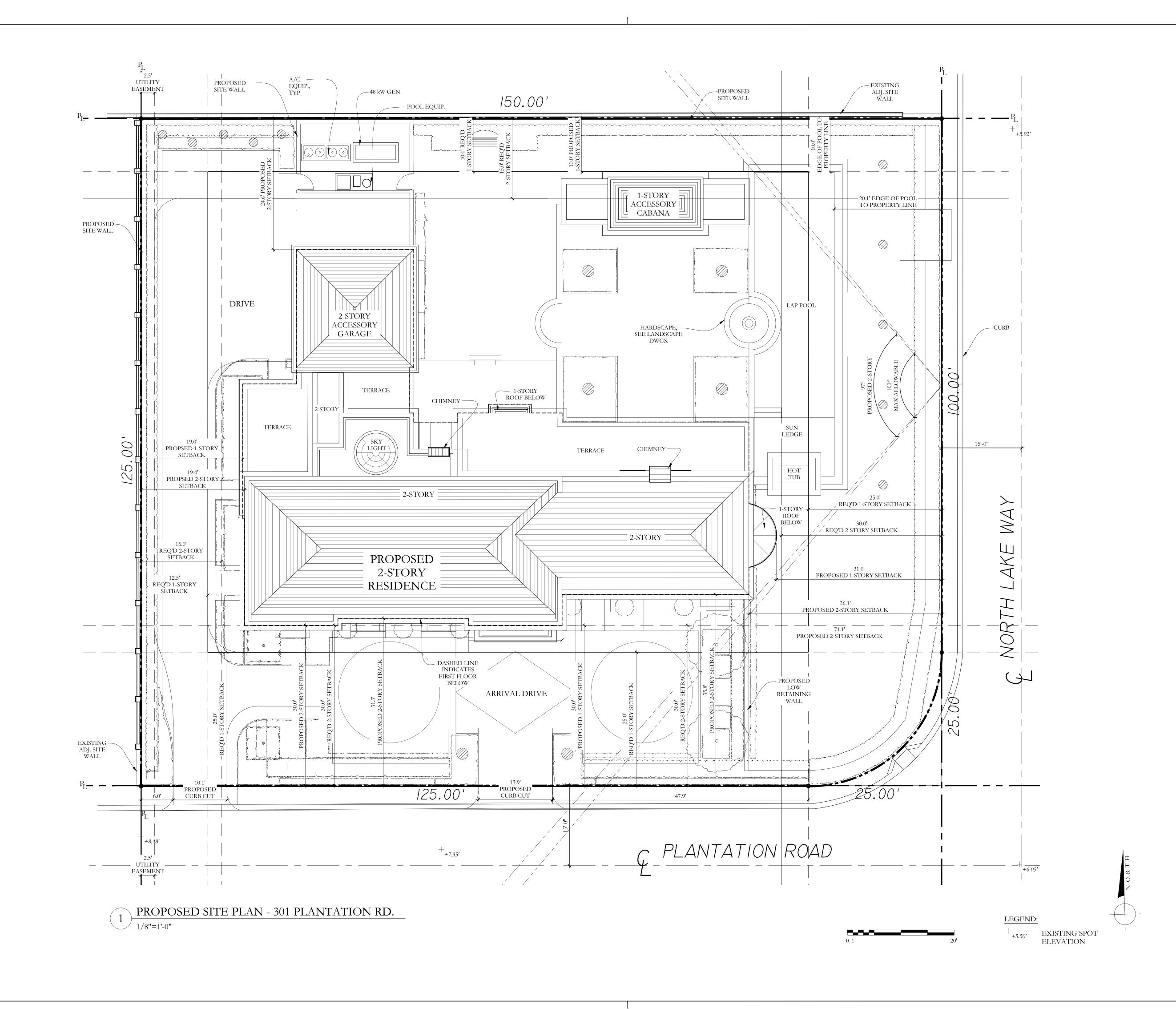
214 BRAZILIAN AVENUE, PALM BEACH 33480 TELEPHONE (561) 805-8591 FAIRFAXANDSAMMONS.COM LICENSE NO. AA26000846











DRC FINAL SUBMITTAL 04/11/2023

DRC FIRST SUBMITTAL 03/09/2023

DRC PRE-APPLICATION

ZONING CASE NUMBER:

ZON-23-062

02/20/2023

FILE NUMBER:
ARC-23-061

301 PLANTATION ROAD
PALM BEACH, FLORIDA 33480

PROPOSED SITE PLAN

SHEET TITLE

DATE
FEBRUARY 01, 2023

SCALE
1/8"=1'-0"

BY
MC, MM

FAIRFAX & SAMMONS
—— NEW YORK ~ PALM BEACH

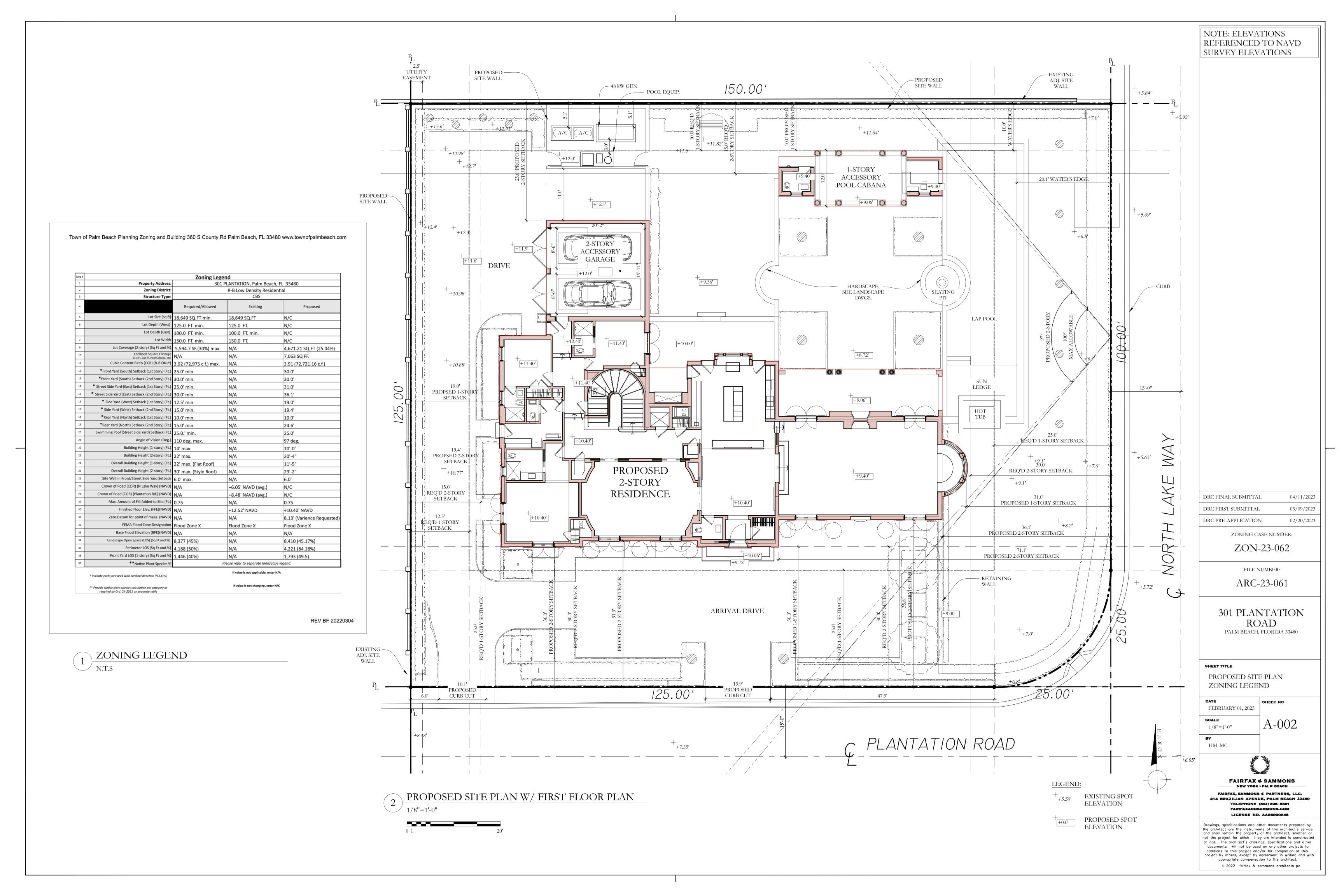
FAIRFAX, SAMMONS & PARTNERS, LLC.

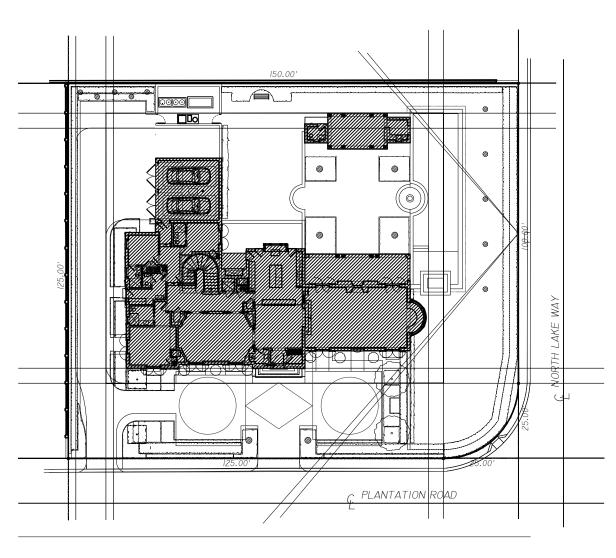
214 BRAZILIAN AVENUE, PALM BEACH 33480
TELEPHONE (561) 805-8591

LICENSE NO. AA26000846

Drawings, specifications and other documents prepared by the architect are the instruments of the architect's service and shall remain the property of the architect, whether or not the project for which they are intended is constructed or not. The architect's drawings, specifications and other documents will not be used on any other projects for additions to this project and/or for completion of this project by others, except by agreement in writing and with appropriate compensation to the architect.

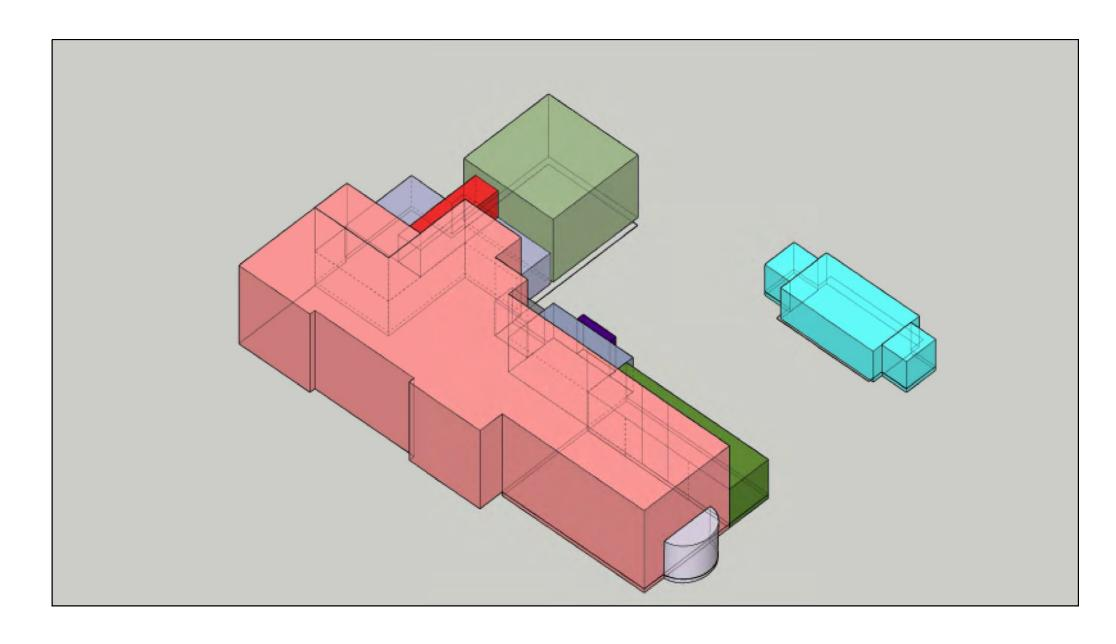
© 2022 fairfax & sammons architects pc



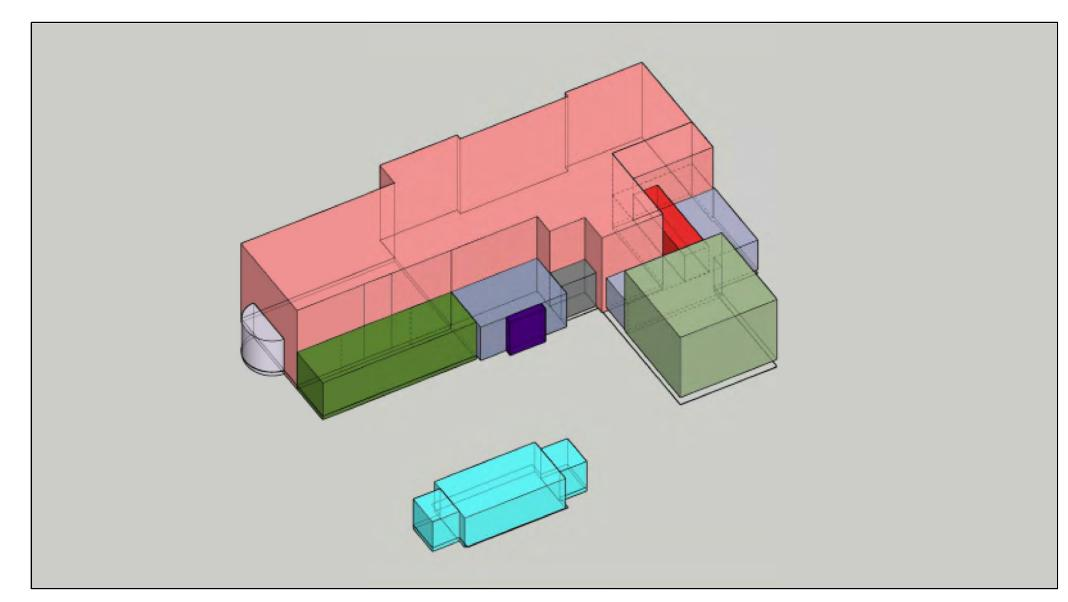


LOT COVERAGE DIAGRAM $1 \frac{1}{1/32"} = 1'-0"$

LOT AREA: 18,616 S.F. BUILT AREA: 4,671.21 S.F. (25.04%)



SOUTHEAST



NORTHWEST

2 CUBIC CONTENT DIAGRAMS
N.T.S.

	CONDITIONED	UNCONDITIONED	
FIRST FLOOR			
HOUSE INTERIOR	~3,365 FT ²		
GARAGE	\sim 484 FT ²		
LOGGIA(S)		~400 FT	
POOL CABANA		~417 FT	
SECOND FLOOR			
HOUSE INTERIOR	\sim 3,214 FT ²		
TERRACES	,	~923 FT	
SUBTOTAL	~7,063 FT²	~1,740 F7	
TOTAL AREA:		~8,803 FT	

3 AREA CALCULATIONS
N.T.S.

	MAX:	72,975.00	ft 3	253.84	ft 3 (DELTA)	COMPLIE
POOL HOUSE	8'-0"	417.46 ft ²	2930	72,721.16	2,930.00	ft 3
			Add Pool House	TOTAL CC:		
MAX	72,975.00 ft	3	69,584.39	69,791.16	3,183.84	ft 3
IARGET	3,648.00 ft	S	Less 5% Bonus	3,854.77 w/ Loggia remainder	206.77 Allowable	ilo
TARGET	2 649 00 4	2		Loggias	Difference 206.77	ft 2
TOTAL:			73,232.39	ft 3		
GARAGE 2 STORY BLDG. HT.	16'-3 1/2"	351.34 ft ²	7,879.00	ft 3		5.0
1 STORY GRILL LOGGIA HT.	9'-0"	35.97 ft ²	324.00	ft 3		
CONNECTOR BLDG. HT.	7'-0"	157.53 ft ²	782.72	ft 3		
1 STORY KITCHEN BLDG. HT.	9'-0"	229.03 ft ²	2,061.25	ft 3		
1 STORY BLDG. HT.	9'-0"	608.04 ft ²	5,472.39	ft 3	3,854.77, CU. FT	
KITCHEN BAY BLDG. HT.	9'-0"	13.14 ft ²	118.22	ft 3	UNENCLOSED FLOOR MASSE	
BAY WINDOW BLDG. HT.	9'-6"	48.24 ft ²	458.00	ft 3	TOTAL CUBIC CONTENT OF	
SUNKEN LIVING RM LOGGIA BLDG. HT.	0'-12" 10'-0"	774.74 ft ² 353.08 ft ²	780.00 3,530.77	ft 3 −		
MAIN HOUSE BLDG. HT.	20'-4"	2467.74 ft ²	51,826.04	ft 3		
PROGRAM/MASS	HEIGHT	AREA (SF)	VOLUME (CU FT)			

3.5 + [((60,000 - 18,616) / 50,000) x 0.5] 3.5 + [(41,384/ 50,000) x 0.5] 3.5 + [0.83 x 0.5] 3.5 + [0.42] 3.92 CCR OR 72,975 CU. FT.

** PURSUANT TO TOWN OF PALM BEACH ORDINANCES, SEC. 134-893(b)(13)(5): UNENCLOSED LOGGIAS, PERGOLAS, PORCHES, TERRACES AND COVERED PATIOS LOCATED ON THE FIRST FLOOR SHALL BE EXCLUDED FROM THE CALCULATION OF TOTAL CUBIC CONTENT UP TO 5% OF ALLOWABLE CUBIC CONTENT. PORTIONS OF UNENCLOSED STRUCTURES IN EXCESS OF THE 5% MAXIMUM, AS WELL AS THOSE LOCATED ABOVE THE FIRST FLOOR, SHALL BE INCLUDED IN THE CALCULATION OF TOTAL CUBIC CONTENT.

72,975 FT³ x 5% = 3,648 FT³ [EXCLUDED] 3,854.77 FT³ - 3,648 FT³ = 206.77 FT³ [INCLUDED]

SINCE THE TOTAL CUBIC CONTENT OF THE UNENCLOSED 1ST FLOOR PERGOLA, PORCH, AND VERANDA IS MORE THAN 5% OF THE ALLOWABLE CUBIC CONTENT, THE AMOUNT IN EXCESS OF 5% SHALL BE COUNTED IN THE CALCULATION OF TOTAL CUBIC CONTENT.

ALLOWABLE C.C.R. CALCULATION:

ARC-23-061 301 PLANTATION ROAD PALM BEACH, FLORIDA 33480 SHEET TITLE LOT COVERAGE & AREA CUBIC CONTENT TABULATION

FEBRUARY 01, 2023

AS NOTED

DRC FINAL SUBMITTAL

DRC FIRST SUBMITTAL

DRC PRE-APPLICATION

ZONING CASE NUMBER:

ZON-23-062

FILE NUMBER:

04/11/2023

03/09/2023

02/20/2023

HM, СМ, МС

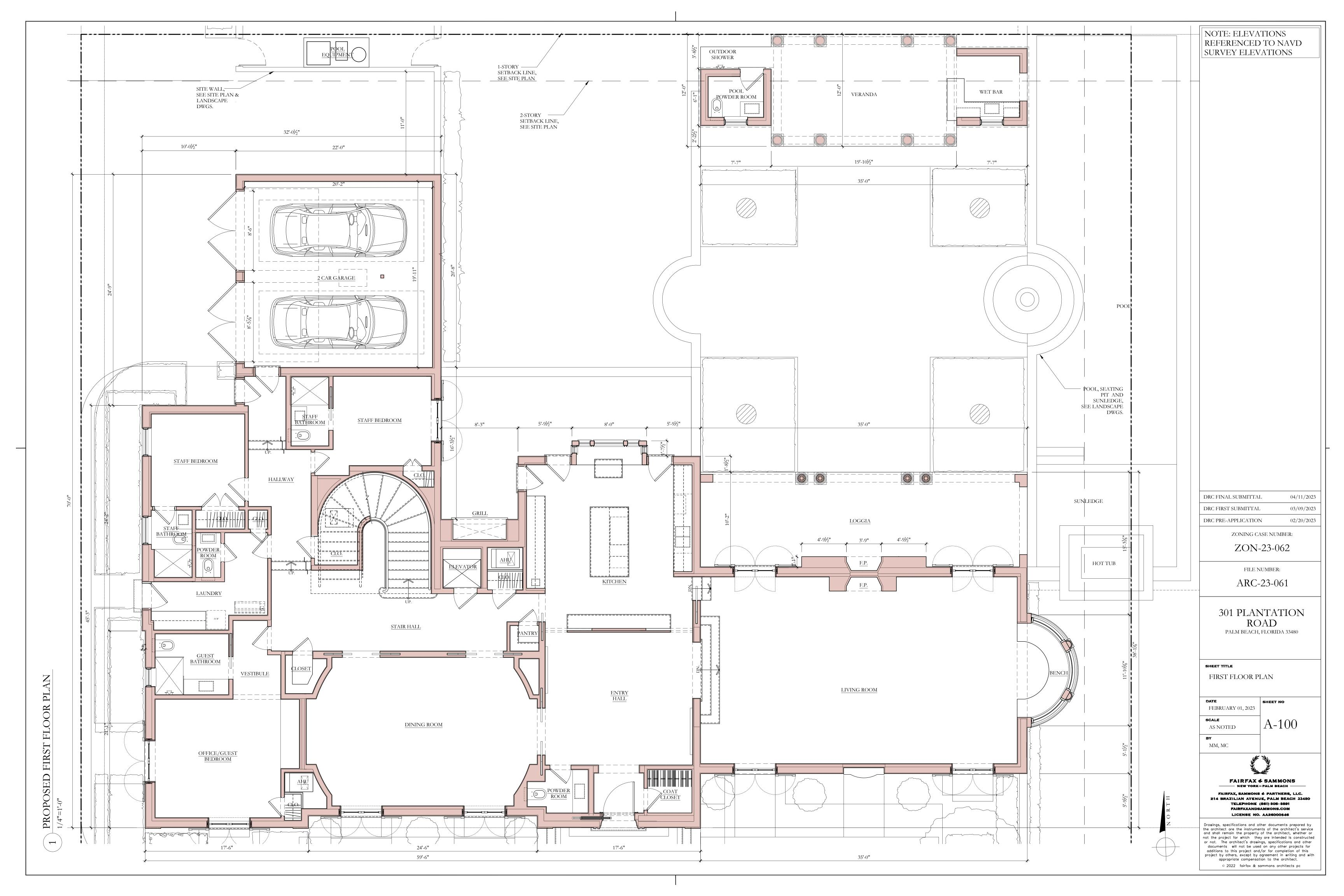
FAIRFAX & SAMMONS ----- NEW YORK~PALM BEACH

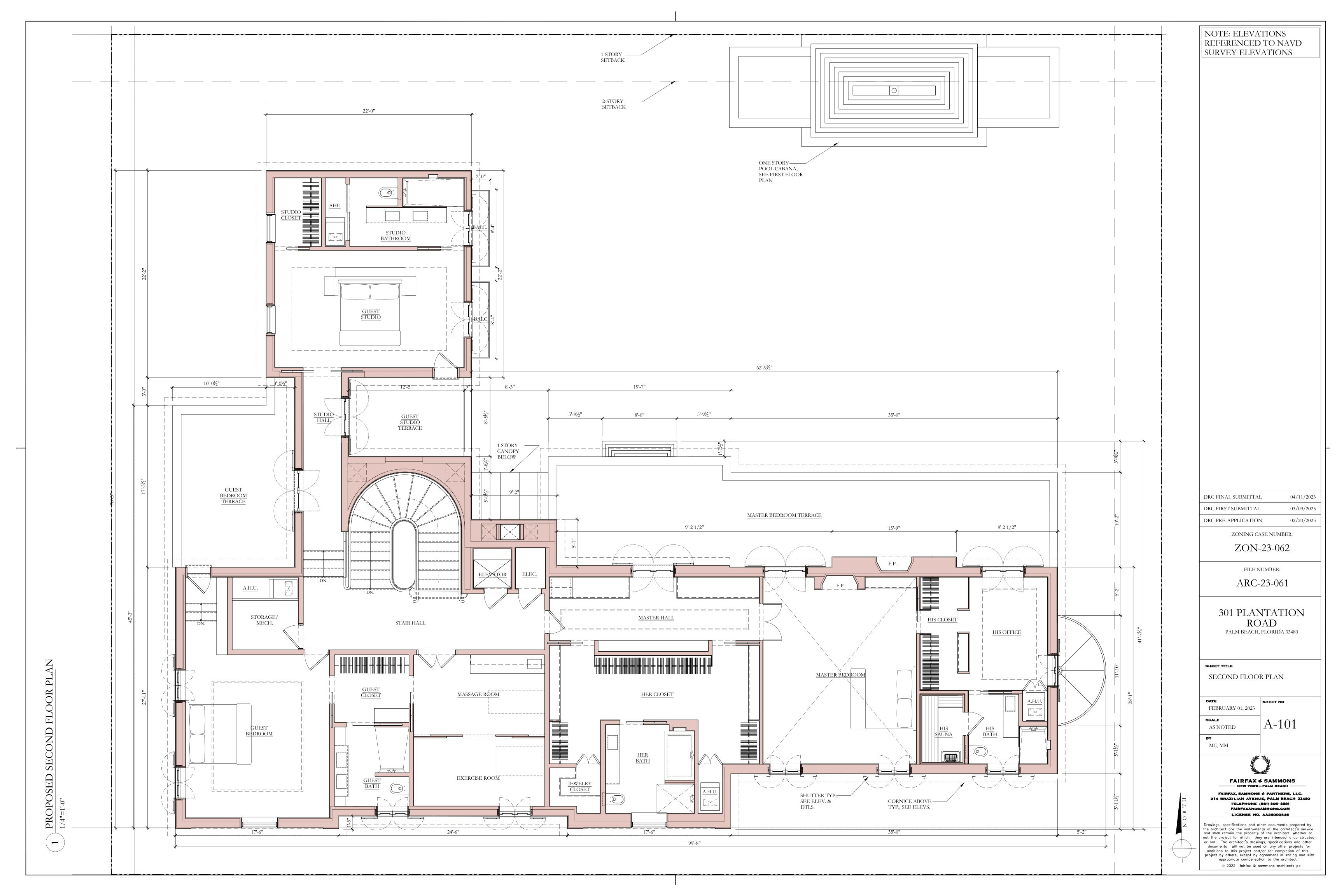
FAIRFAX, SAMMONS & PARTNERS, LLC. 214 BRAZILIAN AVENUE, PALM BEACH 33480 TELEPHONE (561) 805-8591

LICENSE NO. AA26000846

Drawings, specifications and other documents prepared by the architect are the instruments of the architect's service and shall remain the property of the architect, whether or not the project for which they are intended is constructed or not. The architect's drawings, specifications and other documents will not be used on any other projects for additions to this project services and other projects for additions to this project services and other projects for a constitution of this project services and other projects for a constitution of this project services and other projects for a constitution of the project services and other projects for a constitution of the project services and other projects for a constitution of the project services and other projects for a constitution of the project services and other projects for a constitution of the project services and other projects for a constitution of the project services and the project services and the project services are projects for a constitution of the project services and the project services and the project services are projects for a constitution of the project services and the project services are projects for a constitution of the project services and the project services are projects for a constitution of the project services are projects and the project s additions to this project and/or for completion of this project by others, except by agreement in writing and with appropriate compensation to the architect. © 2022 fairfax & sammons architects pc

4 CUBIC CONTENT TABULATION
N.T.S.

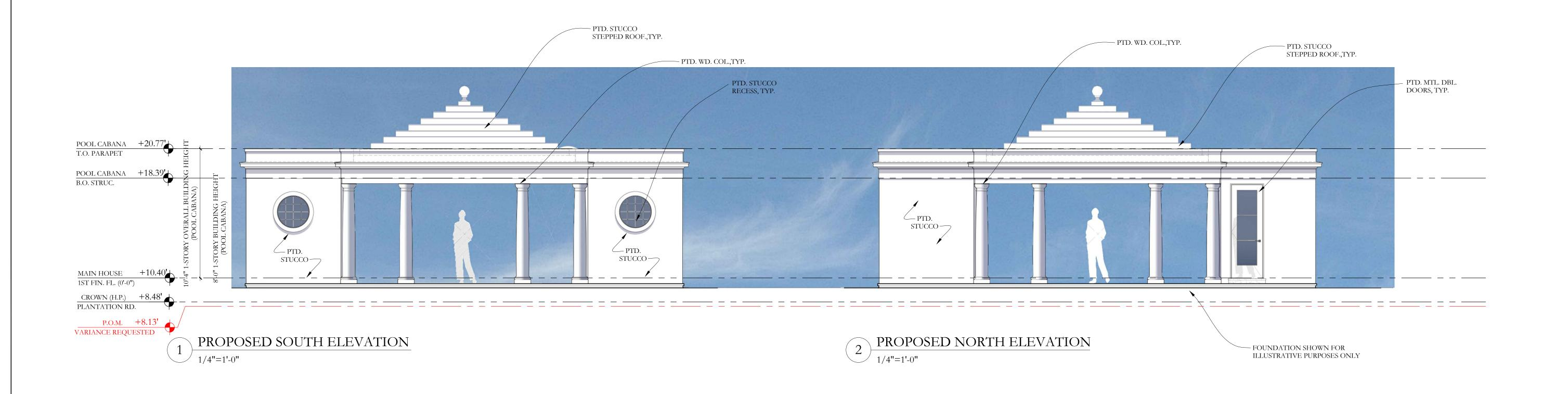









NOTE: ELEVATIONS REFERENCED TO NAVD SURVEY ELEVATIONS





DRC FINAL SUBMITTAL 04/11/2023

DRC FIRST SUBMITTAL 03/09/2023

DRC PRE-APPLICATION 02/20/2023

ZONING CASE NUMBER:

ZON-23-062

FILE NUMBER:

ARC-23-061

301 PLANTATION ROAD

PALM BEACH, FLORIDA 33480

POOL CABANA ELEVATIONS

DATE
FEBRUARY 01, 2023

FEBRUARY 01,

SCALE
AS NOTED

BY
MC

A-112

SHEET NO



FAIRFAX & SAMMONS

NEW YORK - PALM BEACH

FAIRFAX, SAMMONS & PARTNERS, LLC.

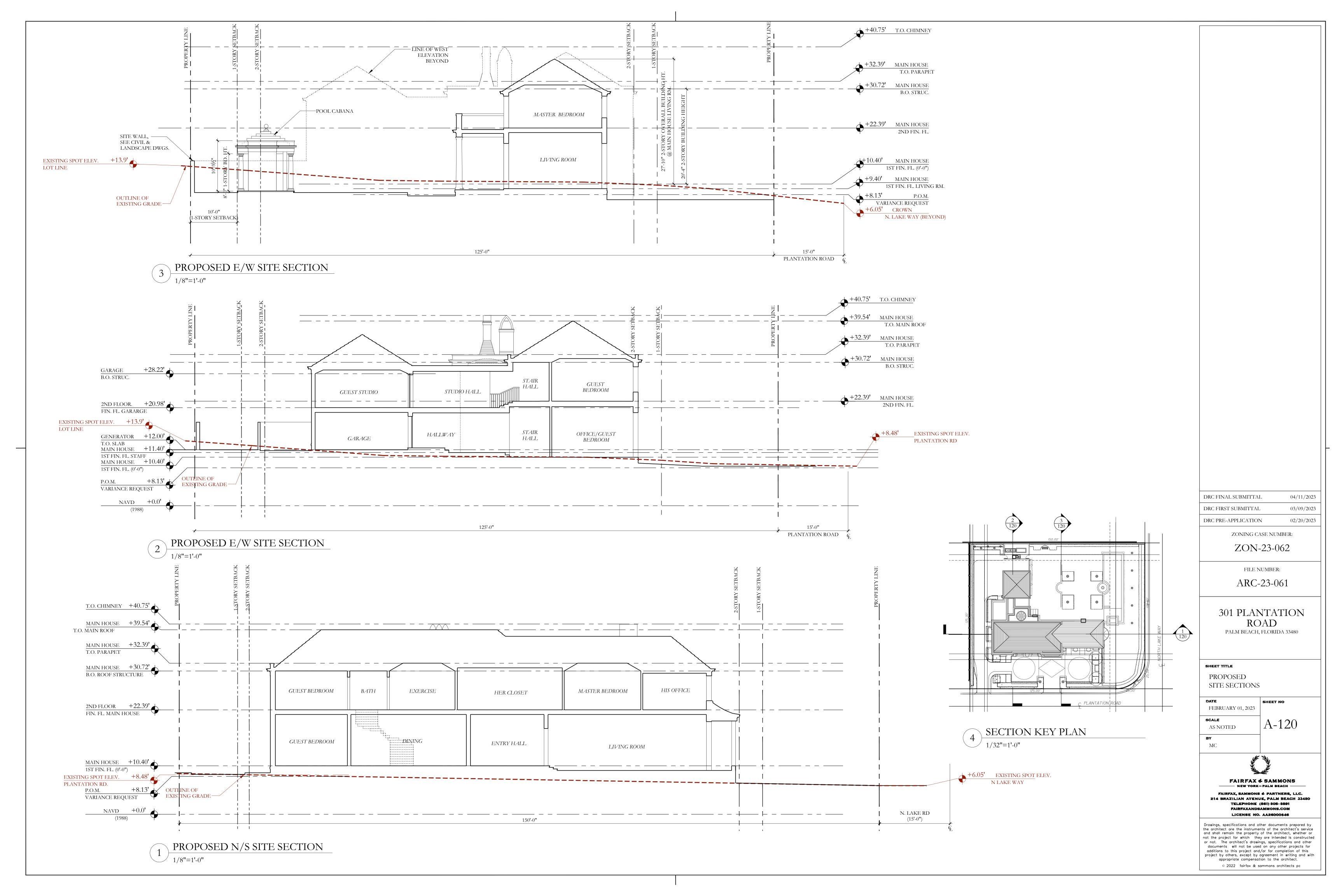
214 BRAZILIAN AVENUE, PALM BEACH 33480

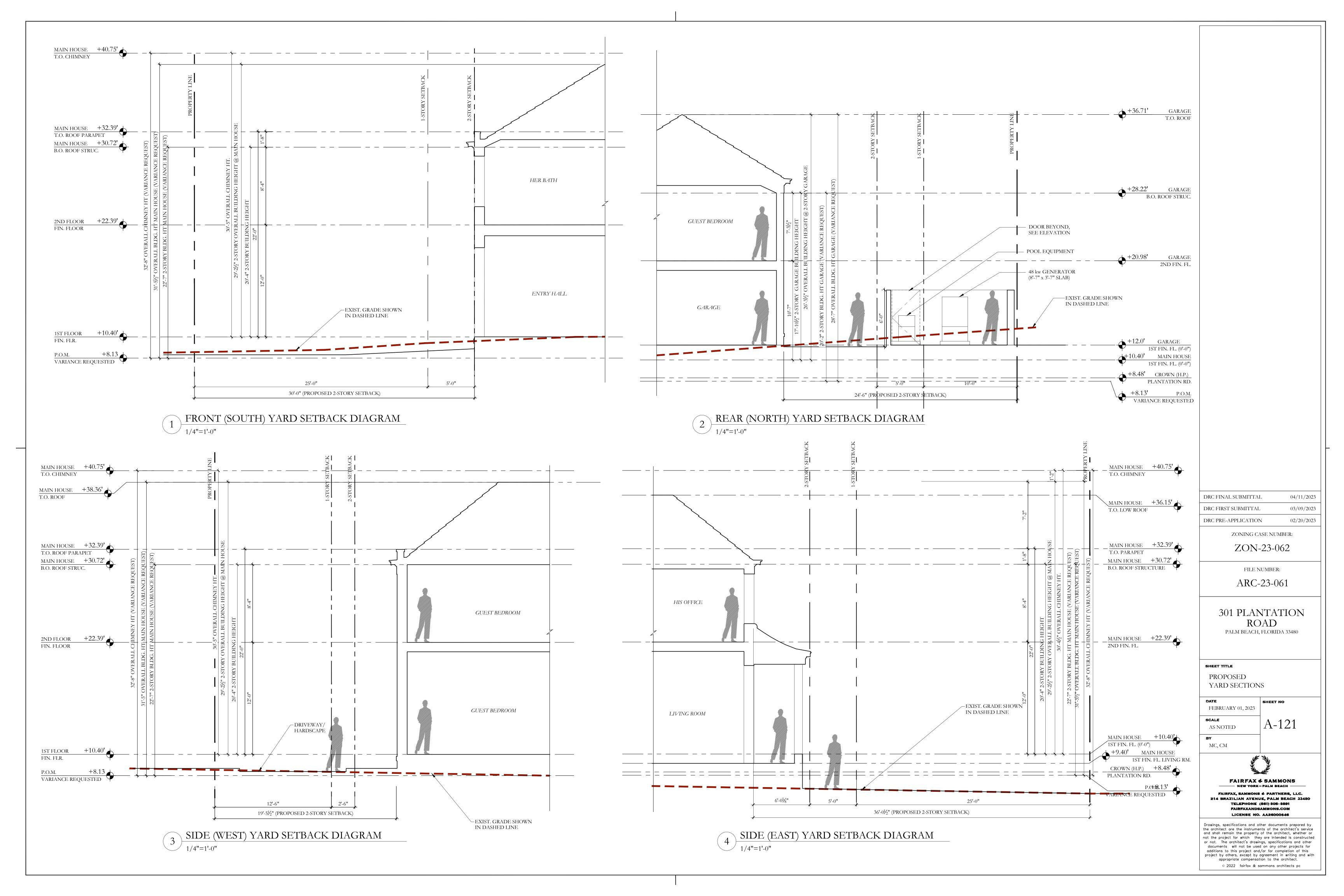
Drawings, specifications and other documents prepared by the architect are the instruments of the architect's service and shall remain the property of the architect, whether or not the project for which they are intended is constructed or not. The architect's drawings, specifications and other

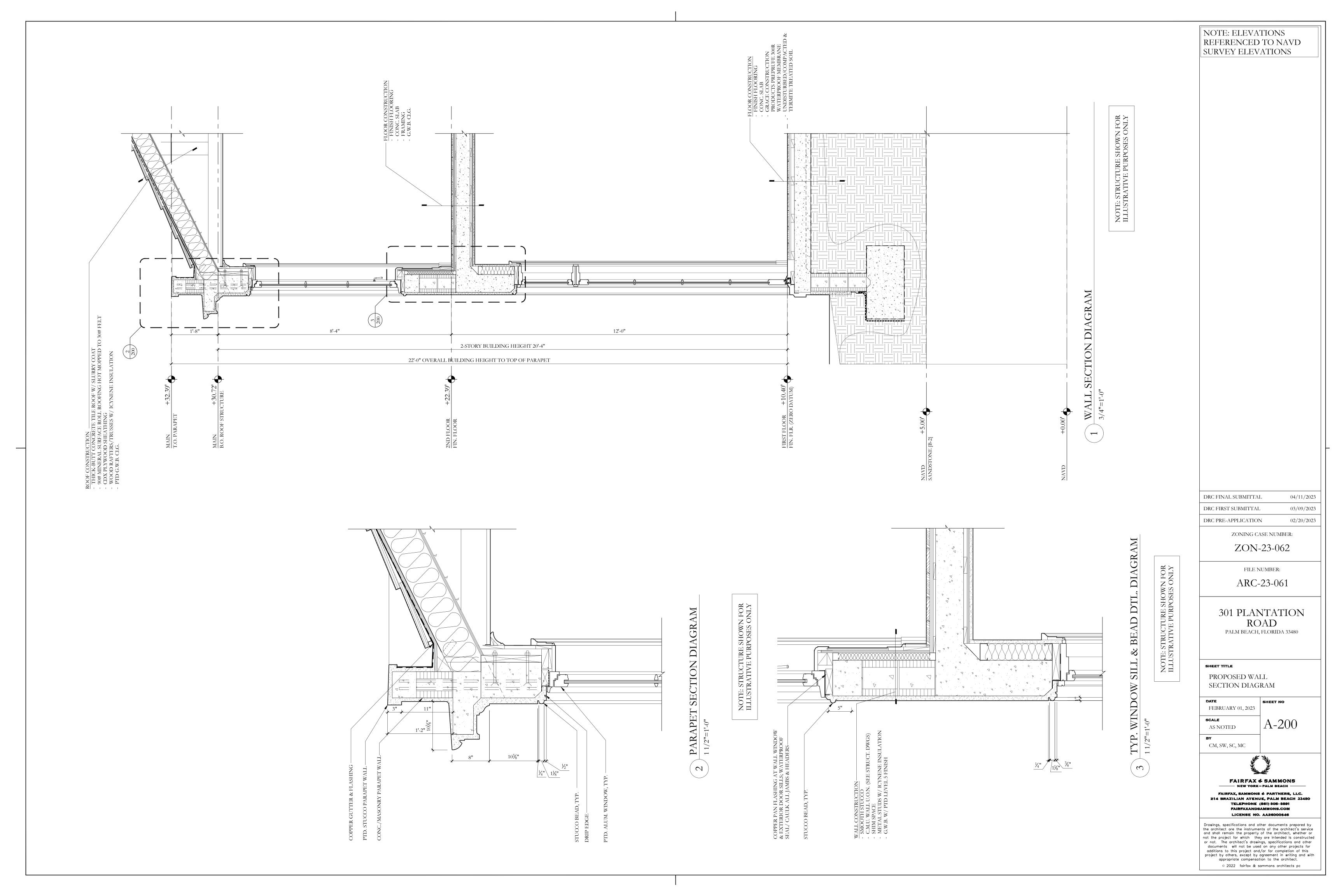
TELEPHONE (561) 805-8591

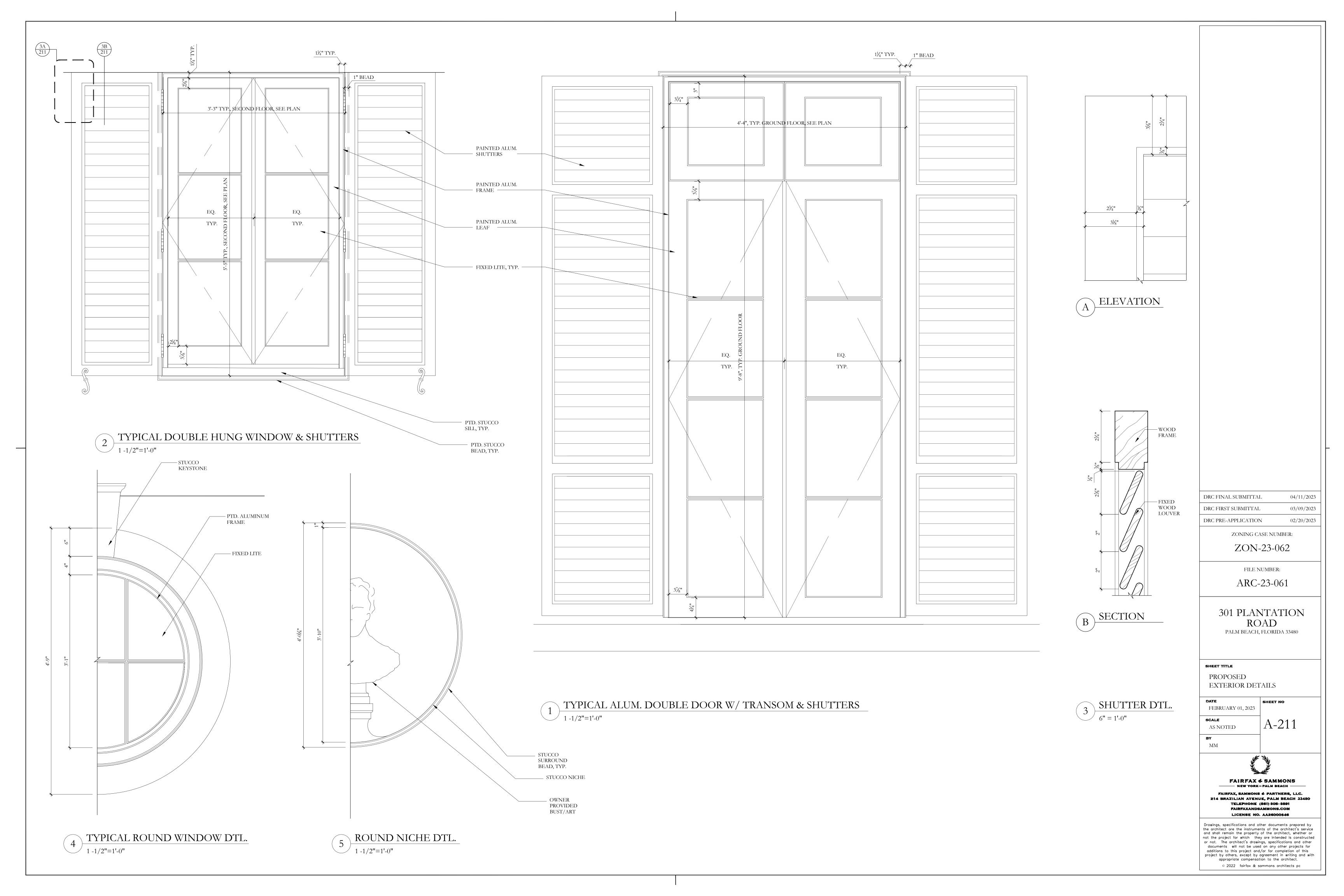
and shall remain the property of the architects, whether or not the project for which they are intended is constructed or not. The architect's drawings, specifications and other documents will not be used on any other projects for additions to this project and/or for completion of this project by others, except by agreement in writing and with appropriate compensation to the architect.

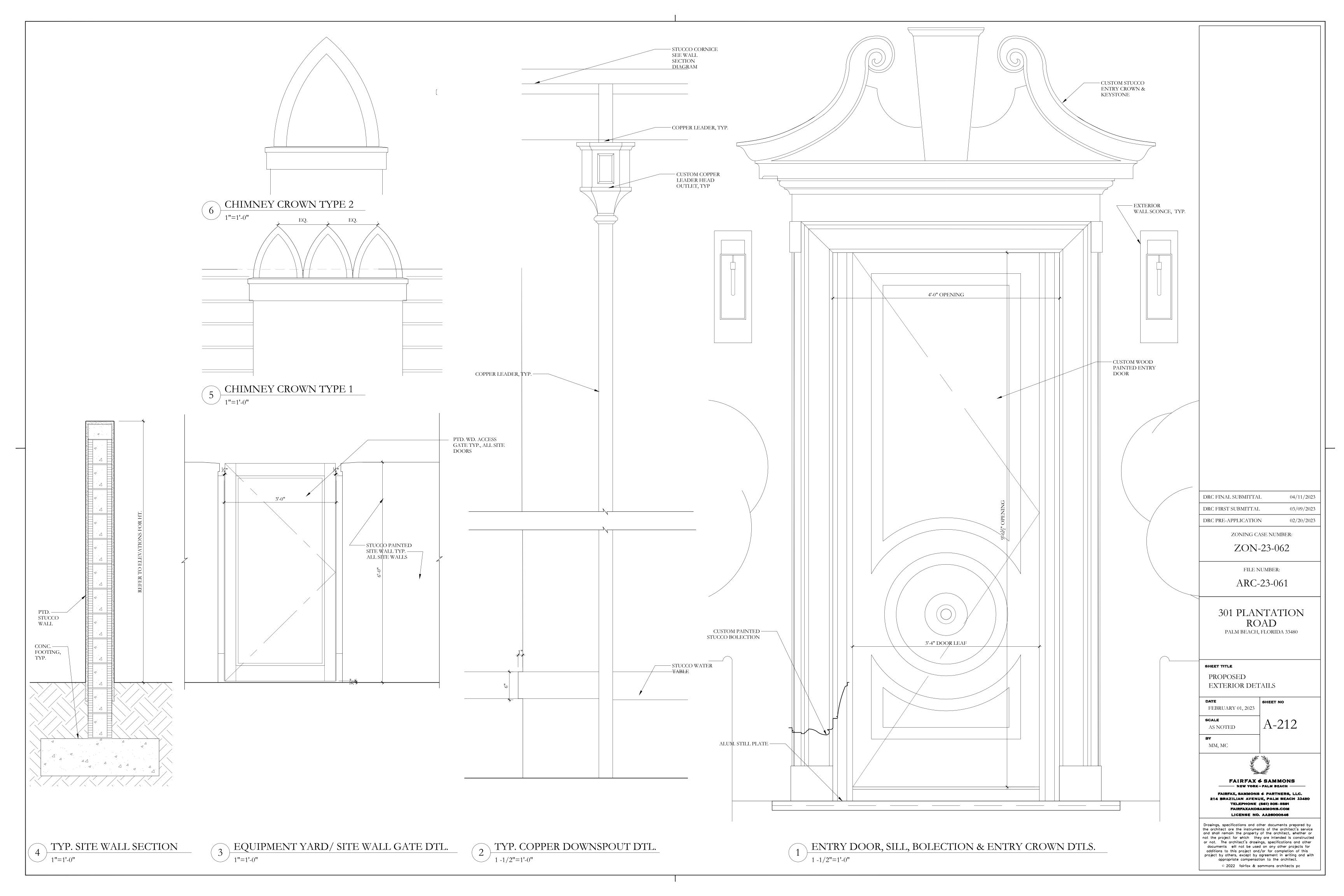
© 2022 fairfax & sammons architects pc

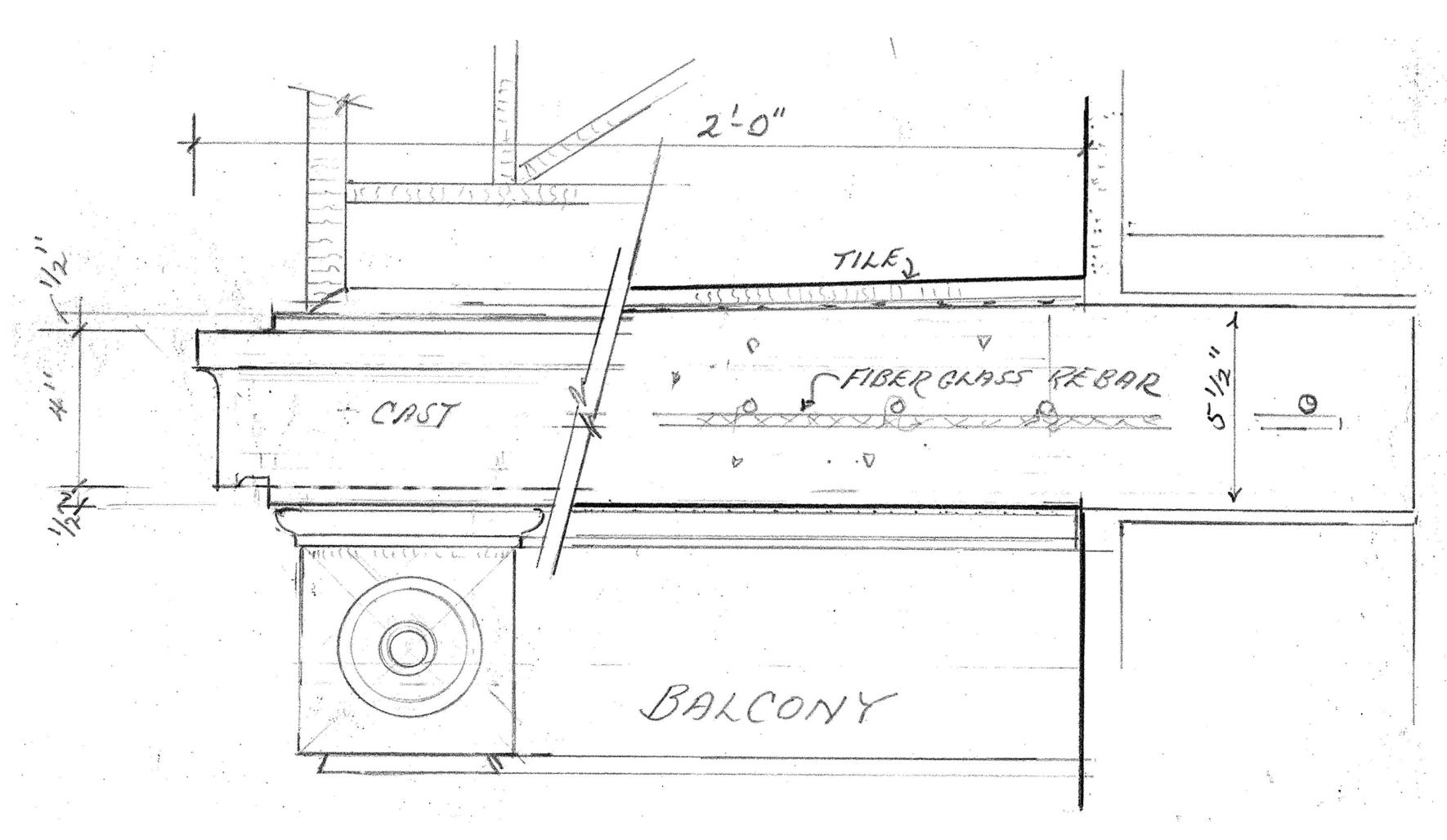




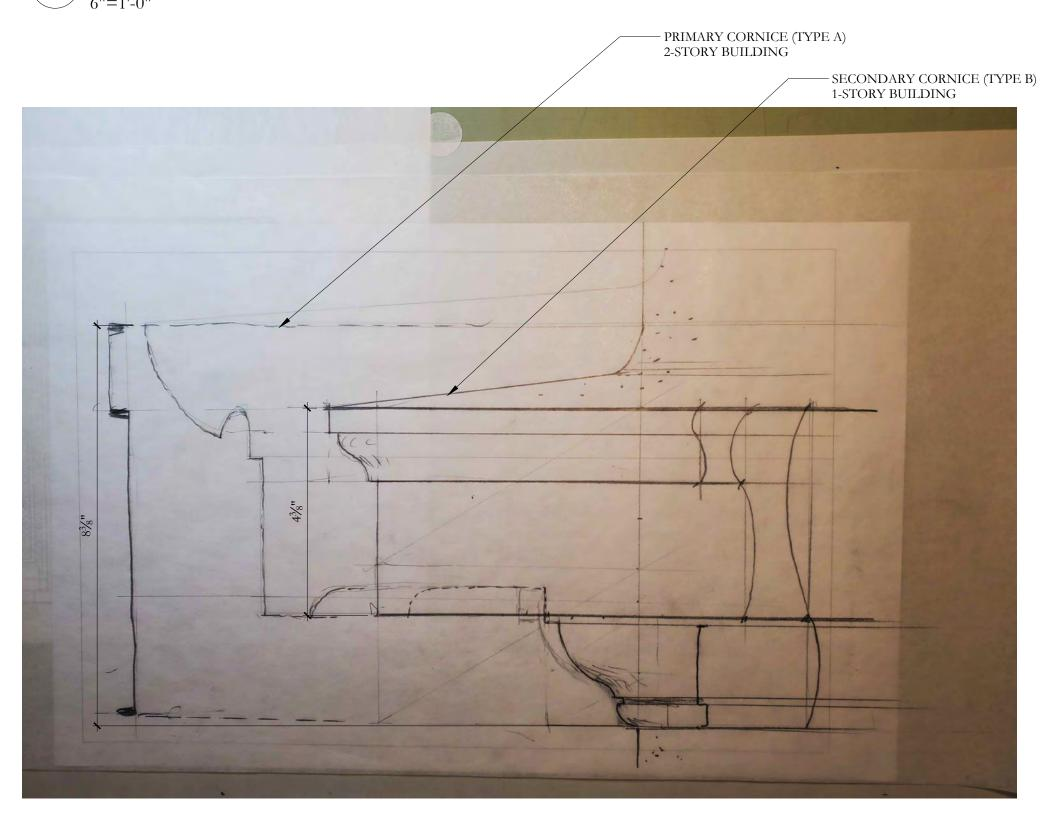








TYP. GARAGE BALCONY DTL.



1 TYP. CORNICE TYPE (A) & (B) 6"=1'-0"

DRC FINAL SUBMITTAL 04/11/2023

DRC FIRST SUBMITTAL 03/09/2023

DRC PRE-APPLICATION 02/20/2023

ZON-23-062

FILE NUMBER:

ZONING CASE NUMBER:

301 PLANTATION ROAD

ARC-23-061

PALM BEACH, FLORIDA 33480

SHEET TITLE

PROPOSED
EXTERIOR DETAILS

SCALE
AS NOTED

BY
MC



FAIRFAX & SAMMONS

NEW YORK~PALM BEACH

FAIRFAX, SAMMONS & PARTNERS, LLC.

214 BRAZILIAN AVENUE, PALM BEACH 33480

TELEPHONE (561) 805-8591

FAIRFAXANDSAMMONS.COM

Drawings, specifications and other documents prepared by the architect are the instruments of the architect's service and shall remain the property of the architect, whether or not the project for which they are intended is constructed or not. The architect's drawings, specifications and other documents will not be used on any other projects for additions to this project and/or for completion of this project by others, except by agreement in writing and with appropriate compensation to the architect.

© 2022 fairfax & sammons architects pc

LICENSE NO. AA26000846




PAINTED STUCCO WALLS FARROW & BALL - WIMBORNE WHITE 239



ALUMINUM DOORS WHITE- TO MATCH F&B WIMBORNE WHITE 239



ALUMINUM WINDOWS WHITE- TO MATCH F&B WIMBORNE WHITE 239



WHITE- TO MATCH F&B WIMBORNE WHITE 239



SITE WALL @ ARRIVAL DRIVE PAINTED STUCCO - FARROW & BALL - POINTING



CONCRETE TILE ROOF W/ COPPER GUTTERS WHITE



PAINTED ENTRY DOOR FARROW & BALL - OFF-BLACK NO. 57 - GLOSS



CORAL STONE PAVERS ARRIVAL DRIVE, SITE PATHS, TERRACE PAVERS



BRISA MAR LIMESTONE ARCHITECTURAL SITE STONEWORK



ARCHITECTURAL LIGHTING POWDER COATED BLACK/ DARK BRONZE

DRC FINAL SUBMITTAL 04/11/2023 DRC FIRST SUBMITTAL 03/09/2023 DRC PRE-APPLICATION 02/20/2023 ZONING CASE NUMBER:

FILE NUMBER:

ARC-23-061

ZON-23-062

301 PLANTATION ROAD

PALM BEACH, FLORIDA 33480

MATERIALS & COLORS PALETTE

FEBRUARY 01, 2023 AS NOTED



FAIRFAX & SAMMONS 214 BRAZILIAN AVENUE, PALM BEACH 33480

TELEPHONE (561) 805-8591

Drawings, specifications and other documents prepared by



1 PLANTATION ROAD NORTHWEST VIEW



2 PLANTATION RD NORTH EAST VIEW
NOT TO SCALE

NOTE: LANDSCAPE
CROPPED FOR
ILLUSTRATIVE PURPOSES;
REFER TO LANDSCAPE
DRAWINGS FOR PLANTING
AND HARDSCAPE

DRC FINAL SUBMITTAL 04/11/2023

DRC FIRST SUBMITTAL 03/09/2023

DRC PRE-APPLICATION 02/20/2023

ZONING CASE NUMBER:

ZON-23-062

FILE NUMBER:

ARC-23-061

301 PLANTATION ROAD

PALM BEACH, FLORIDA 33480

SHEET TITLE

BUILDING RENDERS

FEBRUARY 01, 2023

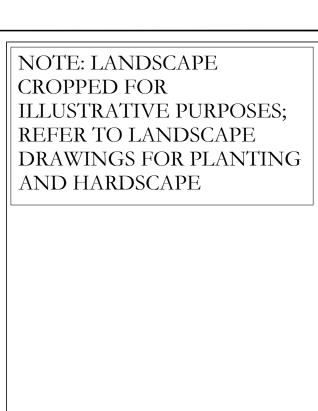
SCALE AS NOTED

AS NO



LICENSE NO. AA26000846

FAIRFAX, SAMMONS & PARTNERS, LLC.
214 BRAZILIAN AVENUE, PALM BEACH 33480
TELEPHONE (561) 805-8591
FAIRFAXANDSAMMONS.COM





N LAKE WAY SOUTHWEST VIEW

DRC FINAL SUBMITTAL 04/11/2023 DRC FIRST SUBMITTAL 03/09/2023 DRC PRE-APPLICATION 02/20/2023

ZON-23-062

ZONING CASE NUMBER:

FILE NUMBER: ARC-23-061

301 PLANTATION ROAD

PALM BEACH, FLORIDA 33480

SHEET TITLE

BUILDING RENDERS

FEBRUARY 01, 2023

SCALE AS NOTED

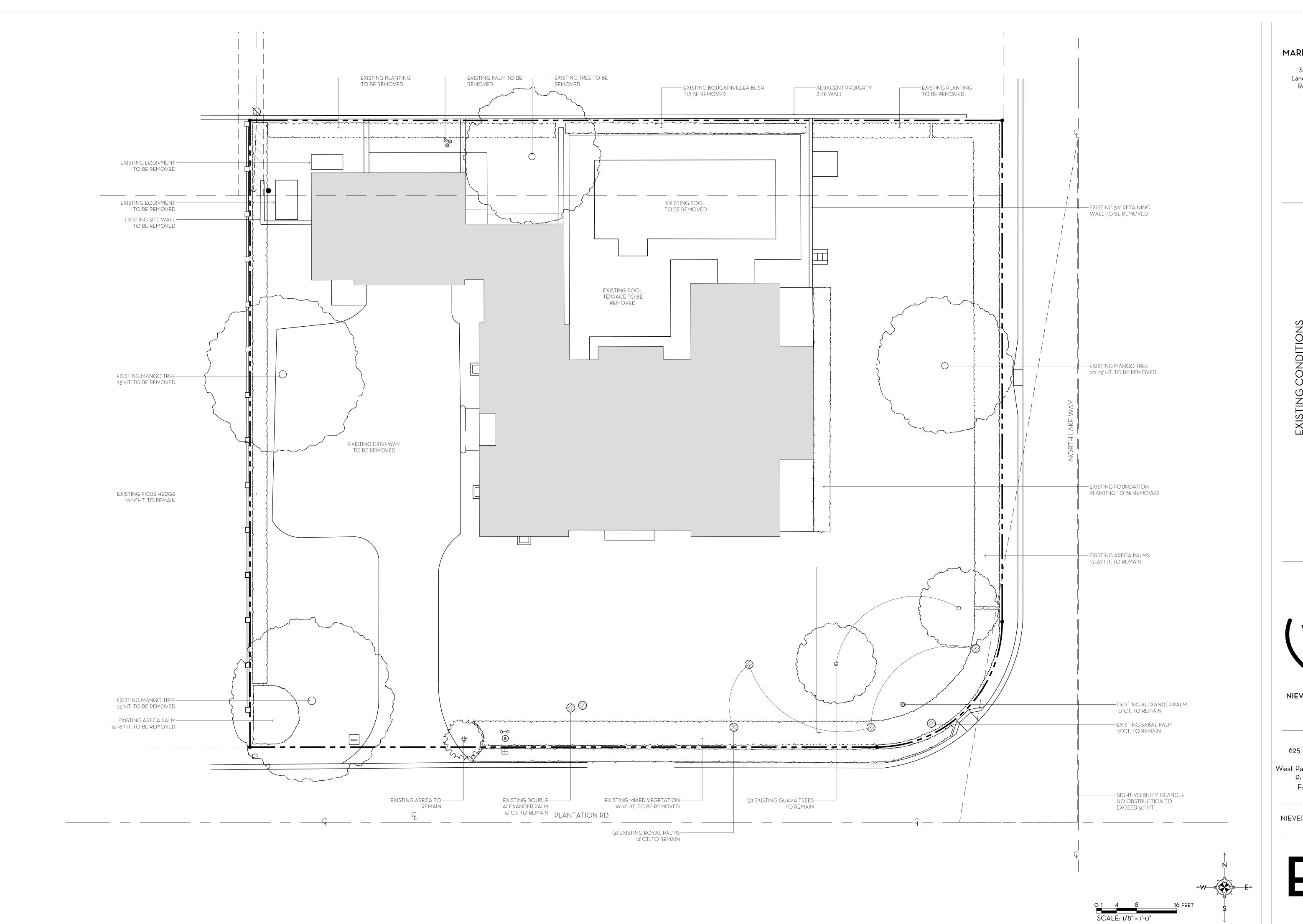


FAIRFAX & SAMMONS ----- NEW YORK~PALM BEACH

FAIRFAX, SAMMONS & PARTNERS, LLC. 214 BRAZILIAN AVENUE, PALM BEACH 33480 TELEPHONE (561) 805-8591 FAIRFAXANDSAMMONS.COM

Drawings, specifications and other documents prepared by the architect are the instruments of the architect's service and shall remain the property of the architect, whether or not the project for which they are intended is constructed or not. The architect's drawings, specifications and other documents will not be used on any other projects for additions to this project and/or for completion of this project by others, except by agreement in writing and with appropriate compensation to the architect. © 2022 fairfax & sammons architects pc

LICENSE NO. AA26000846



State of Florida Landscape Architect Registration No. 6666856

ROAD

ATATION RO

301 PLAN


NIEVERA WILLIAMS DESIGN

625 N. Flagler Drive Suite 502 West Palm Beach, FL 33401 P: 561-659-2820 F: 561-659-2113





State of Florida Landscape Architect Registration No. 6666856



NIEVERA WILLIAMS DESIGN

625 N. Flagler Drive Suite 502 West Palm Beach, FL 33401 P: 561-659-2820 F: 561-659-2113



State of Florida Landscape Architect Registration No. 6666856

0-1= "91,

<u>(</u>

ON ROAL

1 BEACH, FLORII

AN PEACH

DRII 2023



NIEVERA WILLIAMS
DESIGN

625 N. Flagler Drive Suite 502 West Palm Beach, FL 33401 P: 561-659-2820 F: 561-659-2113





State of Florida Landscape Architect Registration No. 6666856

301 PL



NIEVERA WILLIAMS
DESIGN

625 N. Flagler Drive Suite 502 West Palm Beach, FL 33401 P: 561-659-2820 F: 561-659-2113



State of Florida Landscape Architect Registration No. 6666856

301 PL

11 APRIL 2023 - FINAL DROP OFF
27 MARCH 2023 - FINAL SUBMITTAL
09 MARCH 2023 - FIRST SUP



NIEVERA WILLIAMS
DESIGN

625 N. Flagler Drive Suite 502 West Palm Beach, FL 33401 P: 561-659-2820 F: 561-659-2113



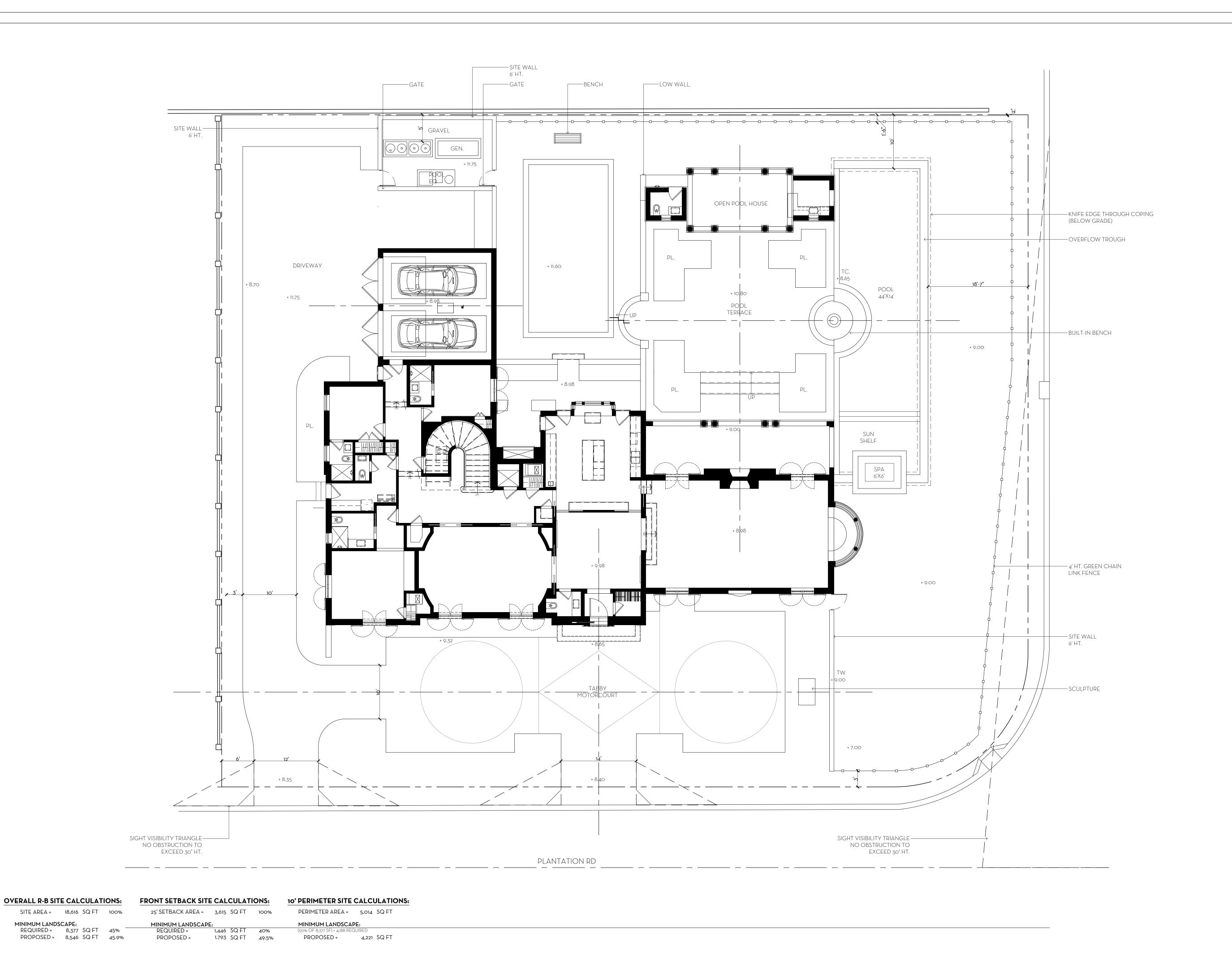
State of Florida Landscape Architect Registration No. 6666856



NIEVERA WILLIAMS
DESIGN

625 N. Flagler Drive Suite 502 West Palm Beach, FL 33401 P: 561-659-2820 F: 561-659-2113

NIEVERAWILLIAMS.COM



State of Florida Landscape Architect

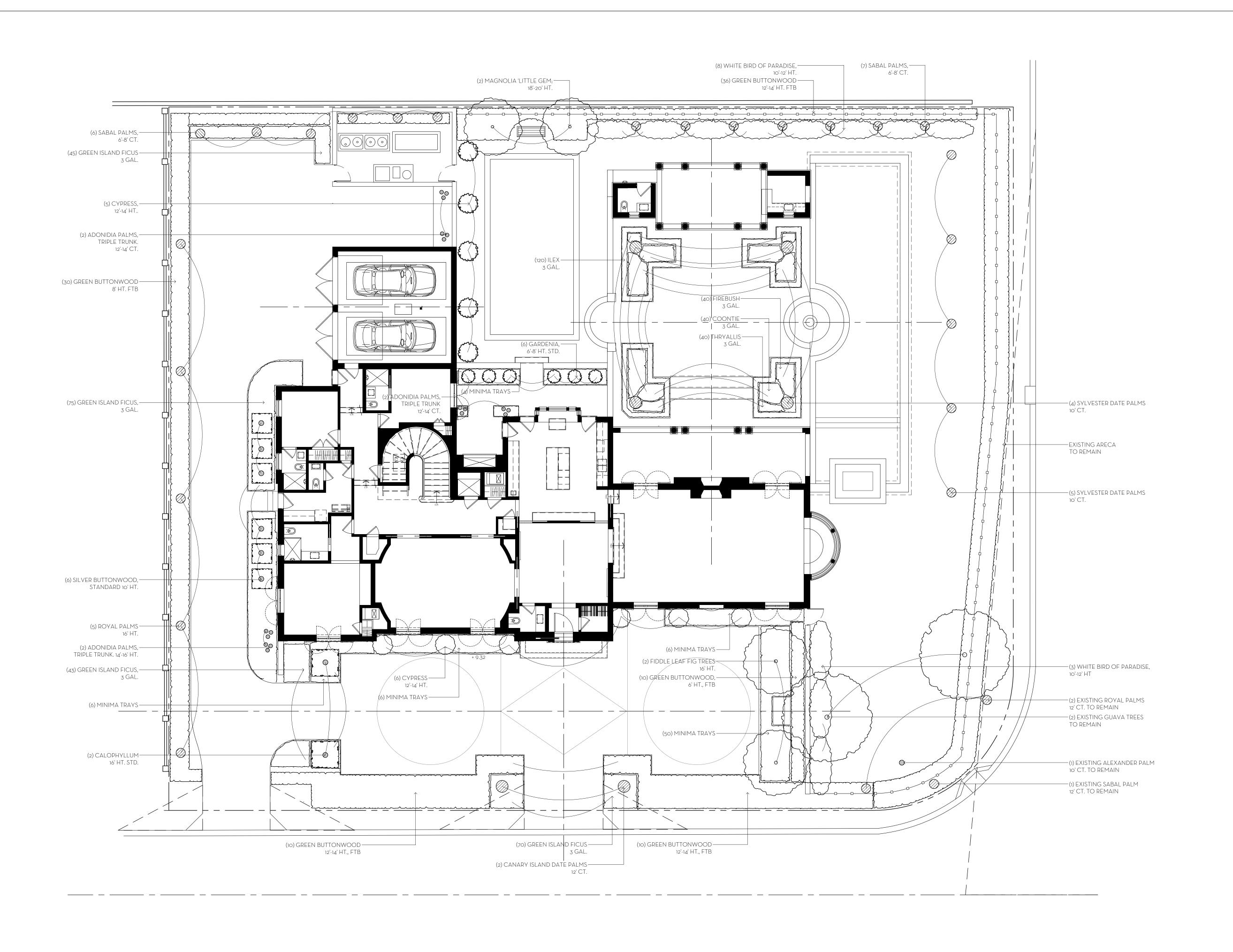
Registration No. 6666856

NIEVERA WILLIAMS DESIGN

625 N. Flagler Drive Suite 502 West Palm Beach, FL 33401 P: 561-659-2820 F: 561-659-2113

NIEVERAWILLIAMS.COM





State of Florida Landscape Architect Registration No. 6666856


CALE: 1/8" = 1'-0

<u>1</u>

TION ROA

OT PLANTA
ROPOFF PALM BEAC

APRIL 2023 - FINAL DROP MARCH 2023 - FINAL SU 9 MARCH 2023 - FIRST SU

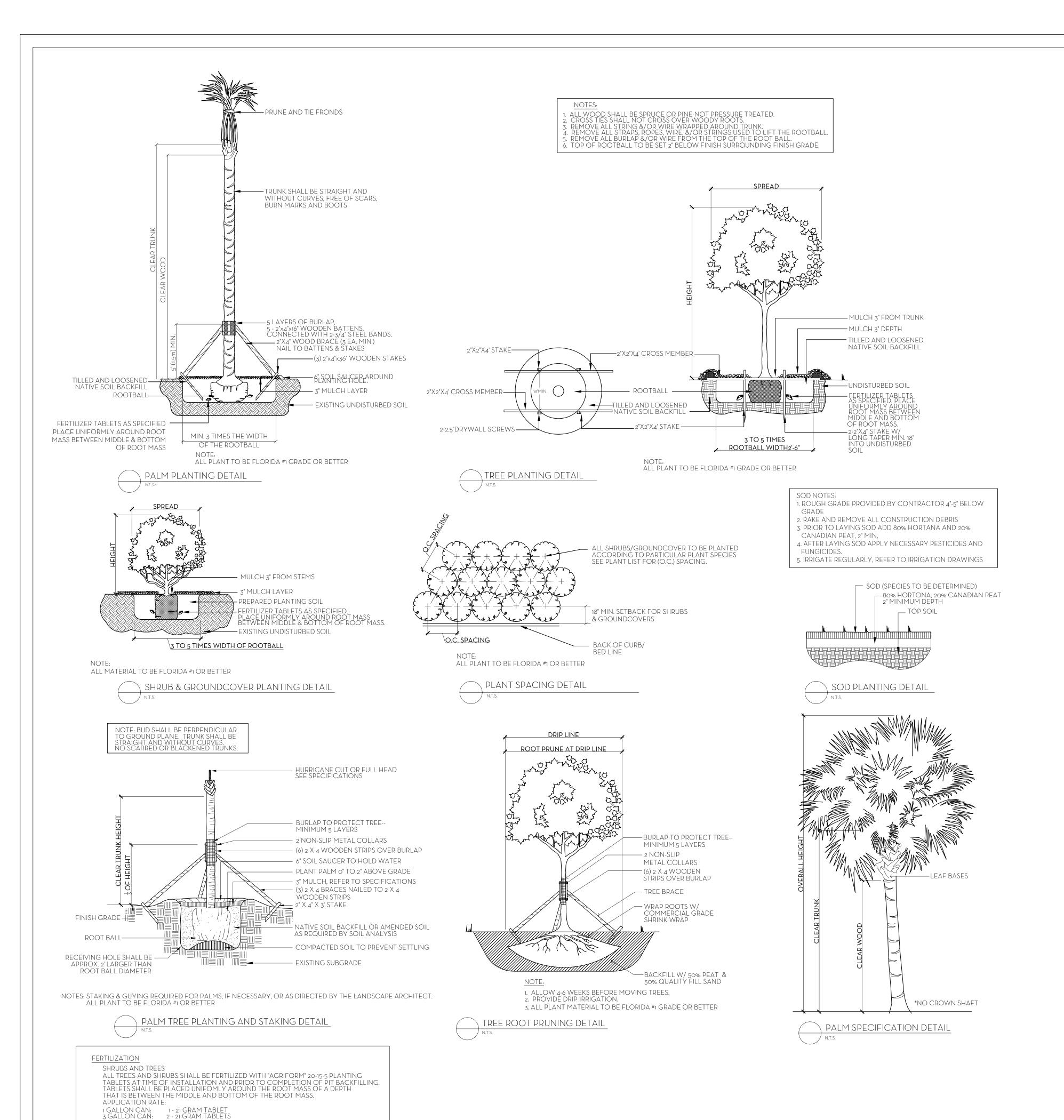


NIEVERA WILLIAMS DESIGN

625 N. Flagler Drive
Suite 502
West Palm Beach, FL 33401
P: 561-659-2820
F: 561-659-2113

NIEVERAWILLIAMS.COM





5 GALLON CAN: 3 - 21 GRAM TABLETS 7 GALLON CAN: 4 - 21 GRAM TABLETS

7 - 21 GRAM TABLETS

3 - 21 GRAM TABLETS EACH 1/2" OF CALIPER

ALL GROUNDCOVER AREAS SHALL RECEIVE FERTILIZATION WITH "OZMOCOTE"

TIME RELEASE FERTILIZER AS PER MANUFACTURER'S SPECIFICATIONS.

TREES:

PALMS:

GROUNDCOVER AREAS



Item No. Common Name

301 PLANTATION RD, PALM BEACH, FL


Native Specification

Qty

April 10, 2023

TREES 1 CALOPHYLLUM 16' HT. STD Calophyllum antillanum 2 FIDDLE LEAF FIG TREE **✓** 16' HT. Ficus lyrata 3 SILVER BUTTONWOOD **✓** 10′ HT. Conocarpus erectus 4 MAGNOLIA "LITTLE GEM" Magnolia grandiflora 18'-20' HT. 12 67% PALMS 5 FOXTAIL PALM 16' GW. Wodyetia bifurcata 5 SABAL PALM Sabal palmetto ✓ 6'-8' CT. 12' CT. 6 CANARY DATE PALM 7 SYLVESTER DATE PALM 10' CT. Phoenix sylvestris 12'-14' CT ADONIDIA PALM Veitchia merrillii ADONIDIA PALM 14'-16' CT Veitchia merrillii 35 37% HEDGE/SHRUB WHITE BIRDS OF PARADISE Strelitzia nicolai 11 10'-12' HT. 8 GREEN BUTTONWOOD ✓ 12'-14' HT., FTB Conocarpus erectus 9 GREEN BUTTONWOOD ✓ 8' HT., FTB Conocarpus erectus 10 GREEN BUTTONWOOD ✓ 6' HT., FTB Conocarpus erectus 11 GARDENIA 6'-8' HT. STD Gardenia jasminoides 13 CYPRESS 12'-14' HT. Taxodium distichum 124 77% GROUND COVER/VINES 14 GREEN ISLAND FICUS 233 Ficus mícrocarpa 18 ILEX llex cassine 19 MINIMA TRAYS Trachelospermum asiaticum 72 21 FIREBUSH HAMELIA PATENS ✓ 3GAL. 22 COONTIE ZAMIA PUMILLA ~ 3 GAL. 23 THRYALLIS GALPHIMIA GRACILIS ✓ 3 GAL. 545 44% SOD 24 ZOYSIA Contractor to (VIF)

Botanical Name



Landscape Legend 301Plantation Rd **Property Address:** Required Proposed Lot Size (sq f 18,616 Landscape Open Space (LOS) (Sq Ft and % 8,377 (45%) 8,410 (45.17%) Perimeter LOS (Sq Ft and % 4,221 (84.18%) 4,188 (50%) Front Yard LOS (Sq Ft and %) 1,446 (40%) 1,793 (49.5%) Native* Trees % 35% 67% Native* Palms % 35% 37% Native* Shrubs % 35% 77% 35% 44% Native* Vines / Ground Cover 9

*To determine appropriate native vegetation, the <u>Institute for Regional Conservation ("IRC"), Natives for Your</u>

<u>Neighborhood</u> guide shall be used.

This table shall be included on the landscape species index sheet as prepared by a licensed landscape architect

REV BF 20220304


MARIO F. NIEVERA

State of Florida Landscape Architect Registration No. 6666856

AND DETAILS

TION ROAD

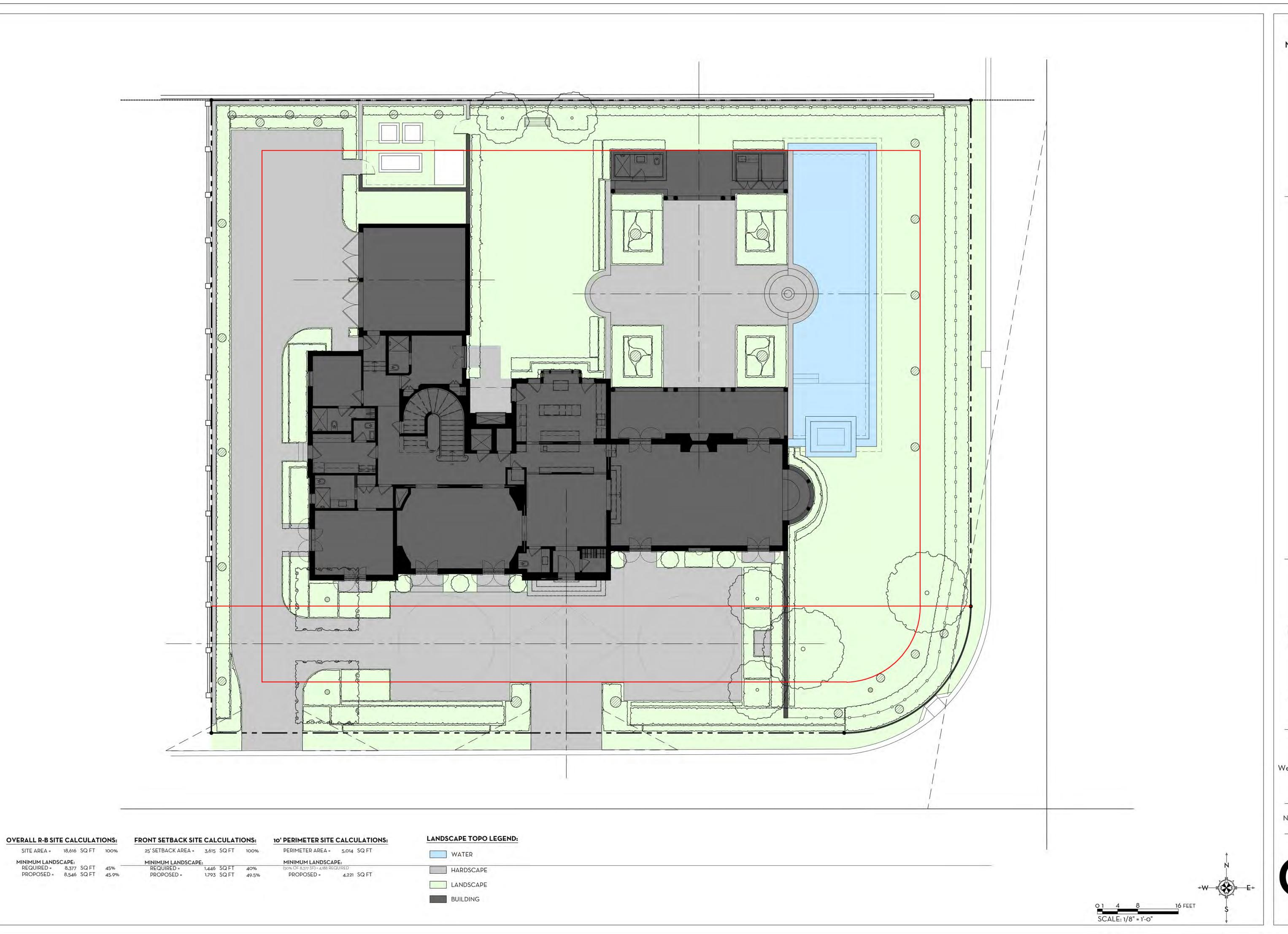
SOI PLAN
FINAL DROP OFF
3 - FINAL SUBMITTAL



NIEVERA WILLIAMS DESIGN

625 N. Flagler Drive Suite 502 West Palm Beach, FL 33401 P: 561-659-2820 F: 561-659-2113





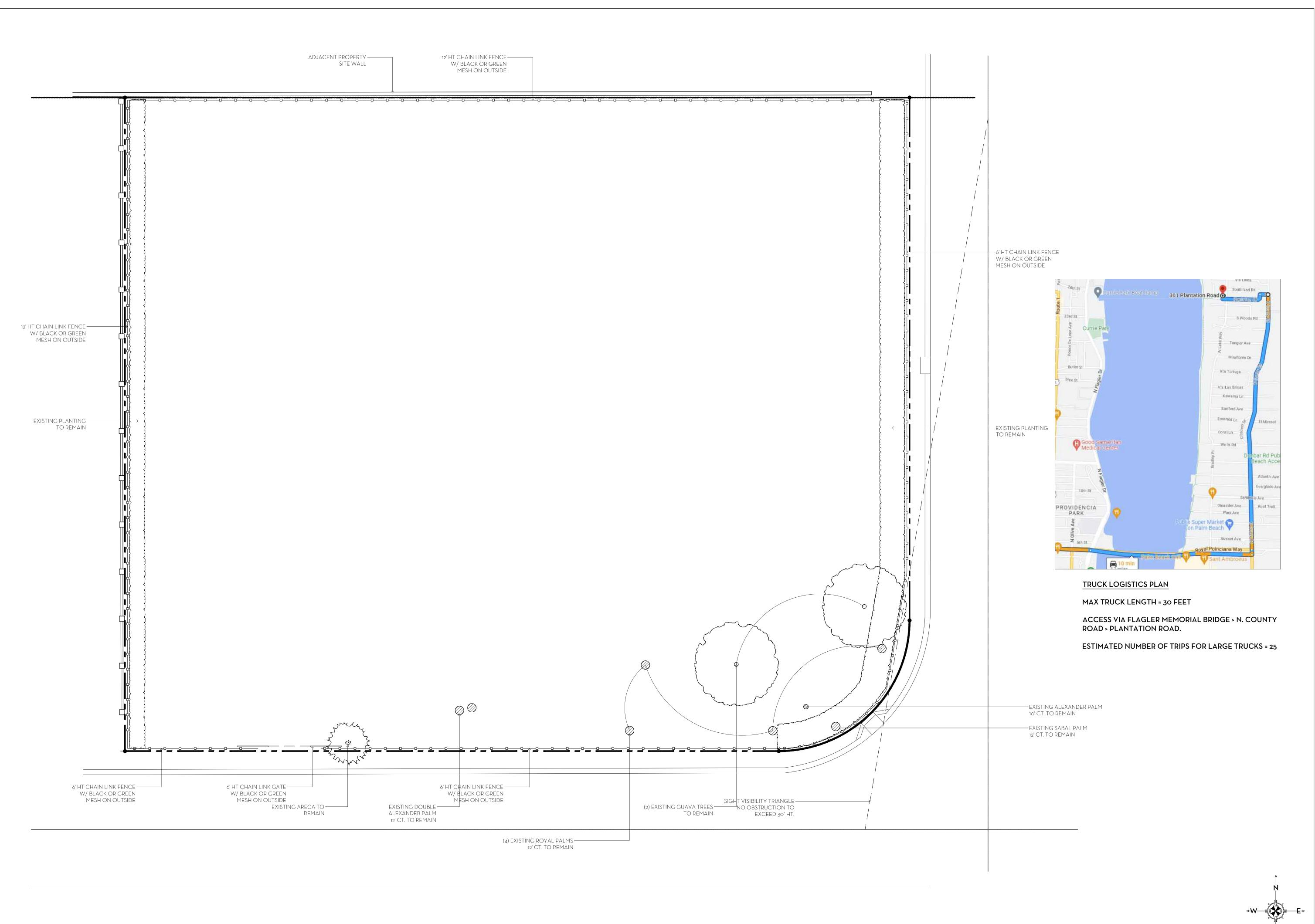
State of Florida Landscape Architect Registration No. 6666856

301 PL



NIEVERA WILLIAMS DESIGN

625 N. Flagler Drive Suite 502 West Palm Beach, FL 33401 P: 561-659-2820 F: 561-659-2113



State of Florida Landscape Architect Registration No. 6666856

SCALE: 1/8" =

7

ROAD

NTATION R
PALM BEACH, FLORIDA

301 PLAN

7 MARCH 2023 - FINAL SUI 9 MARCH 2023 - FIRST SUI

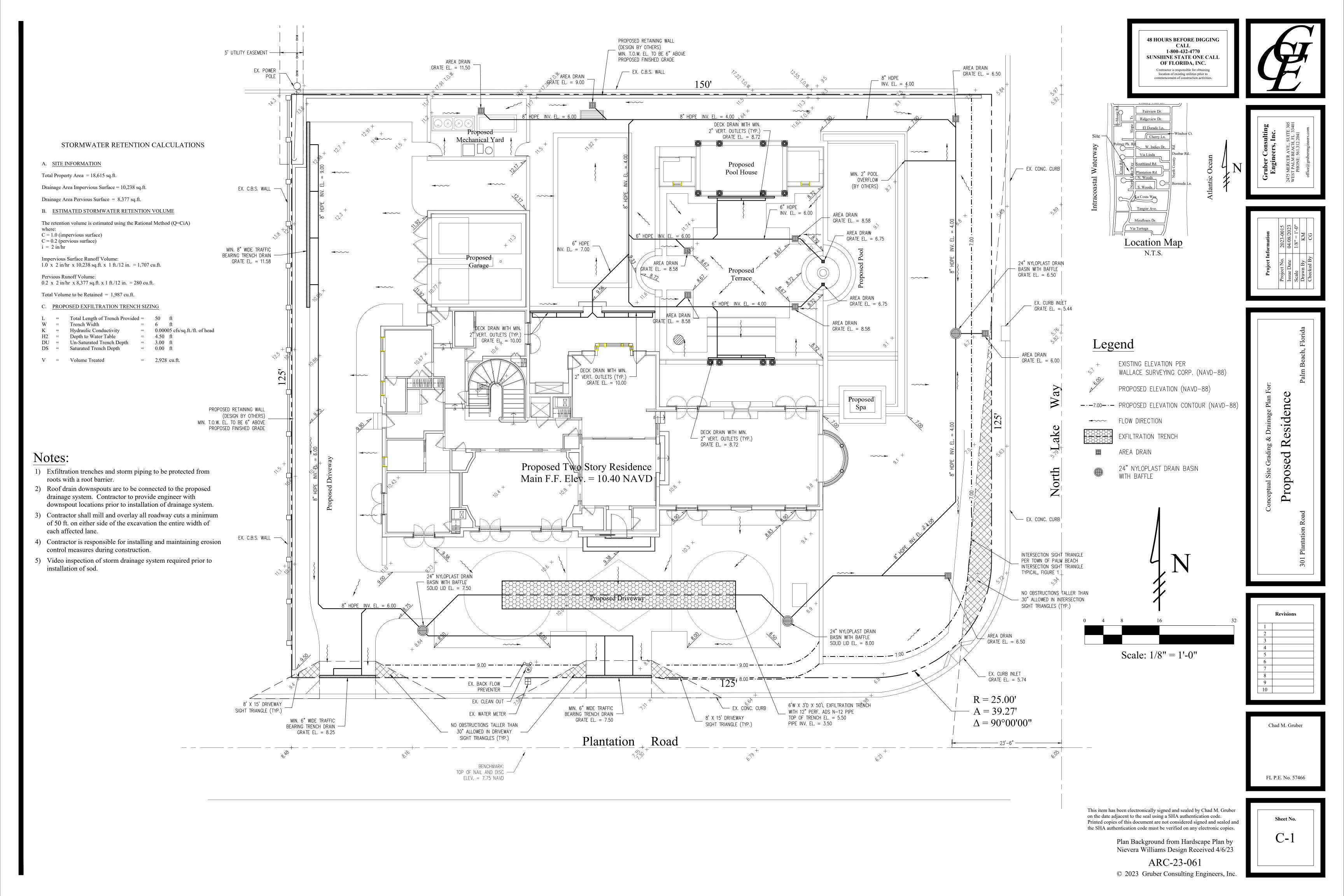
N W

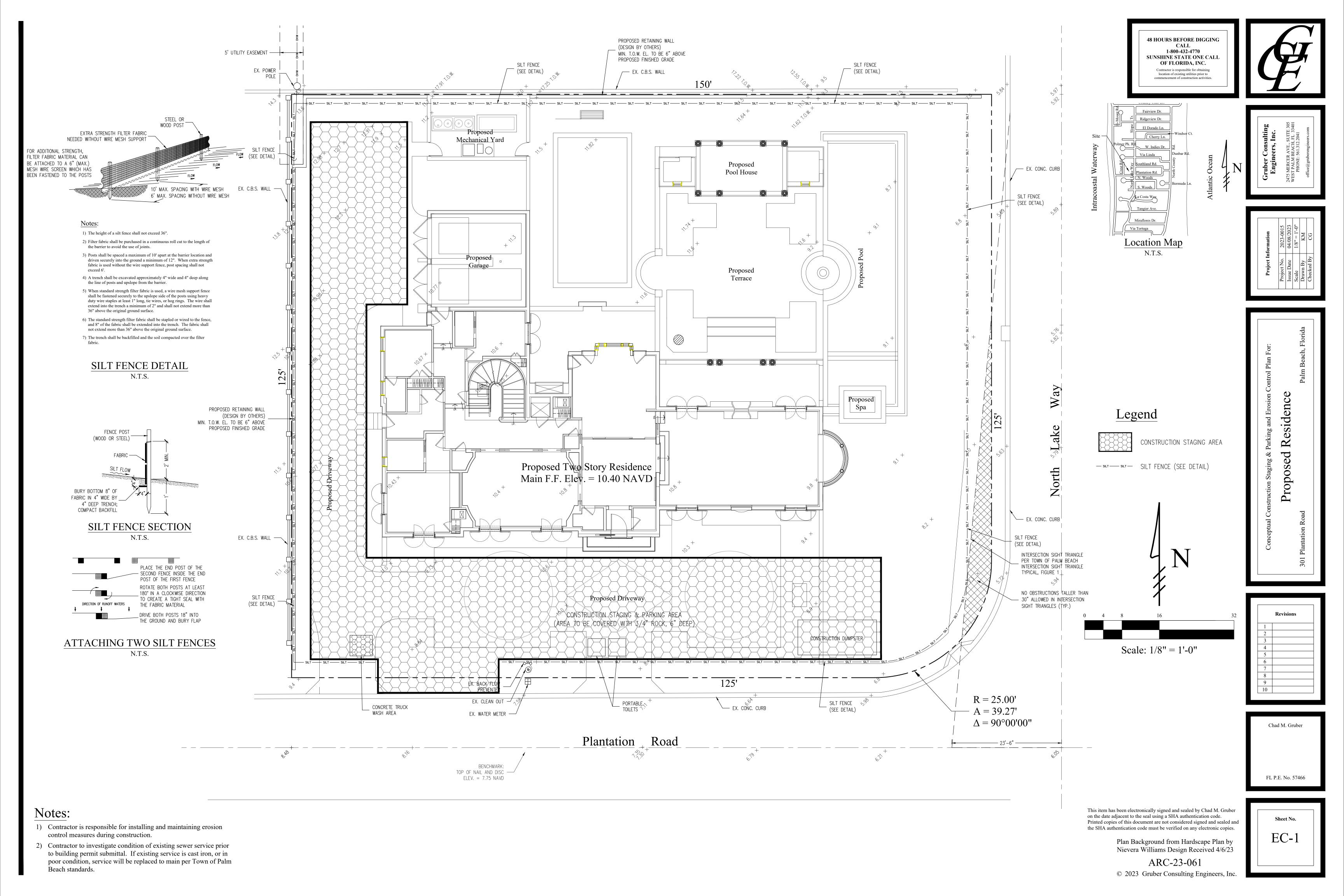
NIEVERA WILLIAMS DESIGN

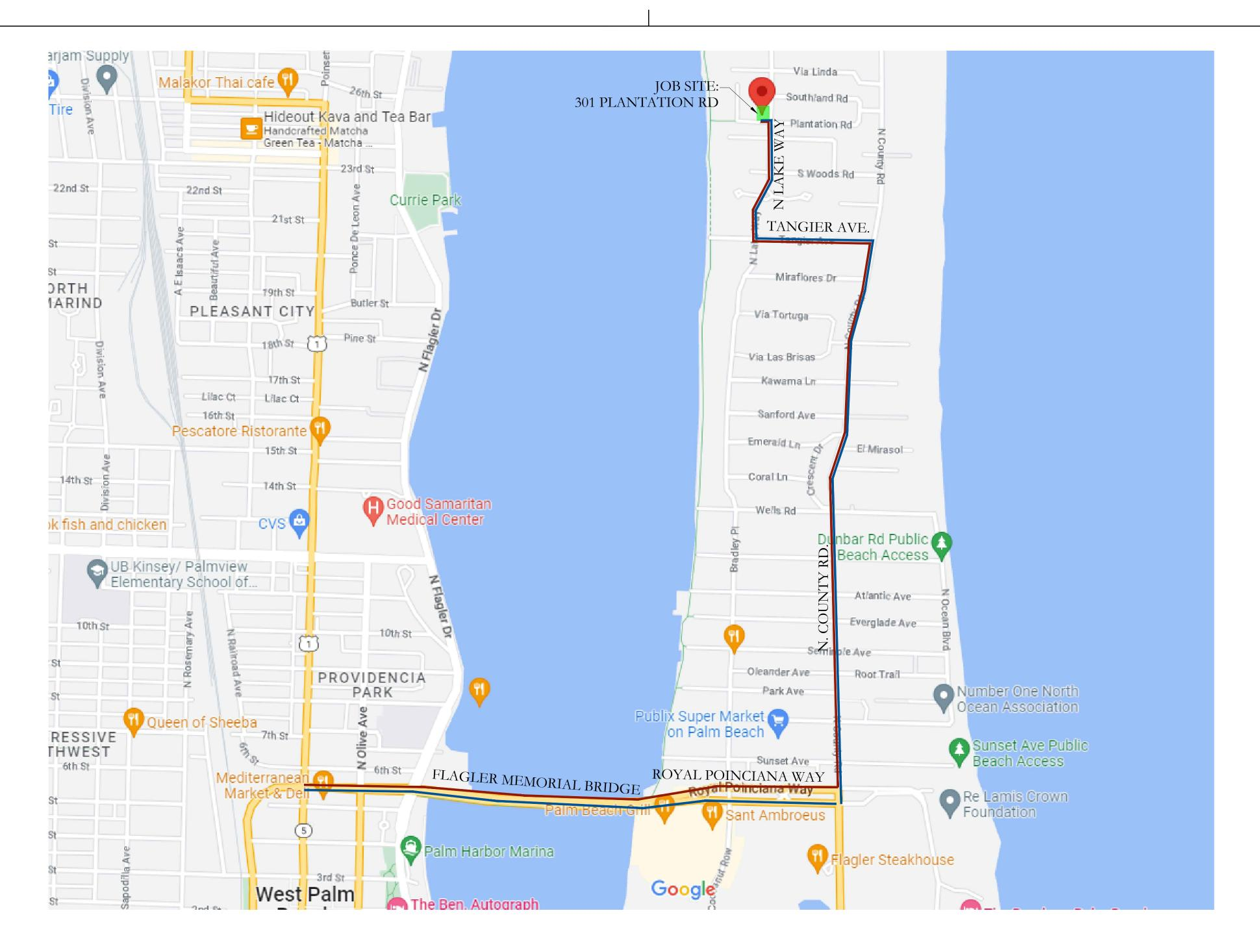
625 N. Flagler Drive Suite 502 West Palm Beach, FL 33401 P: 561-659-2820 F: 561-659-2113

NIEVERAWILLIAMS.COM













*NOTE: SEE SEPARATE CSP SHEET IN LANDSCAPE DRAWINGS FOR ADDITIONAL INFORMATION

CONSTRUCTION SCREENING NOTES:

HEIGHTS OF PERIMETER 90% OPAQUE SCREENING NEEDS TO BE SUFFICIENT TO SHIELD ADJACENT RESIDENTS FROM CONSTRUCTION, INCLUDING ONES ACROSS THE STREET.

(SUGGESTIVE TO ONE'S LINE OF SIGHT AND CANNOT OBSTRUCT SAFE SIGHT TRIANGLE ACCESS.

PROPOSED INGRESS TRUCK ROUTE

PROPOSED EGRESS TRUCK ROUTE

MAXIMUM VEHICLE SIZE ABLE TO BE ACCOMMODATED ON SITE:

FULL SEMI-TRUCK W/53-FOOT TRAILER (I.E. FULL RANGE OF TRUCK SIZES)

ALL DURATIONS ARE APPROXIMATE BASED ON PROJECTS OF SIMILAR SCALE AND SCOPE

REVISED SCHEDULE TO BE PROVIDED IN FINAL SUBMISSION

ESTIMATE OF NUMBER OF TRUCKS VISITING JOBSITE OVER LIFE OF PROJECT:

5 WORKING DAYS/WEEK (AVG.) 50 WORK WEEKS/YEAR (AVG.)

1.5 YEAR (18-MO.) SCHEDULE (PROPOSED)

375 TOTAL WORK DAYS (PROPOSED)

7 TRUCKS/DAY (AVG.)
x 2 TRIPS/DAY (INGRESS & EGRESS)
= 14 TRUCK TRIPS/DAY (AVG.)

375 TOTAL WORK DAYS (PROP.) x 14 TRUCK TRIPS/DAY (AVG.)

= 5,250 TOTAL TRUCK TRIPS OVER LIFE OF PROJECT (EST.)

ROUGH SCHEDULE OF CONSTRUCTION W/MAJOR CONSTRUCTION BENCHMARKS:

TASK:	DURATION (IN MONTHS):
SITE PREPARATION:	1
FOUNDATION:	1
BLOCK DELIVERIES & CONCRETE POURS:	2
ROOF TRUSS DELIVERIES & TRUSS SETTING:	1
WINDOW/DOOR DELIVERIES & INSTALLATION:	0.5
DRY-IN:	0.5
INTERIOR FRAMING:	1
ROUGH-IN:	2
DRY WALL:	2
FINISHES:	4
LANDSCAPE/HARDSCAPE INSTALLATION:	2
FINAL INSPECTIONS:	1
TOTAL PROPOSED CONSTRUCTION TIME (FOLLOWING ISSUANCE OF BUILDING PERMIT):	18 mos.

DRC FINAL SUBMITTAL 04/11/2023

DRC FIRST SUBMITTAL 03/09/2023

DRC PRE-APPLICATION 02/20/2023

ZONING CASE NUMBER:

ZON-23-062

FILE NUMBER:

ARC-23-061

301 PLANTATION ROAD

PALM BEACH, FLORIDA 33480

SHEET TITLE

MC, MM

TRUCK LOGISTICS PLAN & CONSTRUCTION SCHEUDLE SCREENING NOTES

DATE
FEBRUARY 01, 2023

SCALE
AS NOTED

BY



FAIRFAX & SAMMONS

NEW YORK ~ PALM BEACH

FAIRFAX, SAMMONS & PARTNERS, LLC.

214 BRAZILIAN AVENUE, PALM BEACH 33480

TELEPHONE (561) 805-8591